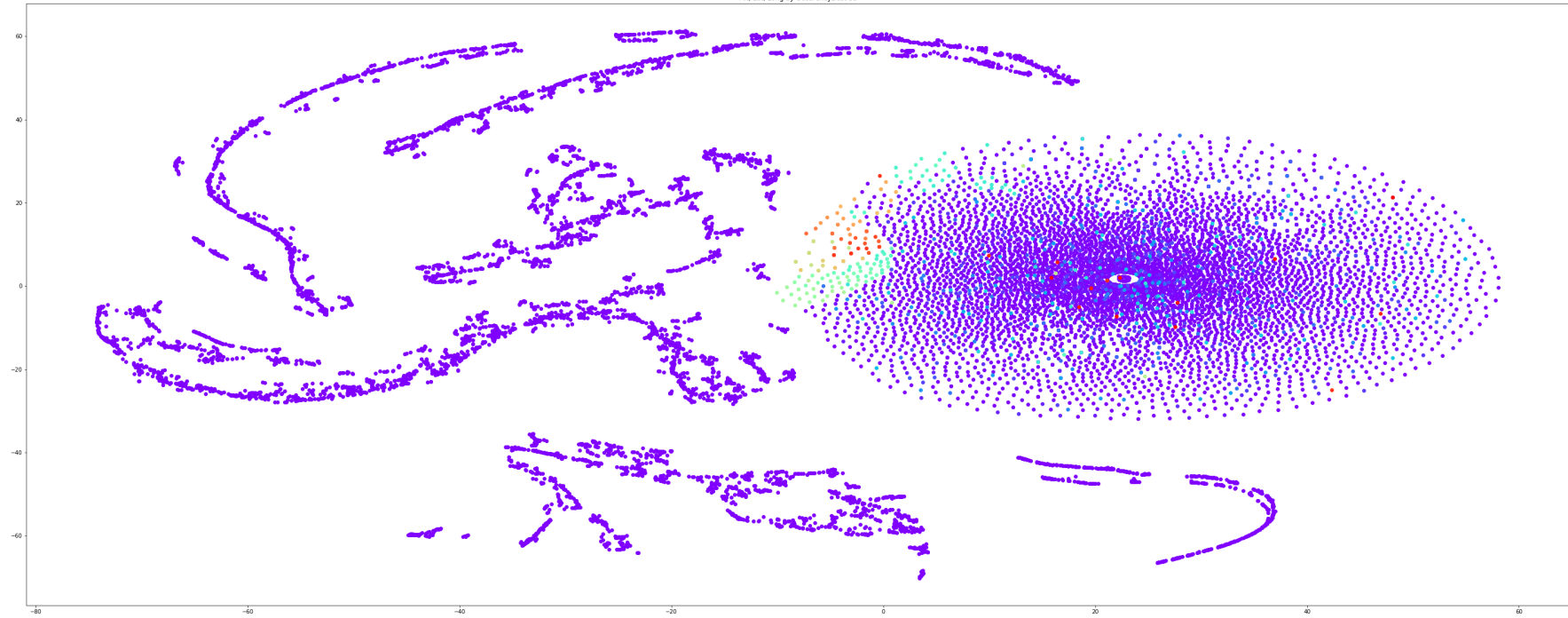
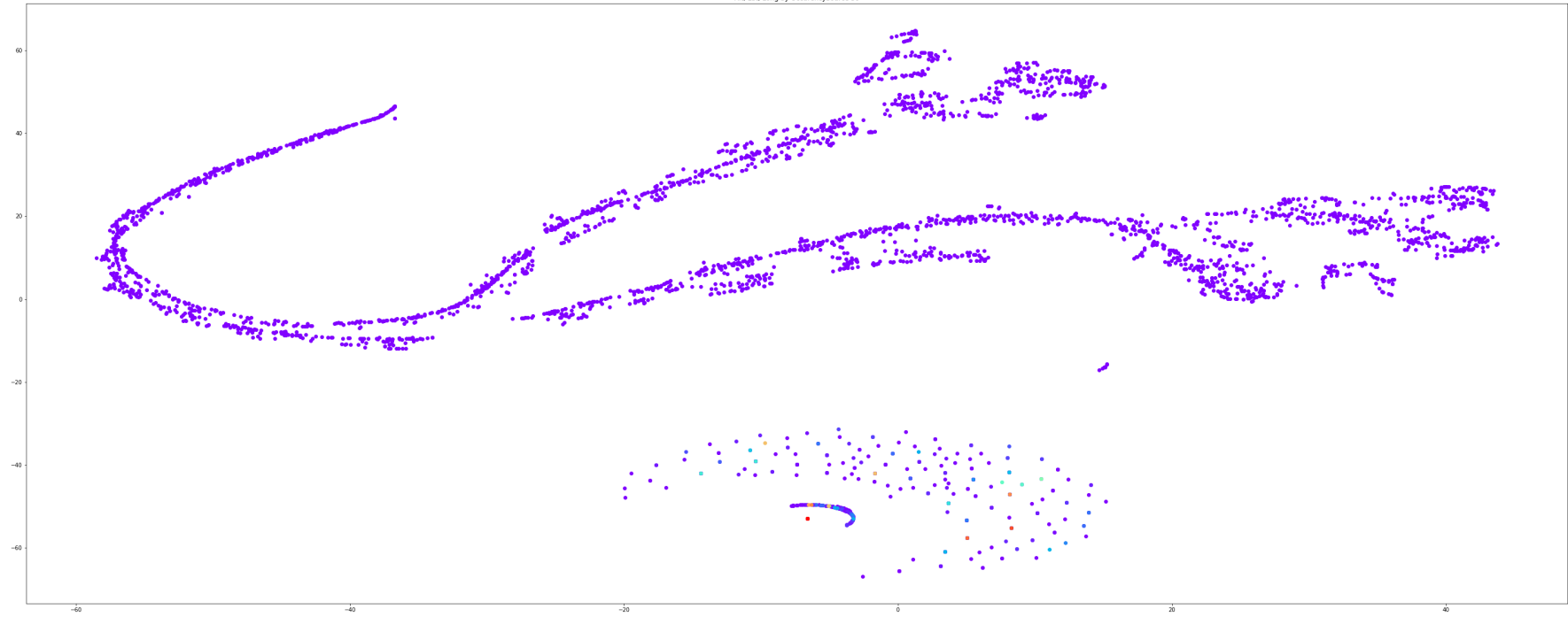


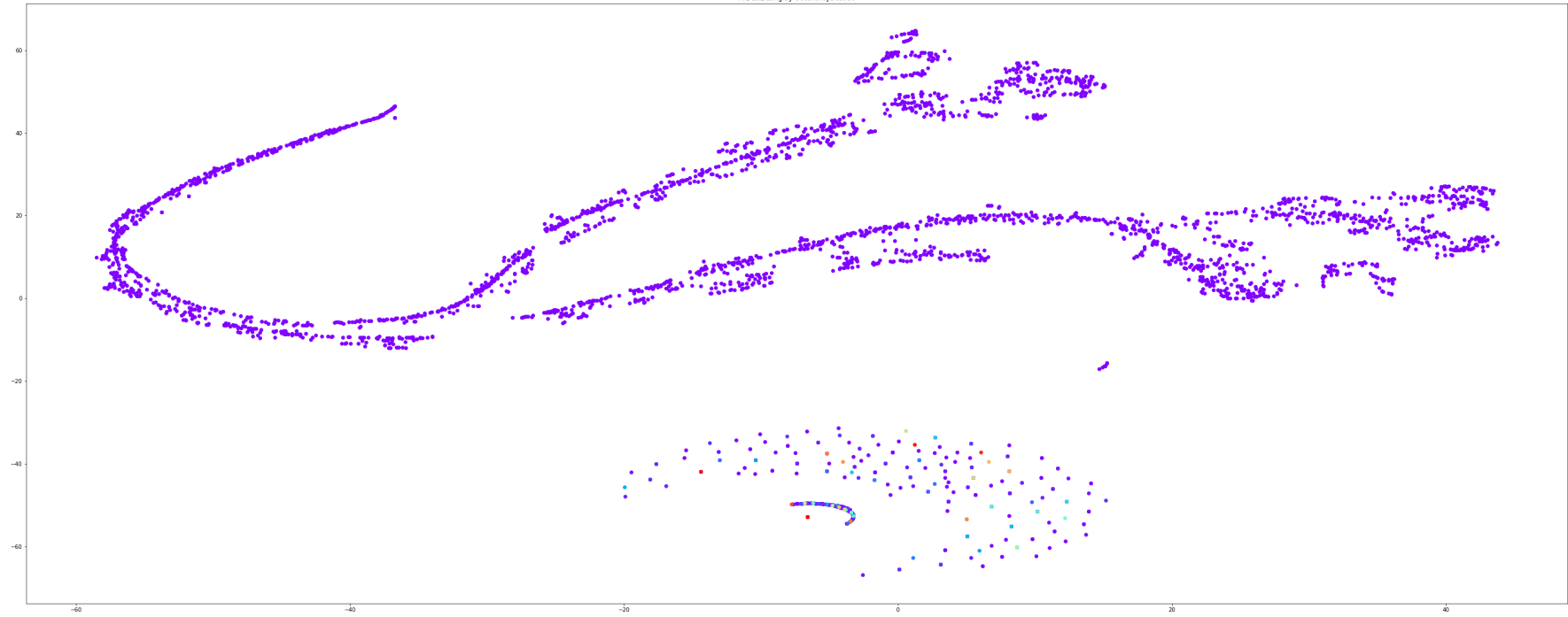
Alt, Lat, Long by OccurencyDest 35



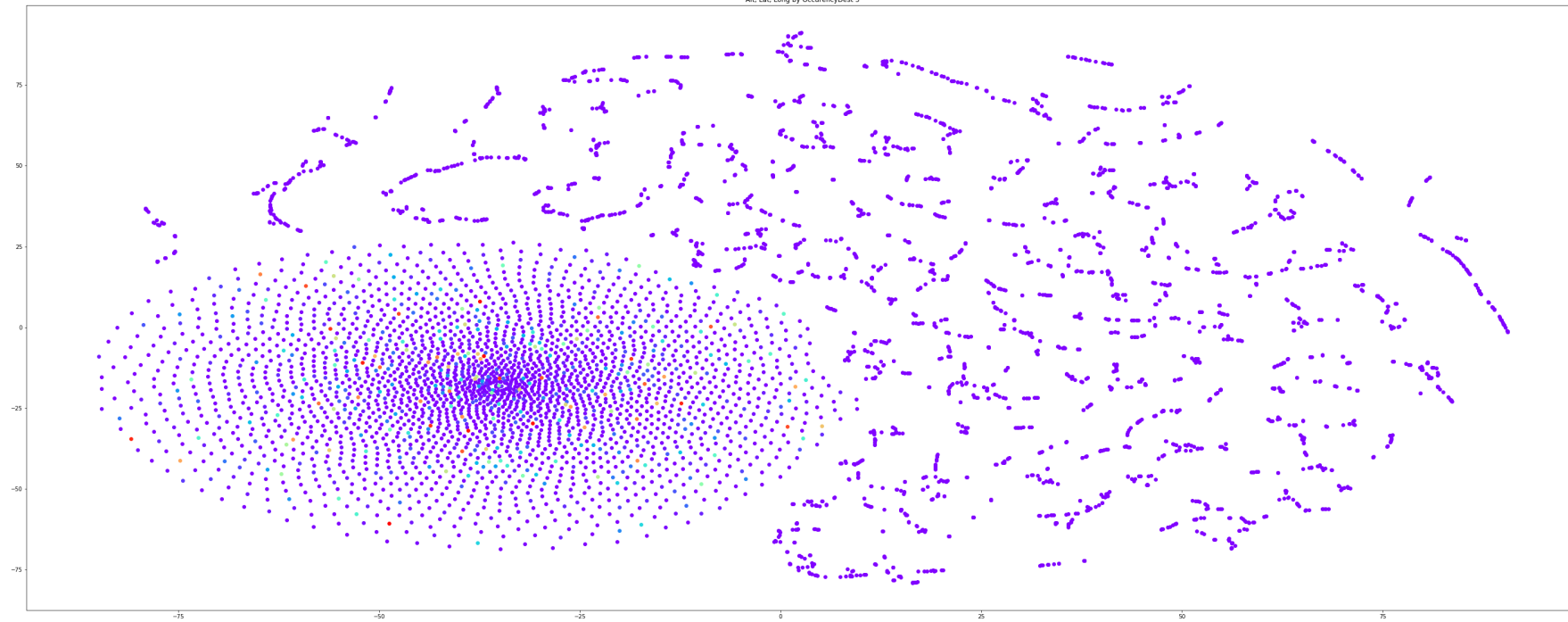
Alt, Lat, Long by OccurencySource 50



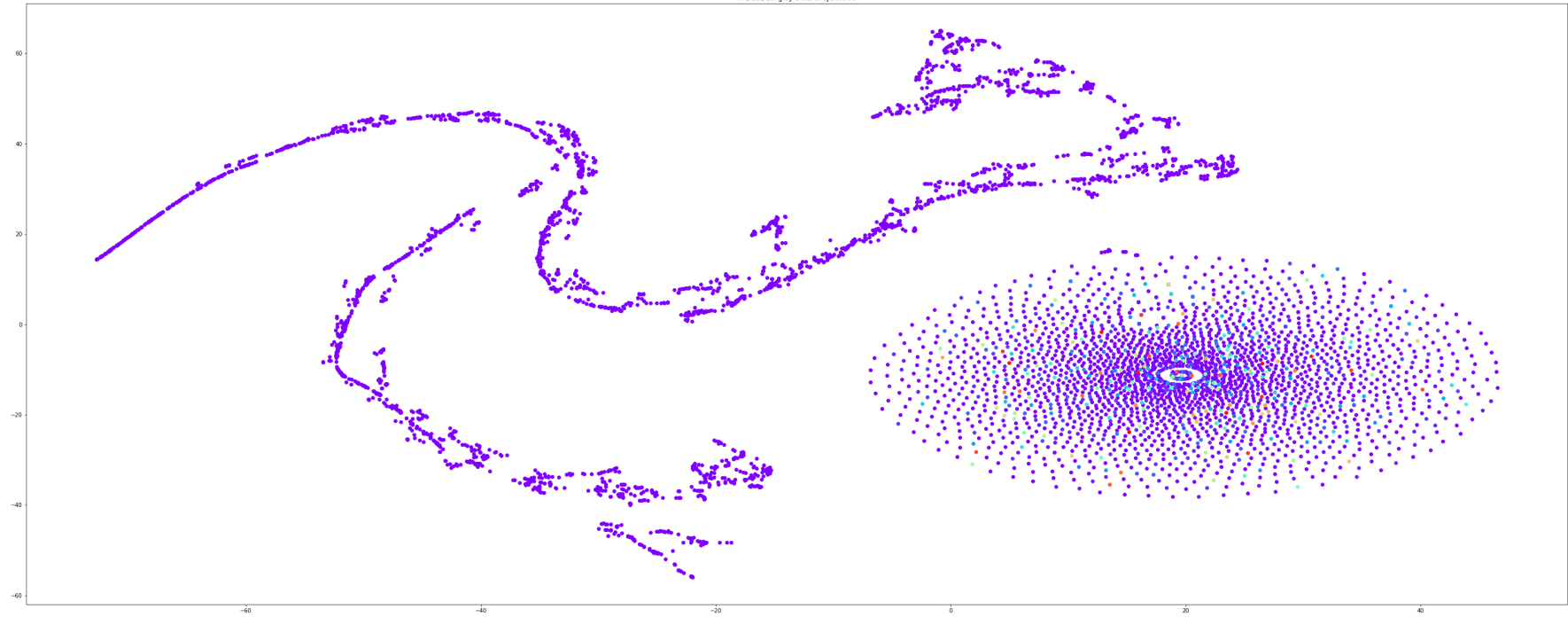
Alt, Lat, Long by OccurencyDest 50



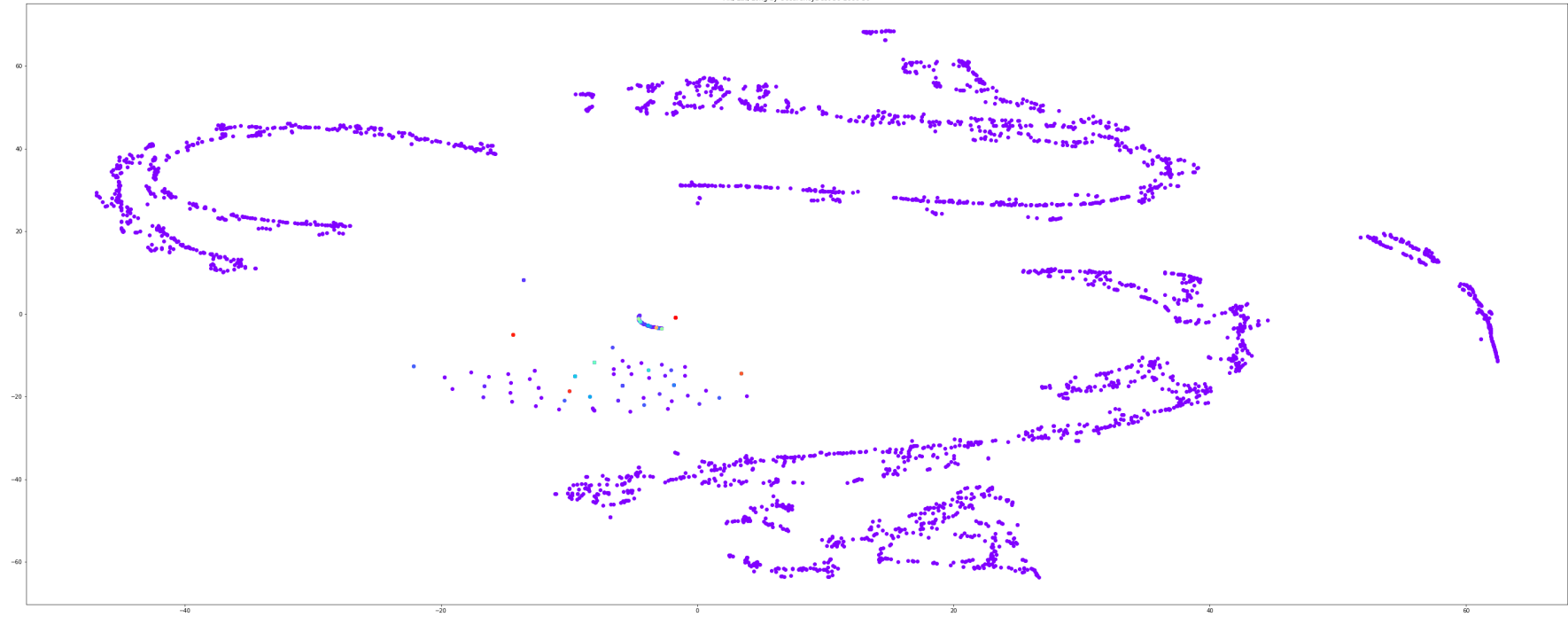
Alt, Lat, Long by OccurencyDest 5



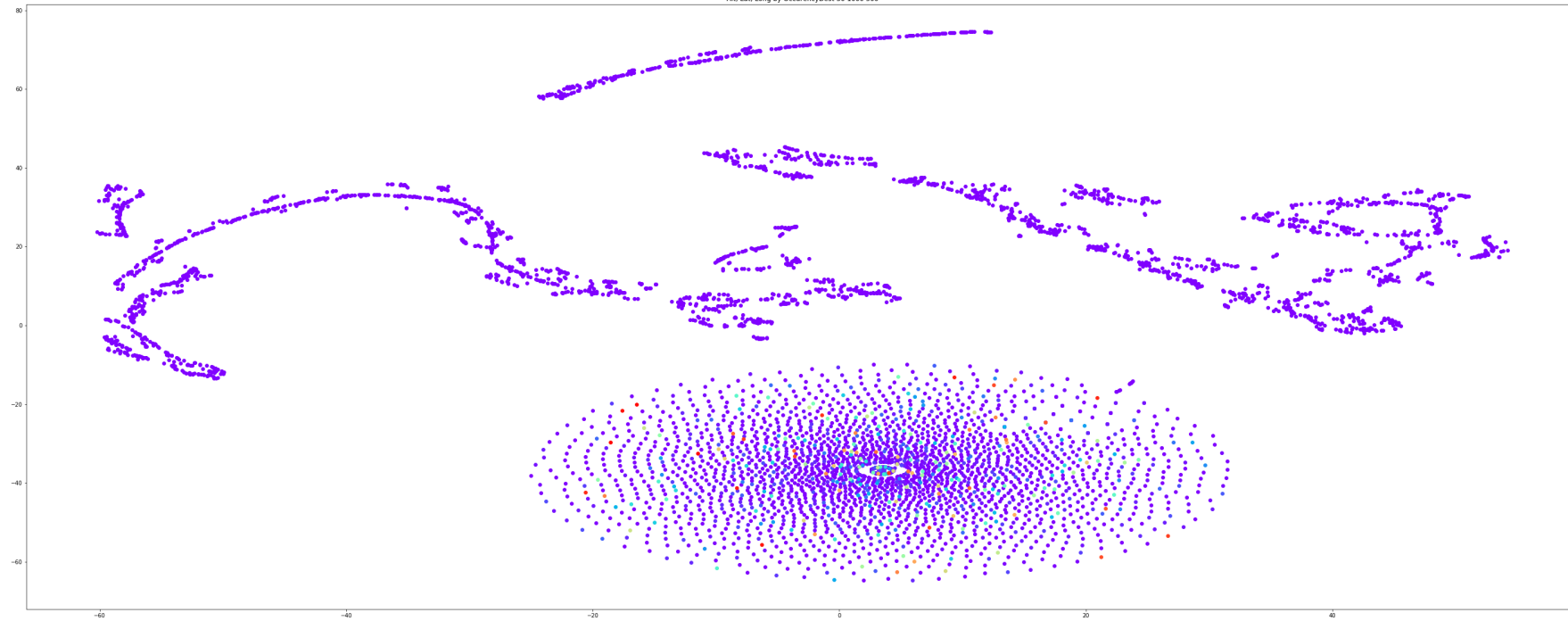
Alt, Lat, Long by OccurencyDest 30

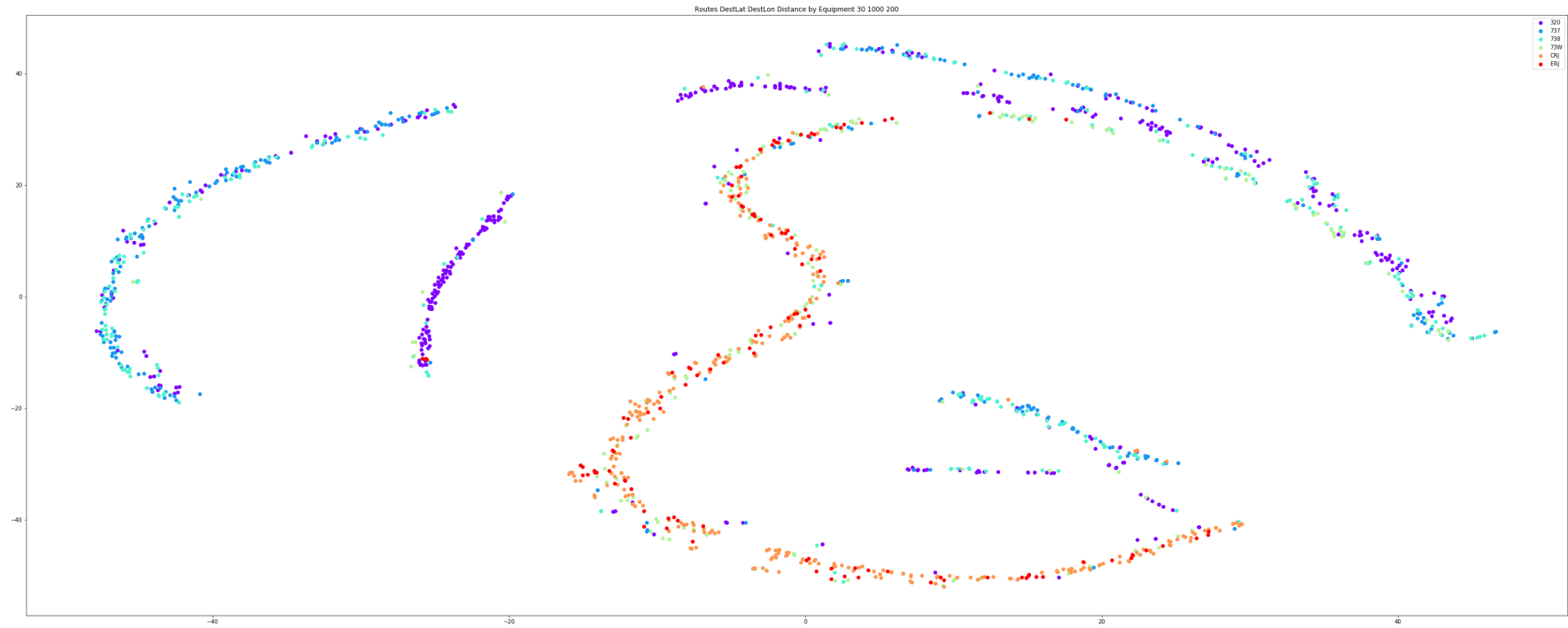


Alt, Lat, Long by OccurencyBest 30 1000 50

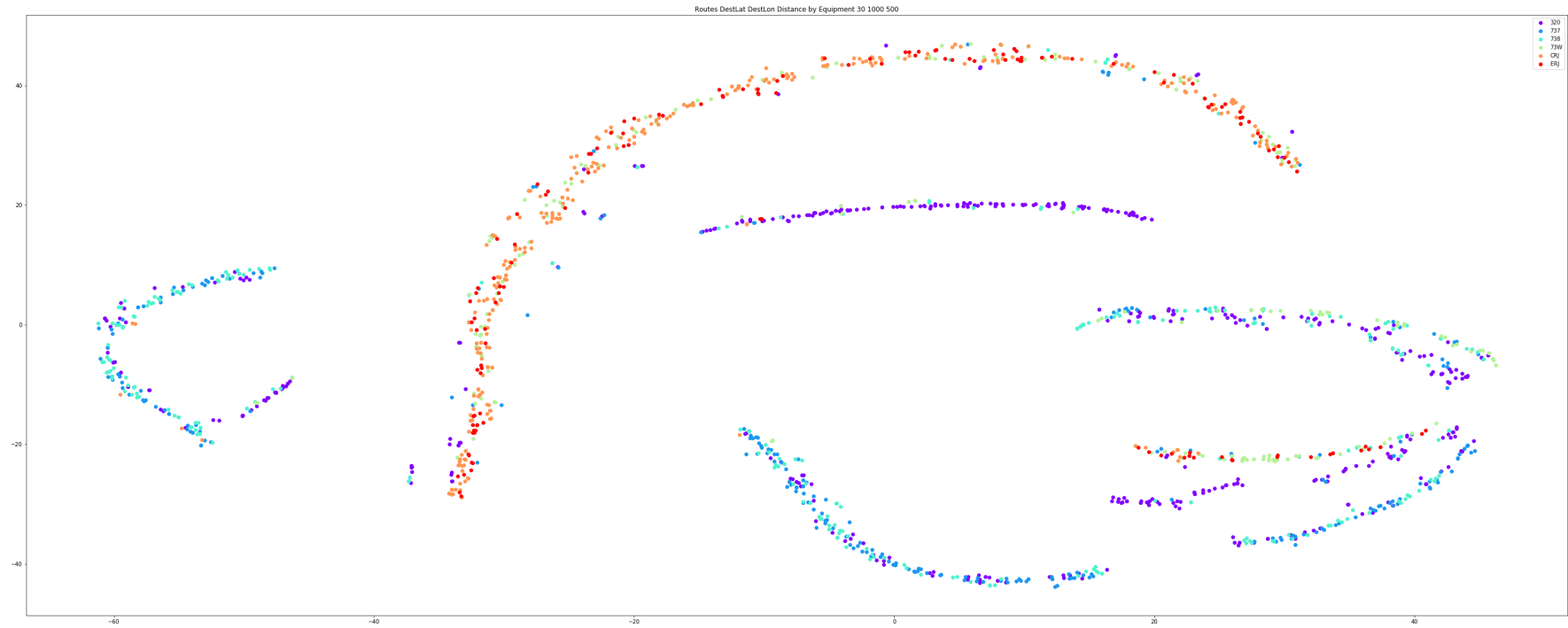


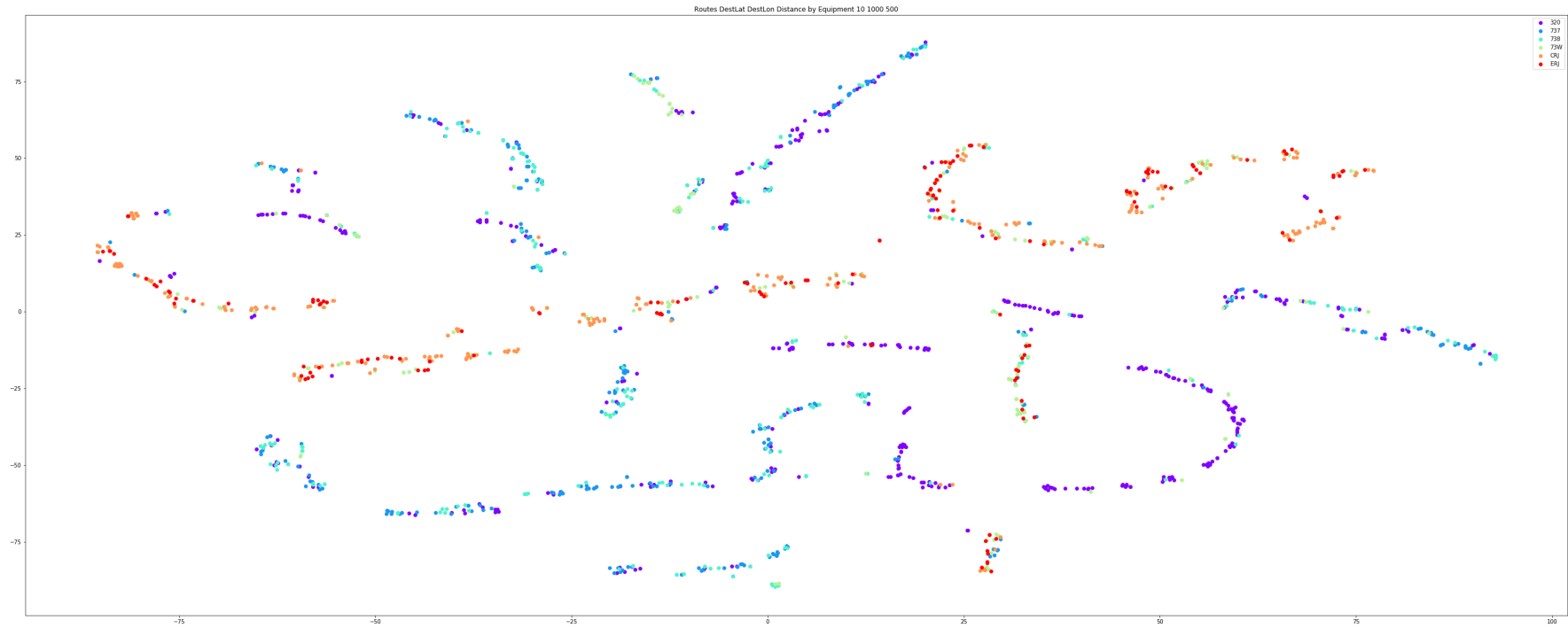
Alt. Lat. Long by OccurencyDest 30 1000 500

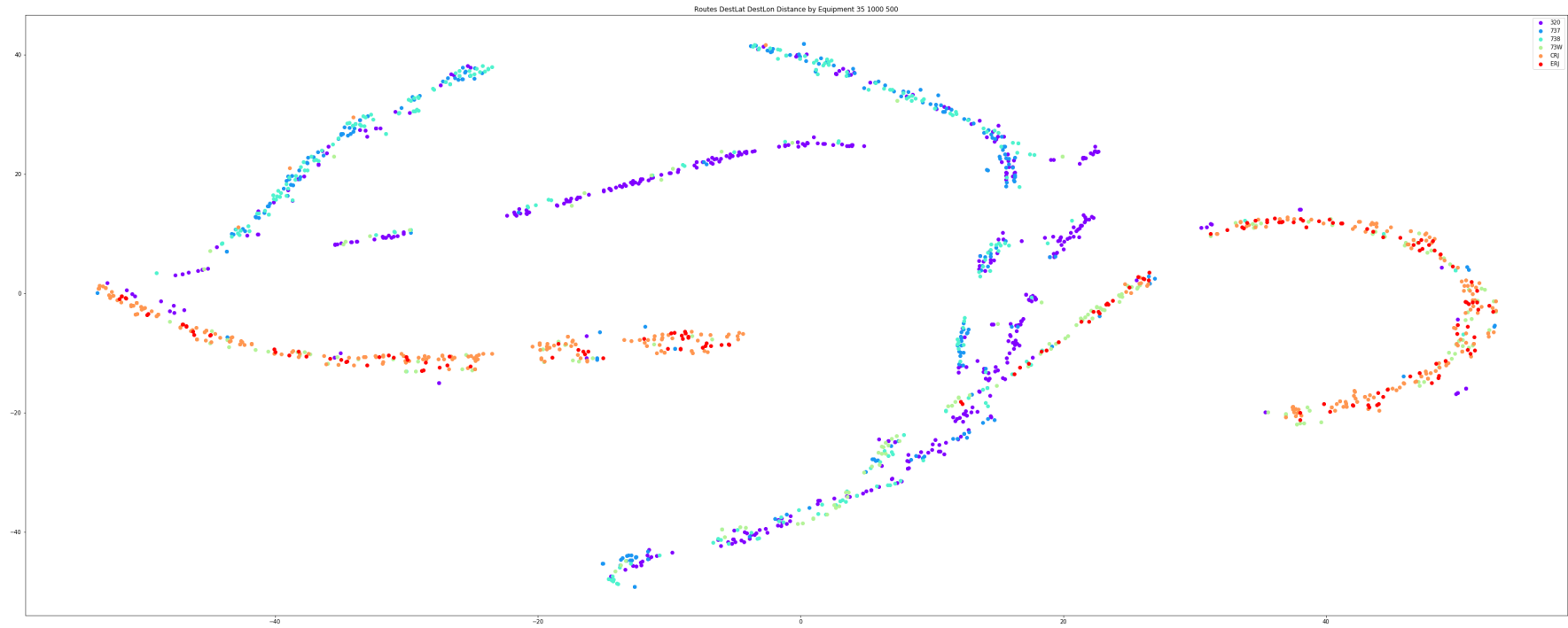


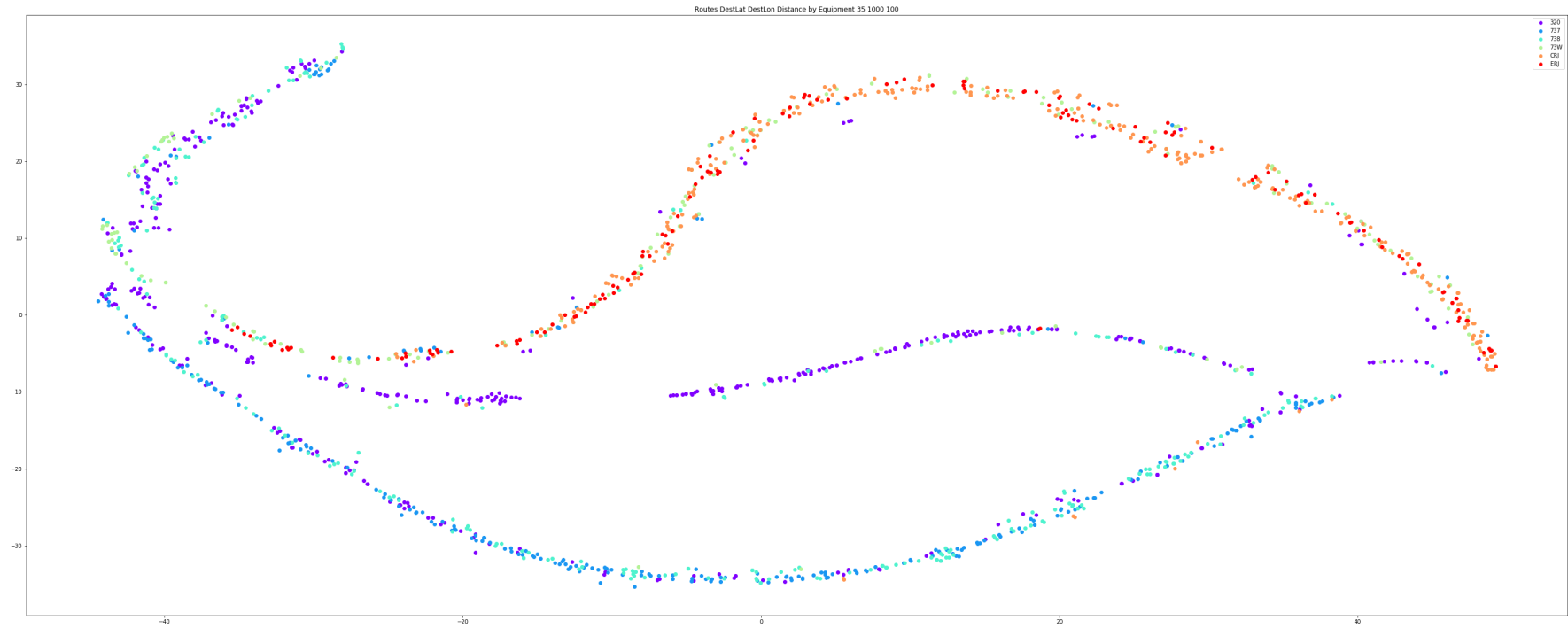


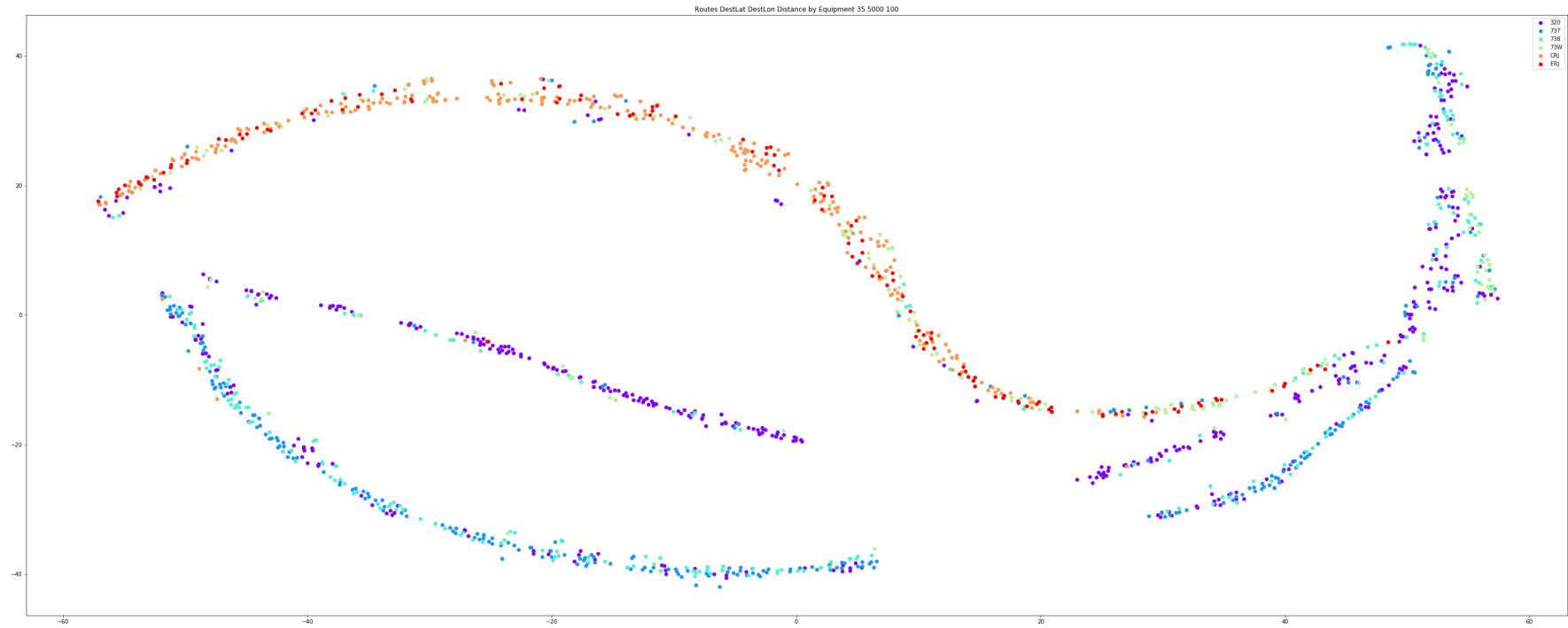




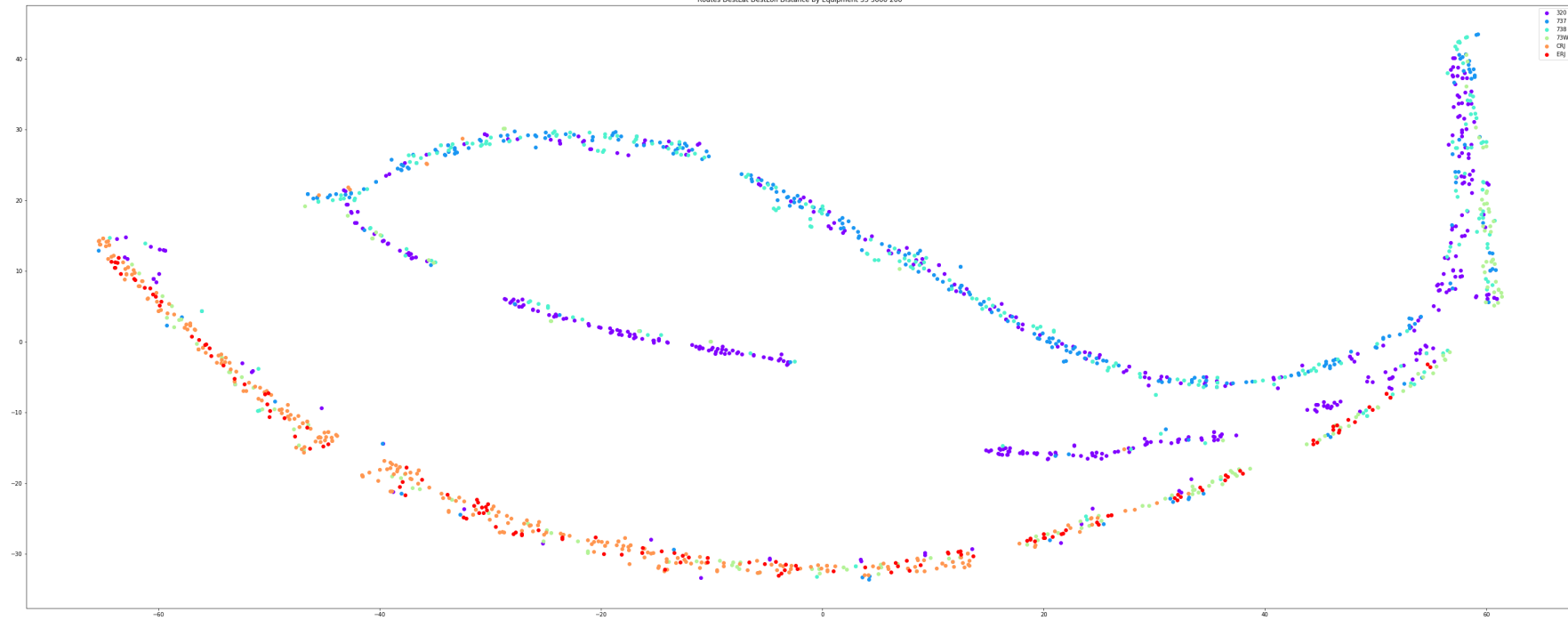




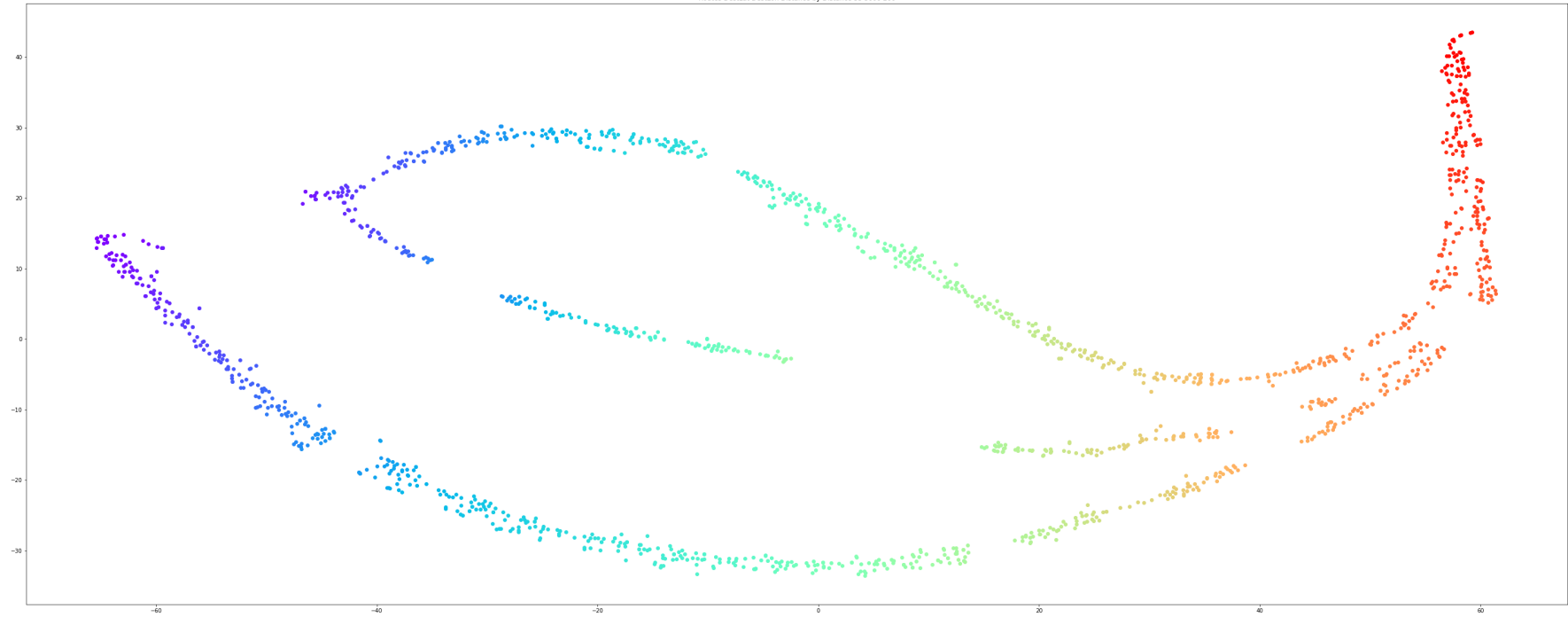


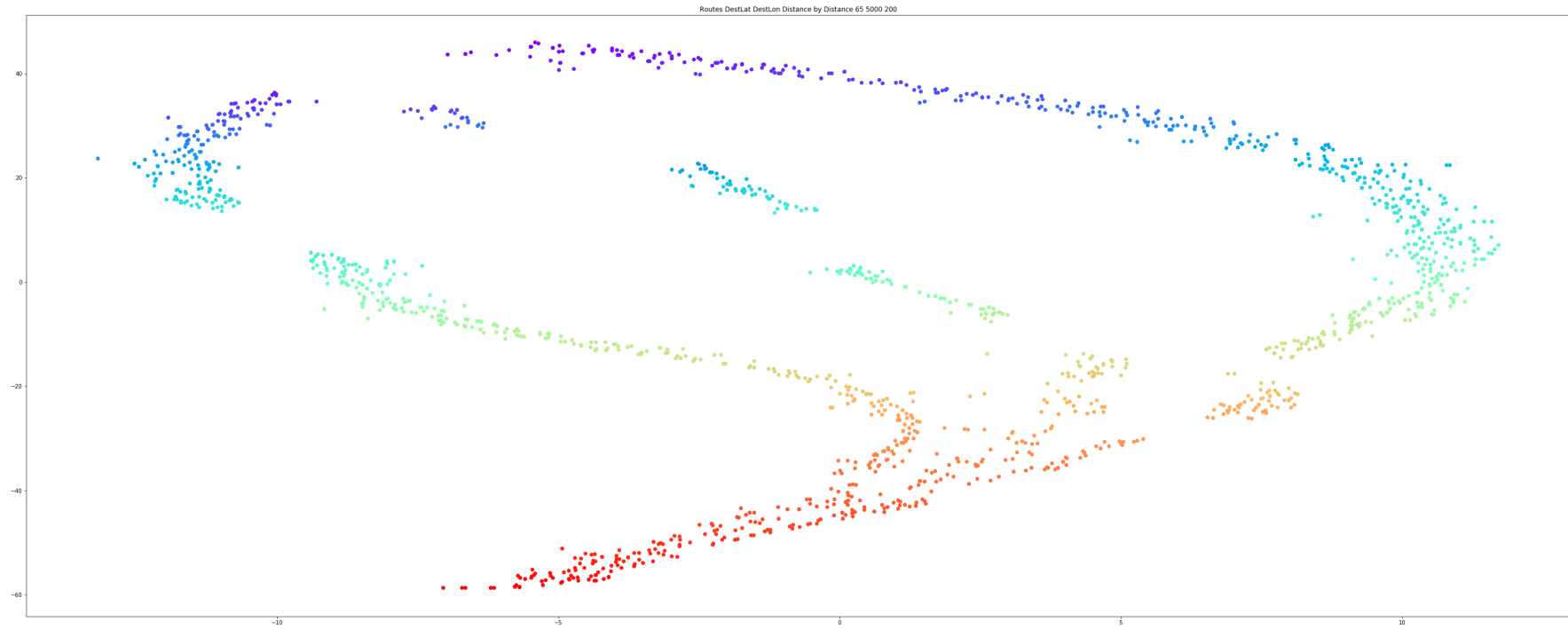


Routes DestLat DestLon Distance by Equipment 35 5000 200



Routes DestLat DestLon Distance by Distance 35 5000 200









Isomap -> Routes DestLat DestLon Distance by Equipment 12

