



Discover Mapúa MCL

Augmented Reality Navigation Tool

PROBLEM

As a freshman,
how do I get to
know the campus of
Mapúa MCL
so that I know
where to go if ever I
need anything?

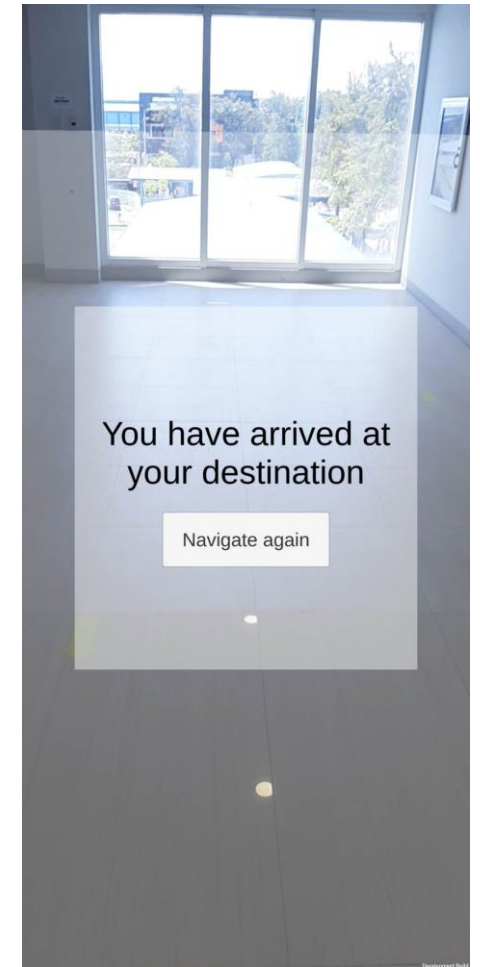

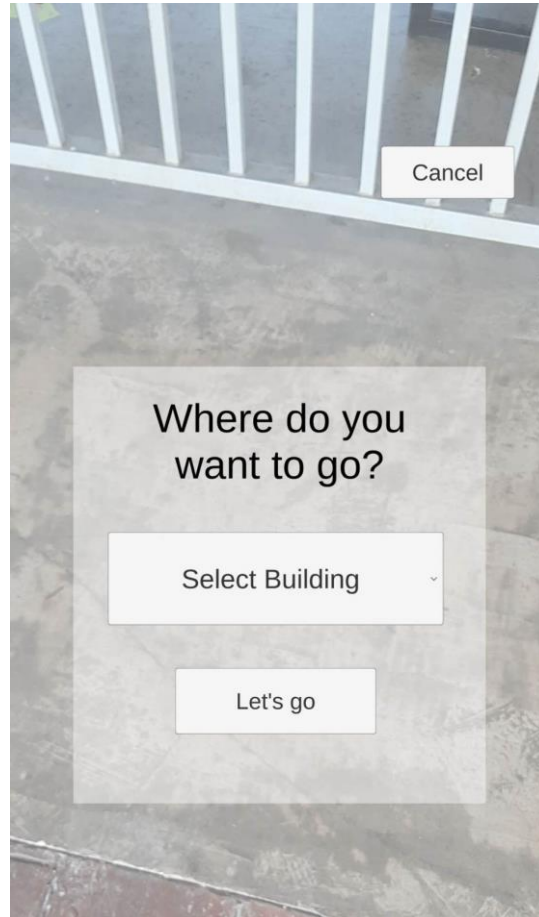

As someone who is
interested in
enrolling,
how do I get to
know the campus of
Mapúa MCL
so that I can better
decide if the campus
suits my needs?

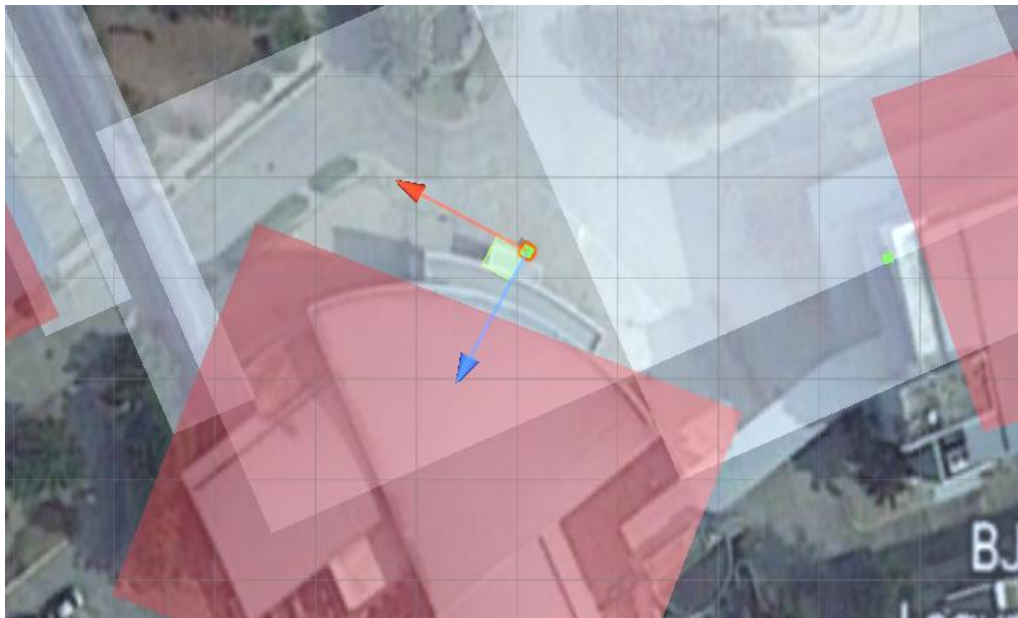
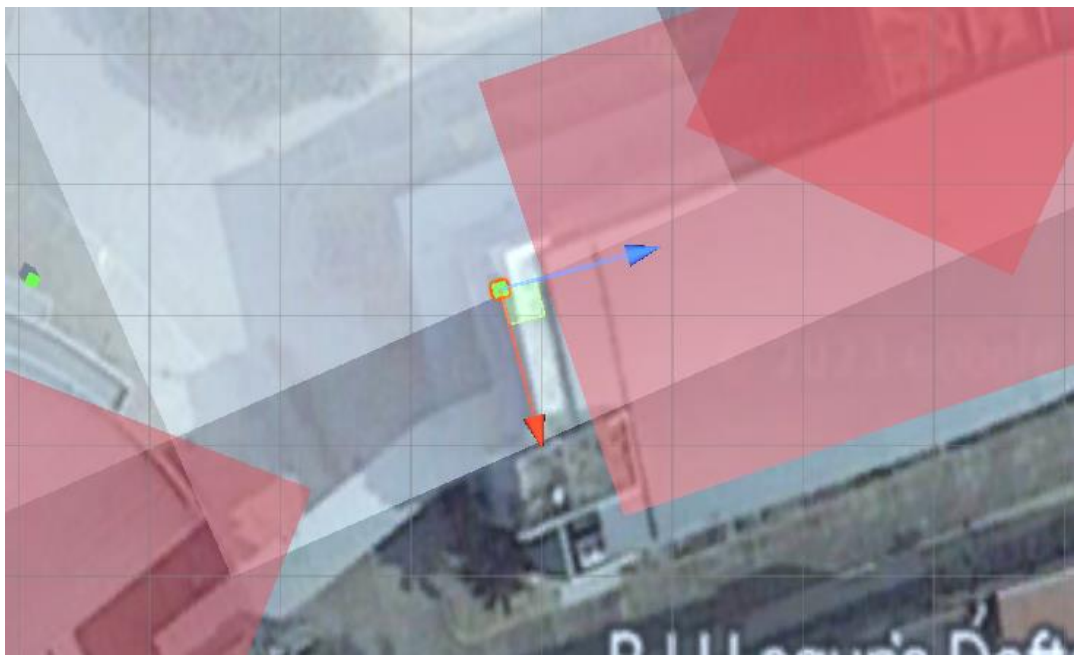
As a visitor of Mapúa
MCL,
how do I navigate to
the room where I am
needed
so that I do not get
lost in the campus?

SOLUTION

AR Based campus navigation system







AUDIENCE

- Freshmen
 - Plurality of the student population
- Parents and students interested in enrolling
- Visitors from other schools when there are events
 - E.g., Mapúa MCL ACM CodeX

REVENUE STREAMS

- Schools pay for a yearly subscription
- Tier System
 - Tier 1 – Line + Compass navigation + Virtual Buildings
 - Tier 2 – Line + Compass navigation
 - Tier 3 – Compass Navigation

FUTURE

- Expand to other schools
- Include how to get to school
- Event specific environment
- Integrate to all-in-one freshmen companion app

#ConnectTogether

- Connect students to the campus
 - CGC
 - CLIR
 - Gym
 - Etc.
- Connect students to other students
- Connect students to Mapua MCL culture

FEASIBILITY

- **Prototype:**

- Developed within 48 hours
- Includes basic points of interests
- Working UI/UX

- **Full Project:**

- Longest possible development is within a few months
- No inherent expenses outside server hosting
- Can be deployed for other campuses

TECHNOLOGIES USED

- Unity AR Core
- AR Foundation
- Android
- QR Code
- LIDAR Scanner (environments are going to be scanned instead of modeled)