


METHODOLOGY

The purpose of the Emergency Tracking Tool is to gather information on sudden and significant population movements and provide up-to-date information. This report presents information on movements which occurred Between **30 April** and **03 May 2022** in **Boyo, Bui** and **Menchum Divisions** in the **North-West Region**. Assessments were conducted through Key informant interviews both onsite and remotely (phone calls).










AFFECTED POPULATION:

 **516** Internally Displaced Persons, **102** households (estimates)




 **30** Returnees, **10** households (estimates)

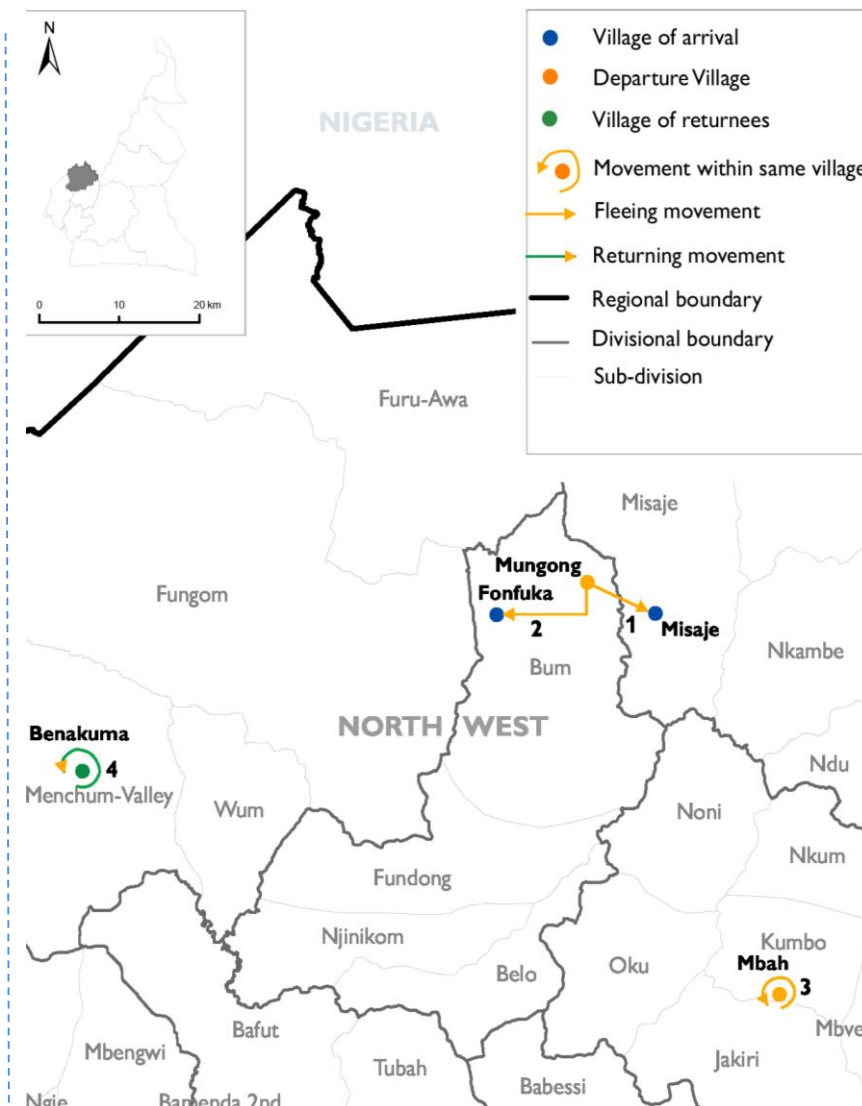
EVENT SUMMARY

Between **01 May** and **03 May 2022**, an estimated **516 individuals (102 households)** were forced to flee their villages in **Bum sub-division (Boyo division)**, and **Kumbo sub-division (Bui division)** of the **North-West Region**, because of ongoing violence. The majority fled on foot and have found shelter in sub-standard buildings and makeshift shelters. Most of them intend to return to their original locations due to poor living conditions in their current locations.

#	DATE	POPULATION CATEGORY	AFFECTED POPULATION	LOCATION OF ORIGIN	DIVISION	LOCATION OF DISPLACEMENT	DIVISION	PRIORITY NEEDS				
1	01/05/2022	IDPs	26 88	Households, Individuals	Mungong	Boyo	Misaje	Donga-Mantung	 Food	 Shelter	 NFI	NFI
2	01/05/2022	IDPs	22 158	Households, Individuals	Mungong	Boyo	Fonfuka	Boyo	 Food	 Shelter	 NFI	NFI
3	03/05/2022	IDPs	54 270	Households, Individuals	Mbah	Bui	Bushes surrounding Mbah	Bui	 NFI	NFI	 Food	 Protection

On **30 April 2022**, an estimated **30 individuals (10 households)** returned to their initial locations of residence (location of return) in **Menchum Valley sub-division (Menchum division)** of the **North-West Region** due to poor living conditions in the host community. The majority returned on foot and have found shelter in Sub-standard buildings which they are currently refurbishing to allow them stay.

#	DATE	POPULATION CATEGORY	AFFECTED POPULATION	LOCATION OF ORIGIN	DIVISION	LOCATION OF RETURN	DIVISION	PRIORITY NEEDS		
4	30/04/2022	Returnees	10 Households, 30 Individuals	Benakuma (Market Square quarter)	Menchum	Benakuma (Ambo quarter)	Menchum	 Food	 Shelter	 WASH



This map is for illustrative purposes only. Representations and the use of boundaries and geographical names on this map may include errors and do not imply any judgment on the legal status of a territory, nor official recognition or acceptance of these boundaries by IOM.