

METHODOLOGY

The purpose of the Emergency Tracking Tool is to gather information on sudden and significant population movements and provide up-to-date information. This report presents information on movements which occurred Between **19 July** and **28 July 2022** in **Ngo-ketunjia, Boyo, Mezam** and **Donga-Mantung Divisions** of the **North-West Region**. Assessments were conducted through Key informant interviews both onsite and remotely (phone calls)










AFFECTED POPULATION:

 **805** Internally Displaced Persons, **155** households (estimates)


 **117** Returnees, **23** households (estimates)

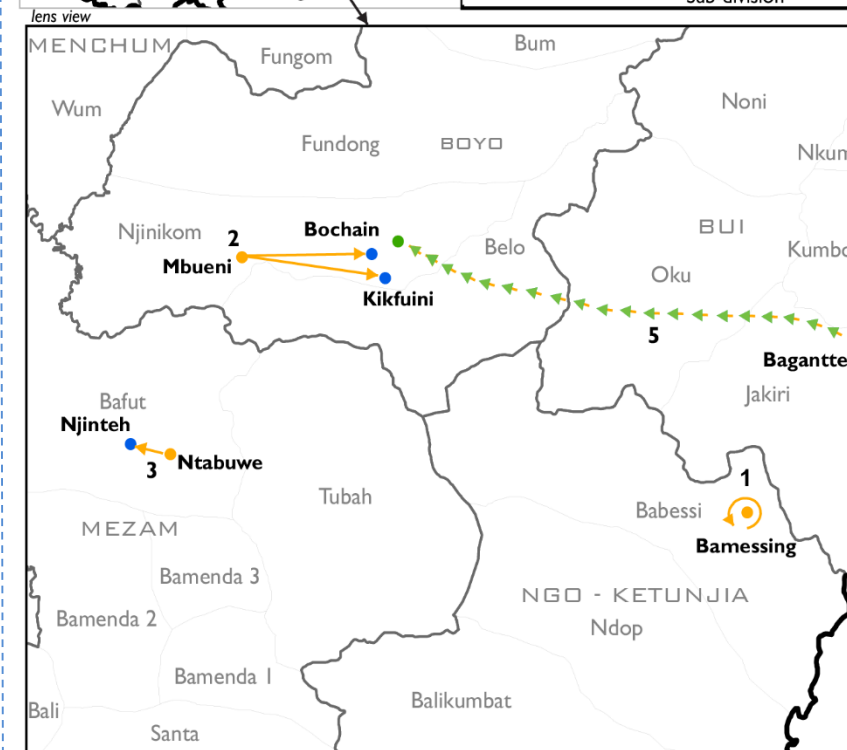
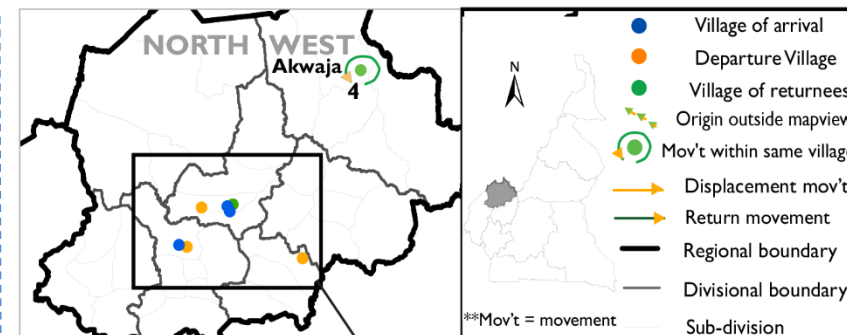
EVENT SUMMARY

Between **22 July** and **28 July 2022**, an estimated **805 individuals (155 households)** were forced to flee their villages in **Ndop sub-division (Ngo-ketunjia division)**, **Njinikom sub-division (Boyo division)** and **Bafut sub-division (Mezam division)** of the **North-West Region**, because of ongoing violence. The majority fled on foot and have found shelter in Non-damaged buildings. Most of them intend to stay in their current locations due to continuous security threats in their locations of origin.

#	DATE	POPULATION CATEGORY	AFFECTED POPULATION	LOCATION OF ORIGIN	DIVISION	LOCATION OF DISPLACEMENT	DIVISION	PRIORITY NEEDS		
1	22/07/2022	IDPs	30 Households, 180 Individuals	Bamessing	Ngo-ketunjia	Bamessing (different neighborhood)	Ngo-ketunjia	 Shelter	 Protection	 Food
2	26/07/2022	IDPs	95 Households, 475 Individuals	Mbueni	Boyo	Kikfuini and Bochain	Boyo	 Food	 Shelter	 NFI
3	28/07/2022	IDPs	30 Households, 150 Individuals	Ntabuwe	Mezam	Njinteh	Mezam	 Food	 Protection	 NFI

On **19 July 2022**, an estimated **117 individuals (23 households)** returned to their initial locations of residence (location of return) in **Ako sub-division (Donga-Mantung division)** and **Njinikom sub-division (Boyo division)** of the **North-West Region** due to poor living conditions in their host communities. The majority returned by Car and Bus and have found shelter in sub-standard buildings which they are currently refurbishing to allow them stay.

#	DATE	POPULATION CATEGORY	AFFECTED POPULATION	LOCATION OF ORIGIN	DIVISION	LOCATION OF RETURN	DIVISION	PRIORITY NEEDS		
4	19/07/2022	Returnees	06 Households, 32 Individuals	Akwaja (Bush)	Donga-Mantung	Akwaja	Donga-Mantung	 Food	 Protection	 NFI
5	19/07/2022	Returnees	17 Households, 85 Individuals	Bangantte, West Region	Njinikom	Boyo	Boyo	 Food	 Shelter	 NFI



This map is for illustrative purposes only. Representations and the use of boundaries and geographical names on this map may include errors and do not imply any judgment on the legal status of a territory, nor official recognition or acceptance of these boundaries by IOM.