

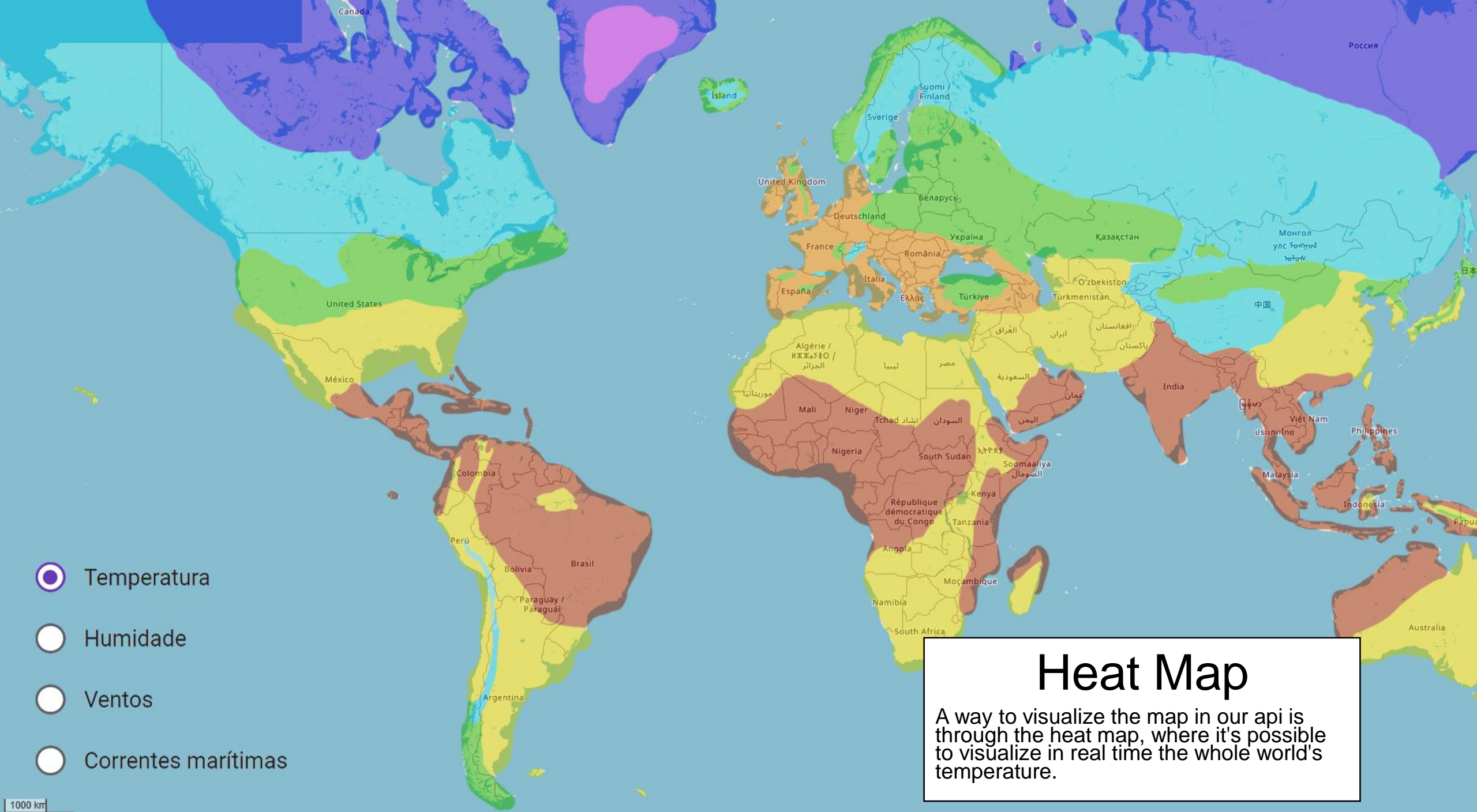
OPEN SOURCE WORLD

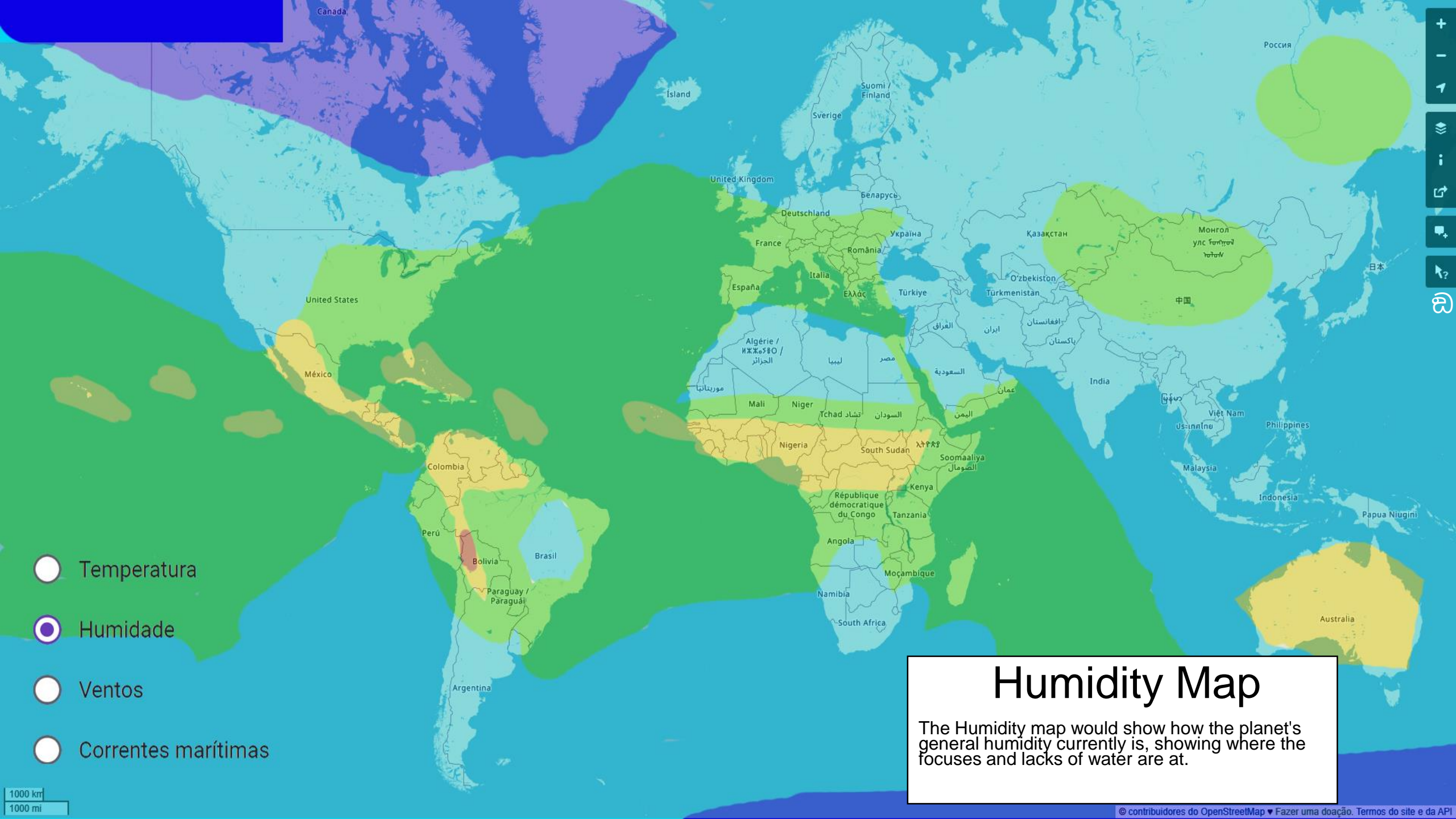
A NEW WAY TO SEE LIFE



O.S.W. API OPENSTREETMAP PLATFORM

CLIMATIC REPRESENTATIONS API

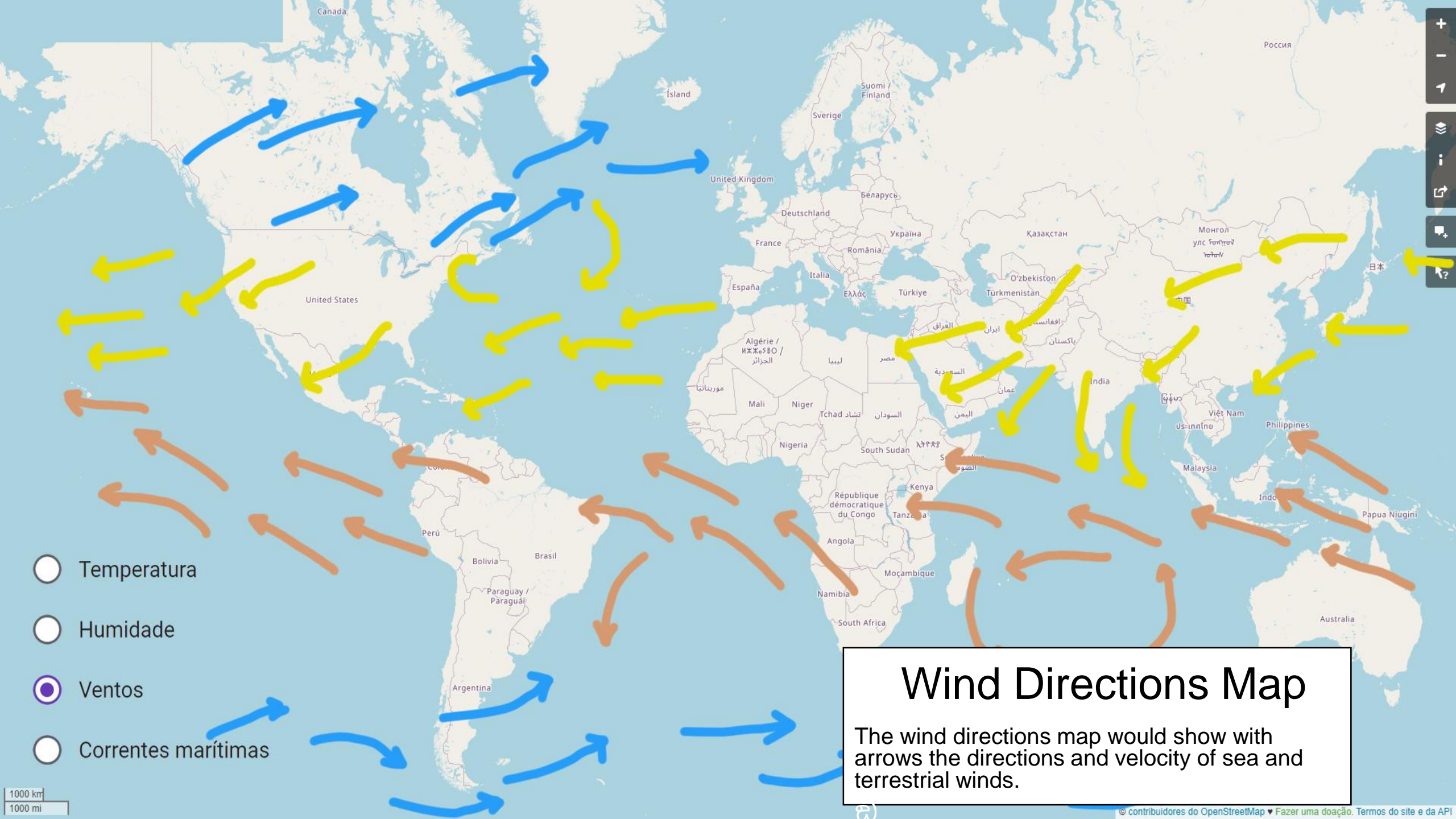




- Temperatura
- Humidade
- Ventos
- Correntes marítimas

Humidity Map

The Humidity map would show how the planet's general humidity currently is, showing where the focuses and lacks of water are at.



○ Temperatura

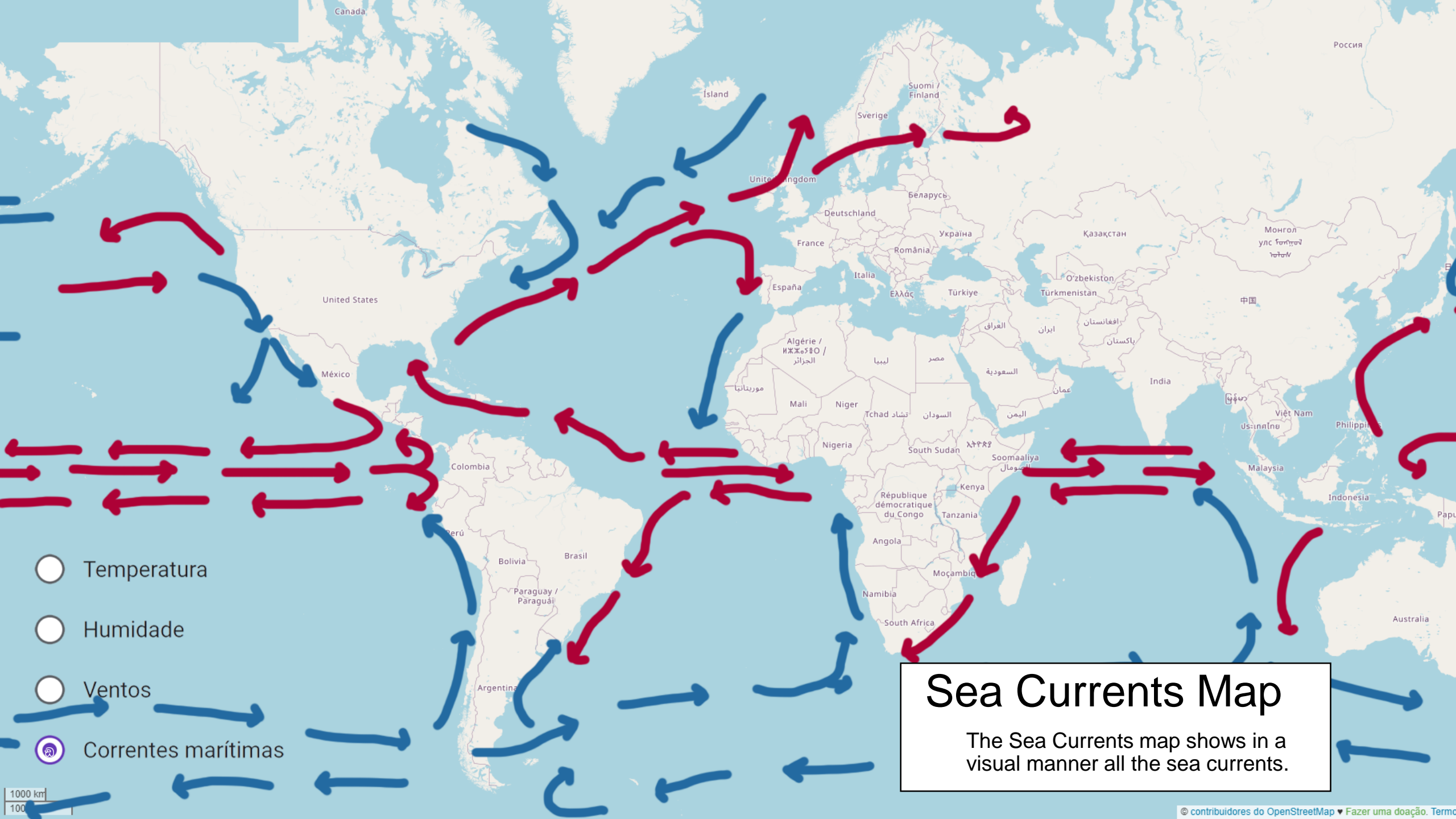
○ Humidade

● Ventos

○ Correntes marítimas

Wind Directions Map

The wind directions map would show with arrows the directions and velocity of sea and terrestrial winds.



- Temperatura
- Humidade
- Ventos
- 🌀 Correntes marítimas

Sea Currents Map
The Sea Currents map shows in a visual manner all the sea currents.

1000 km
100

+
•
○

OPEN SOURCE WORLD



A NEW WAY TO SEE LIFE

Team Members



Rudi Becker Neto



Lucas Wirthur
Campesinato
Mell



Jordão Borges Dos
Reis