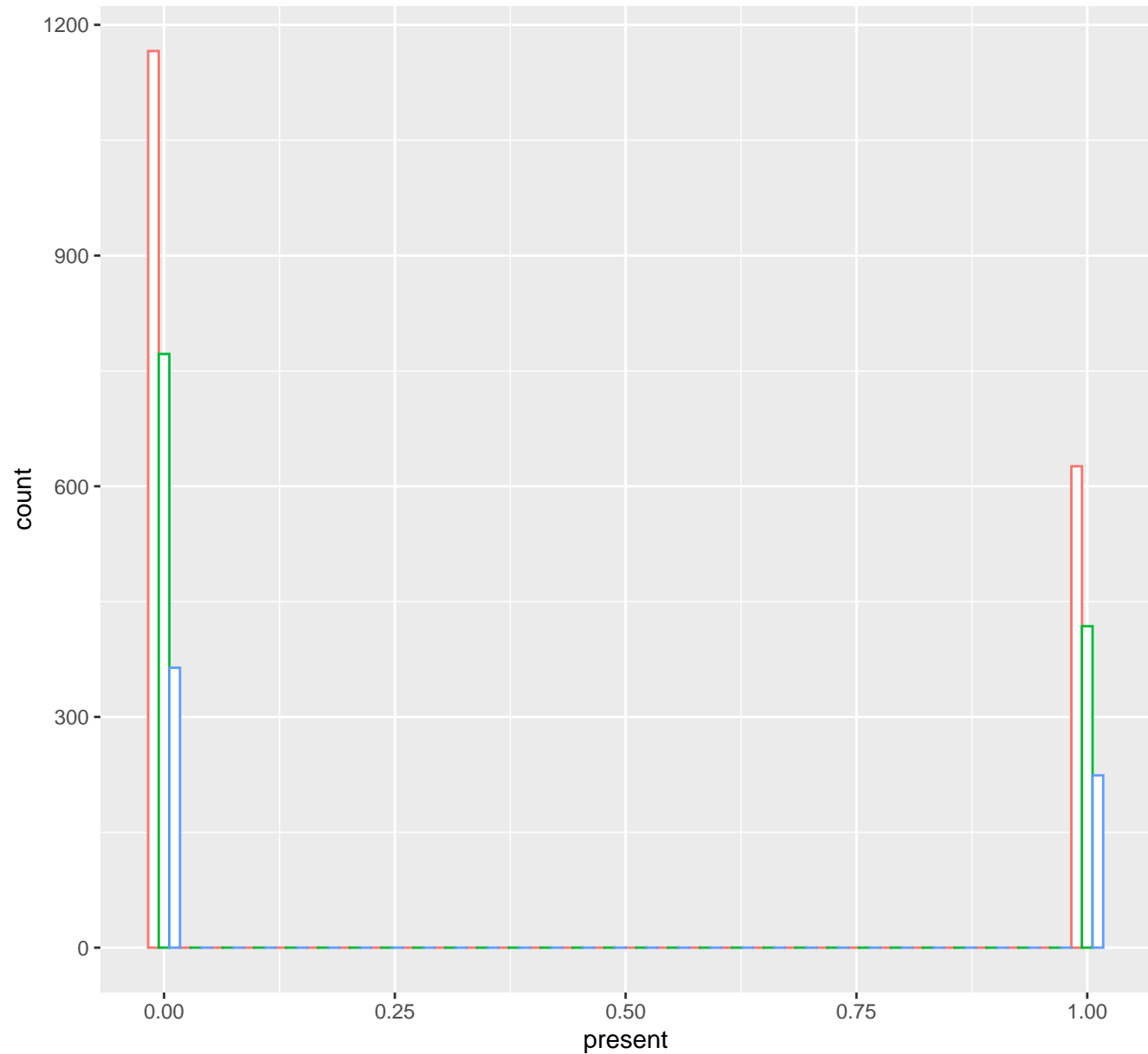

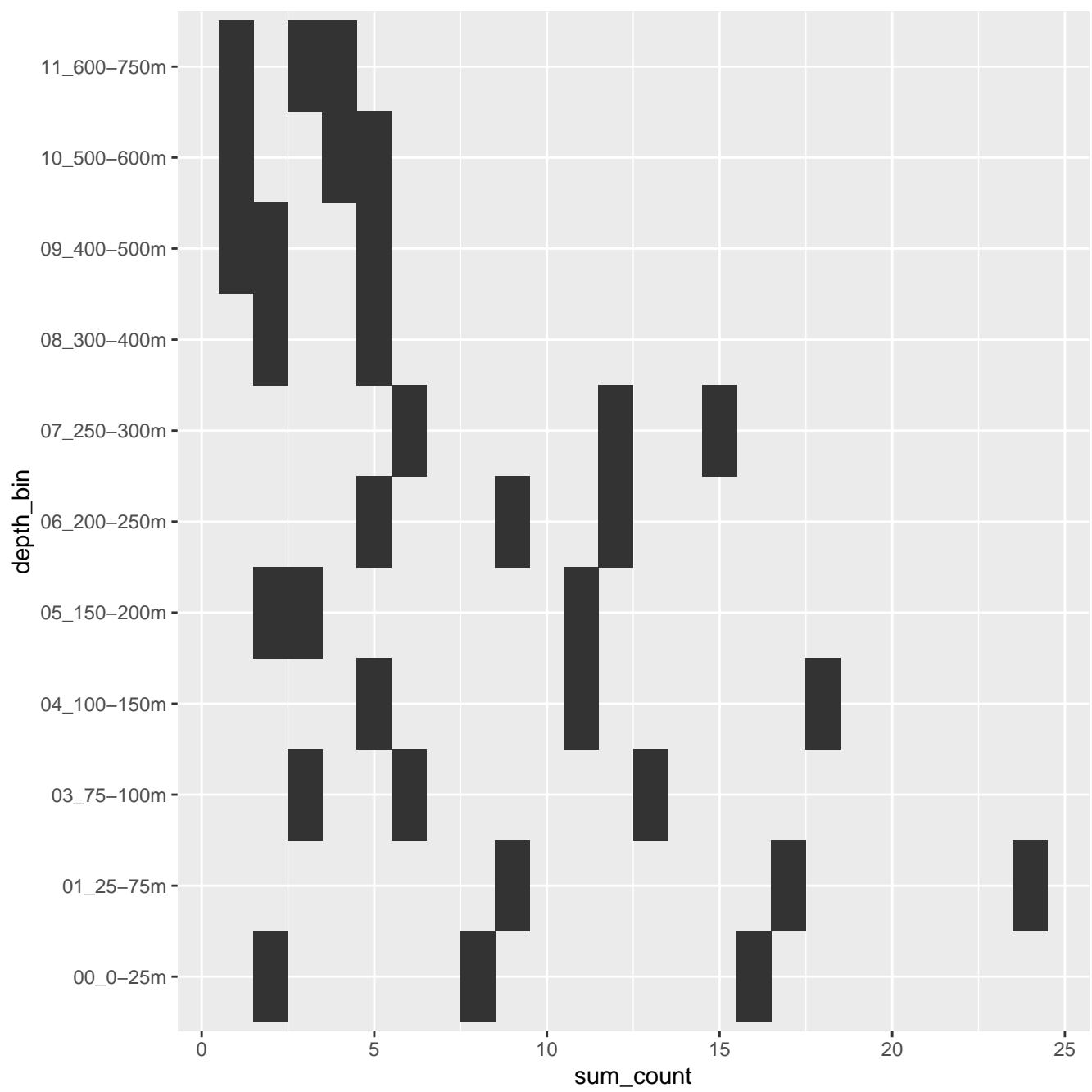


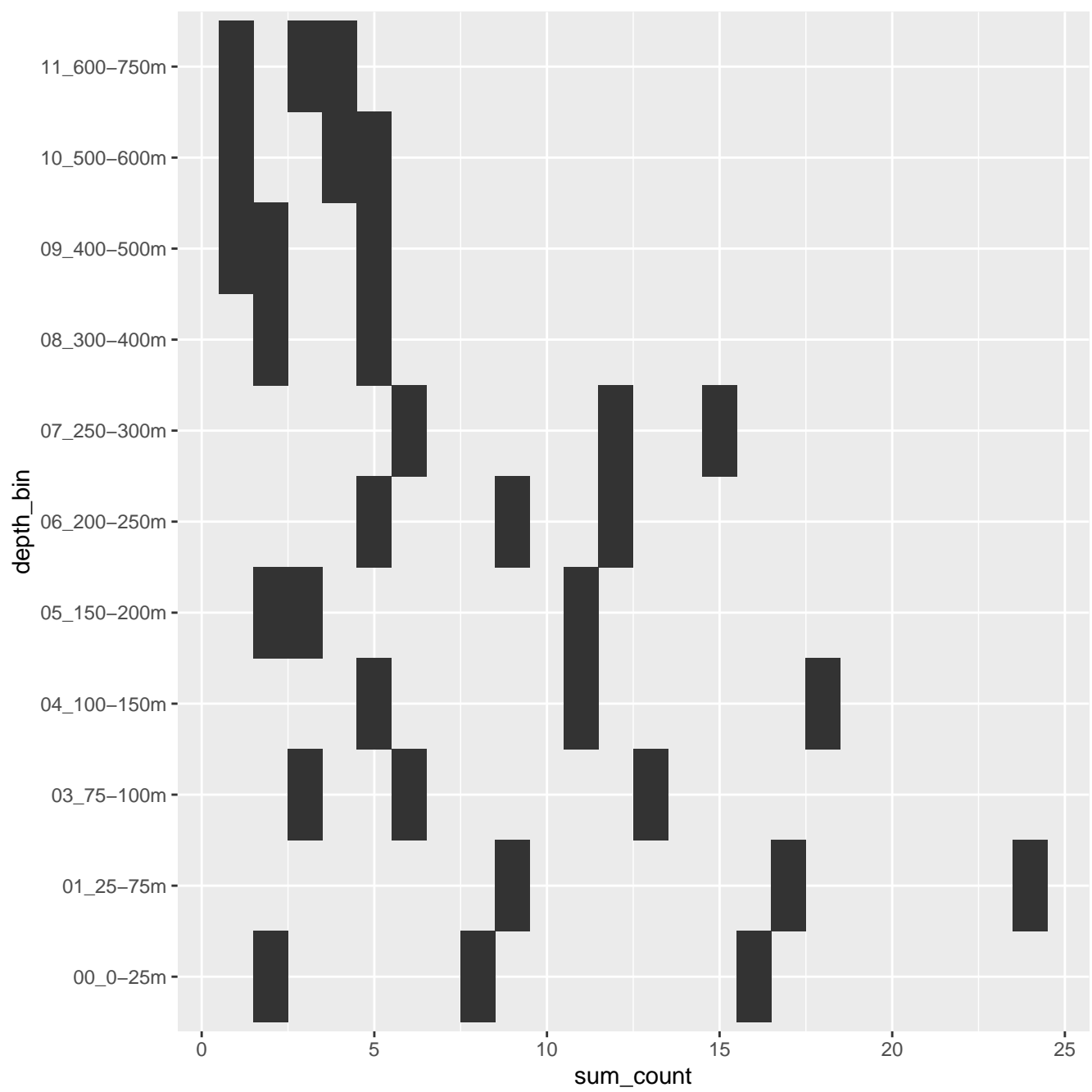
diel □ day □ night □ transition

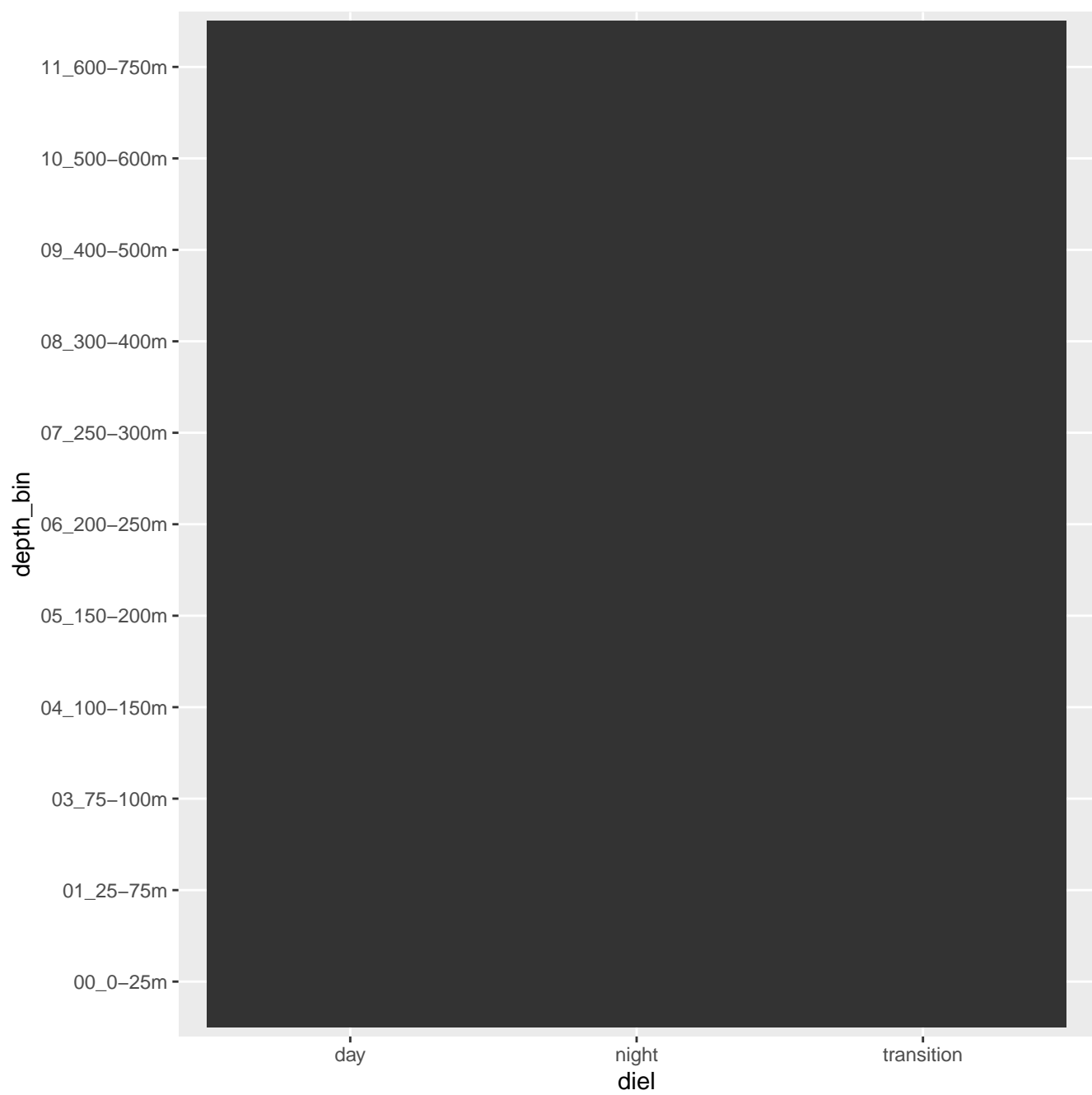


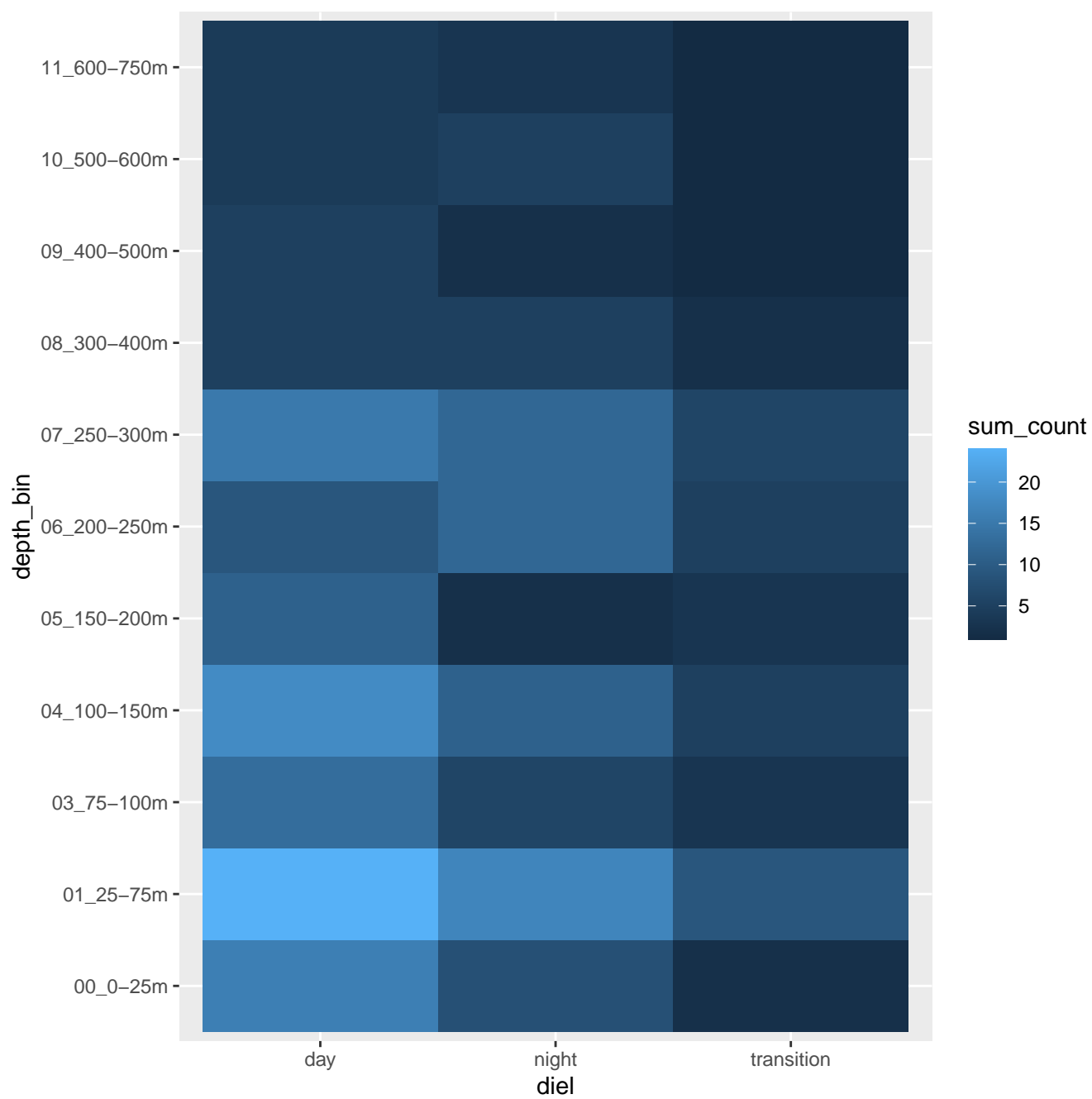






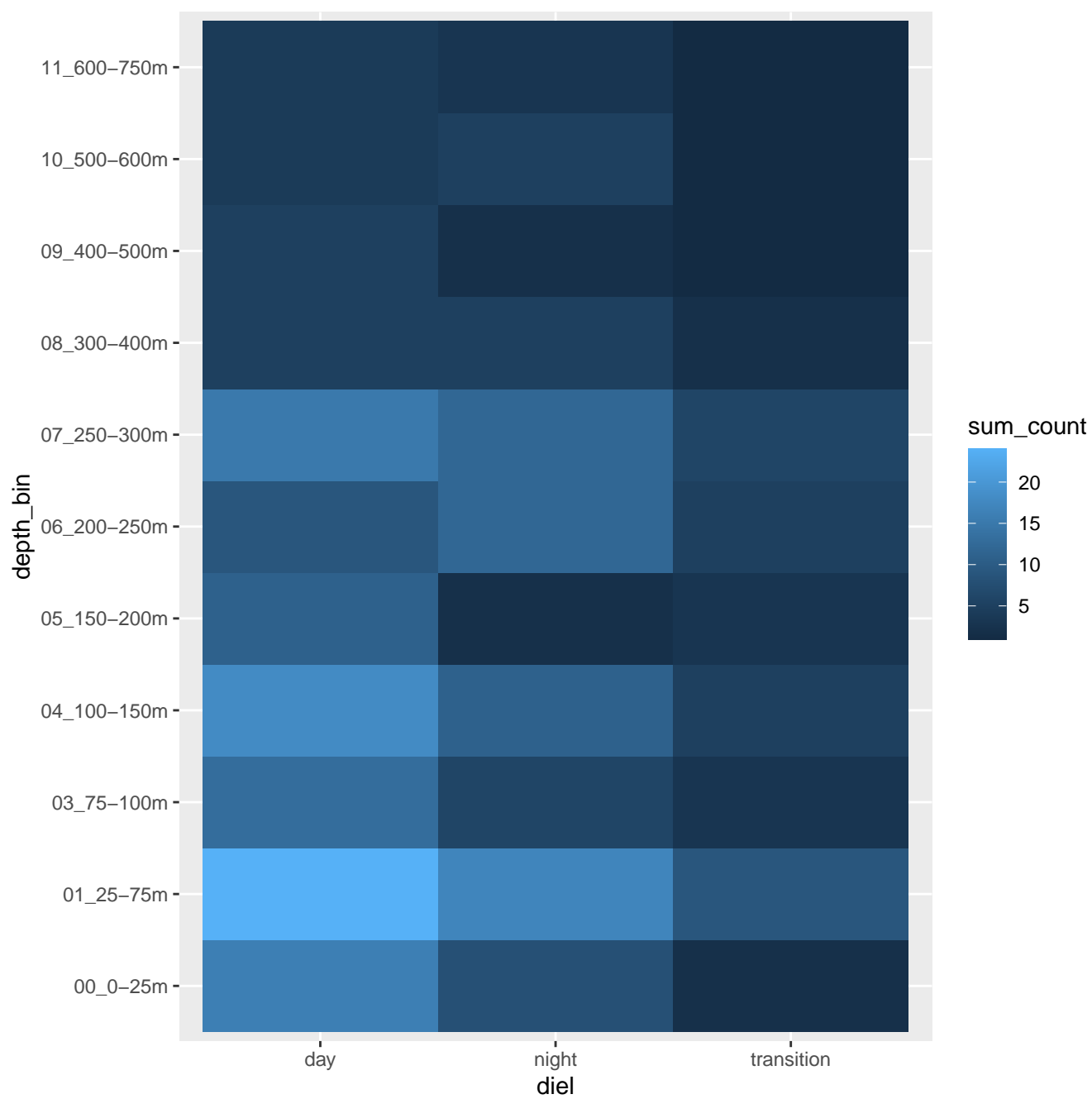


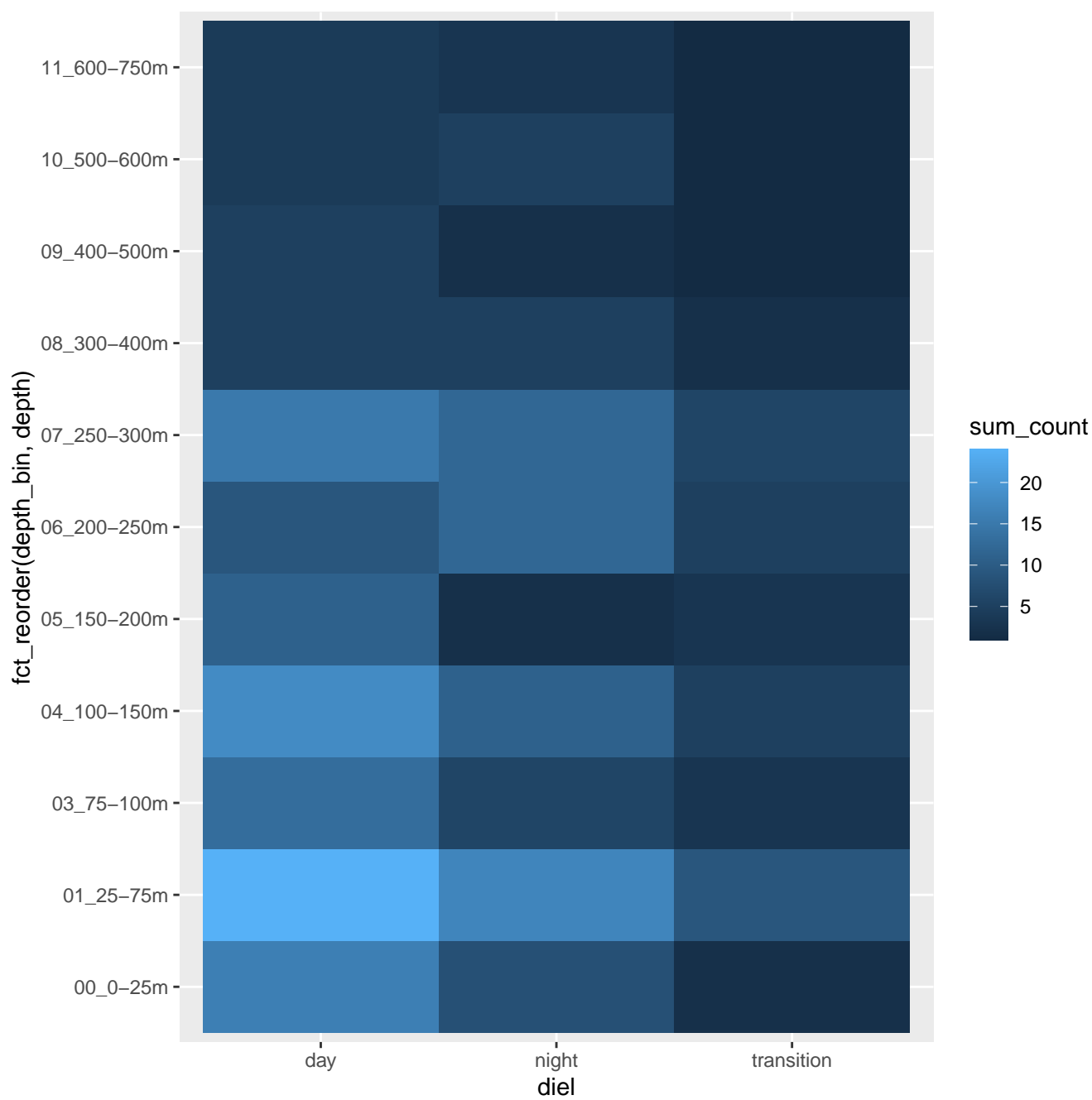


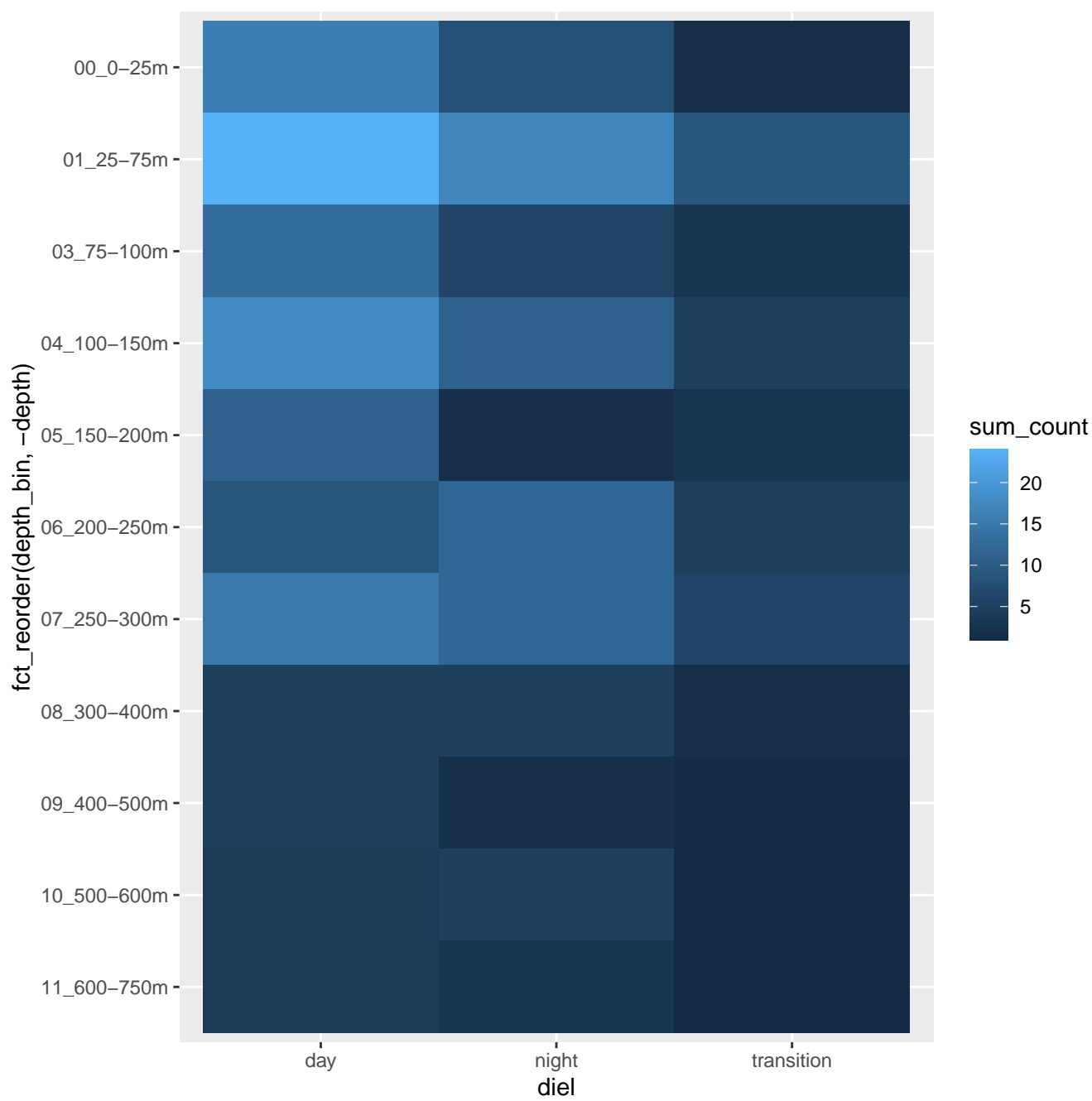




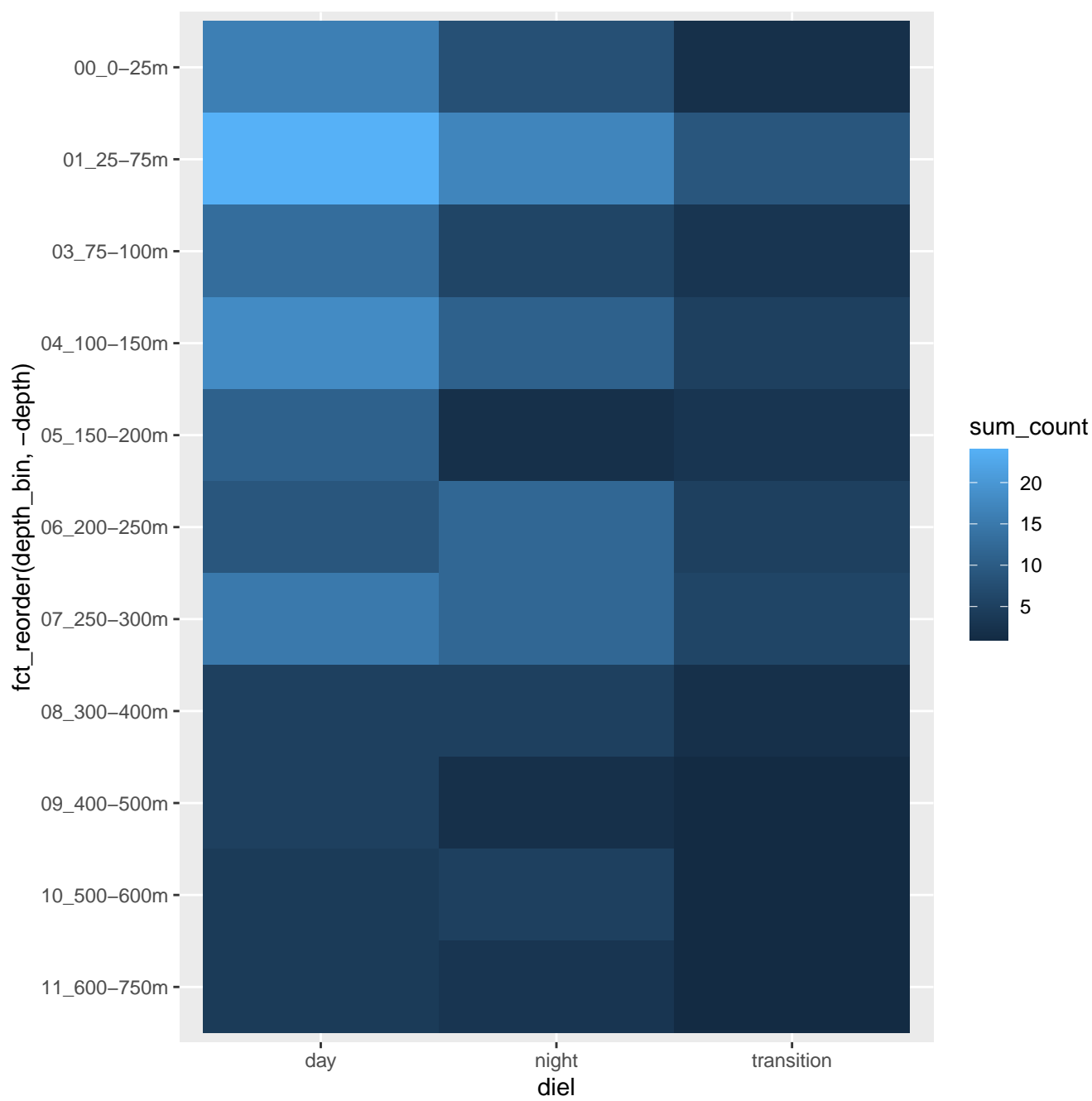


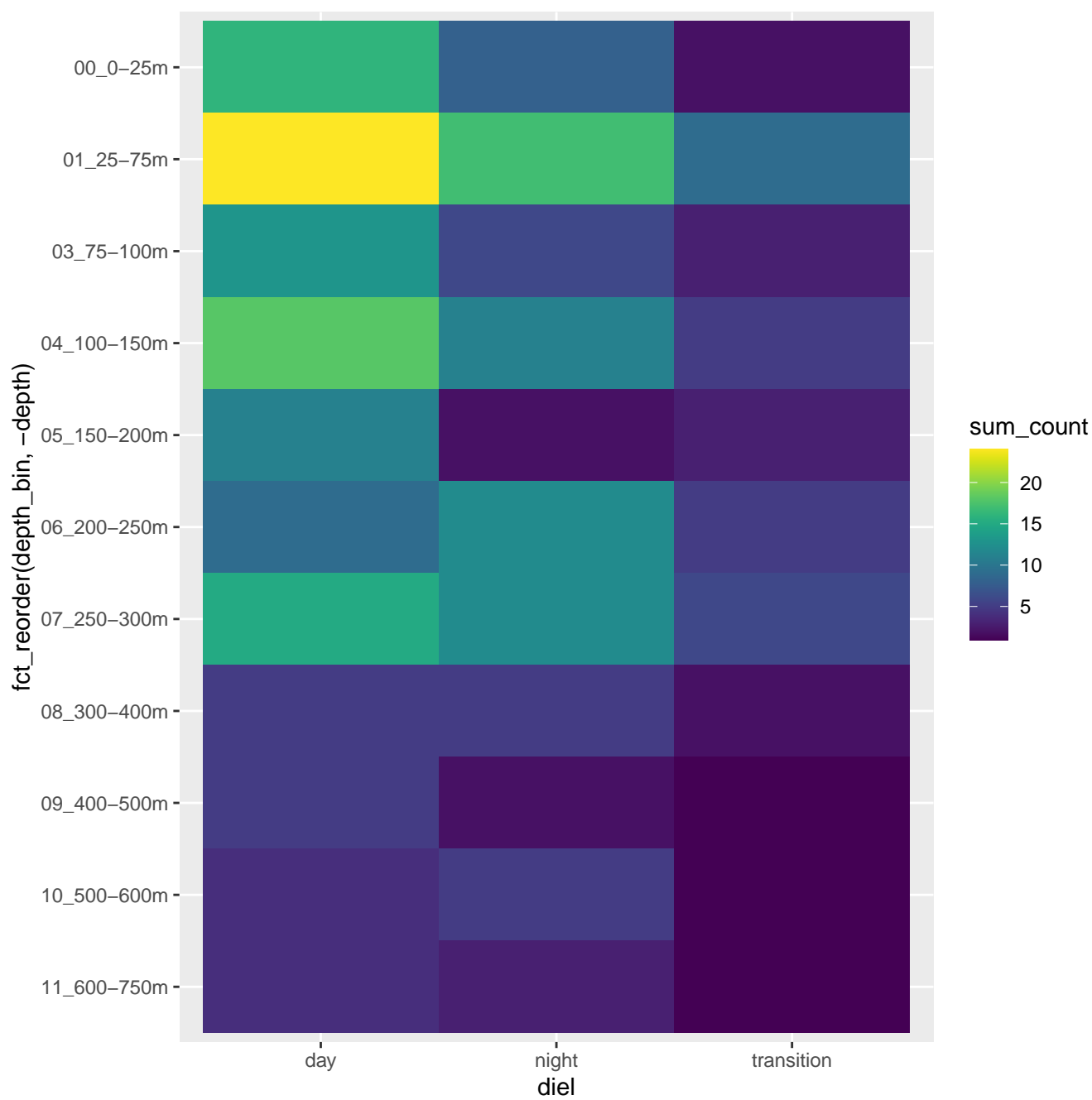


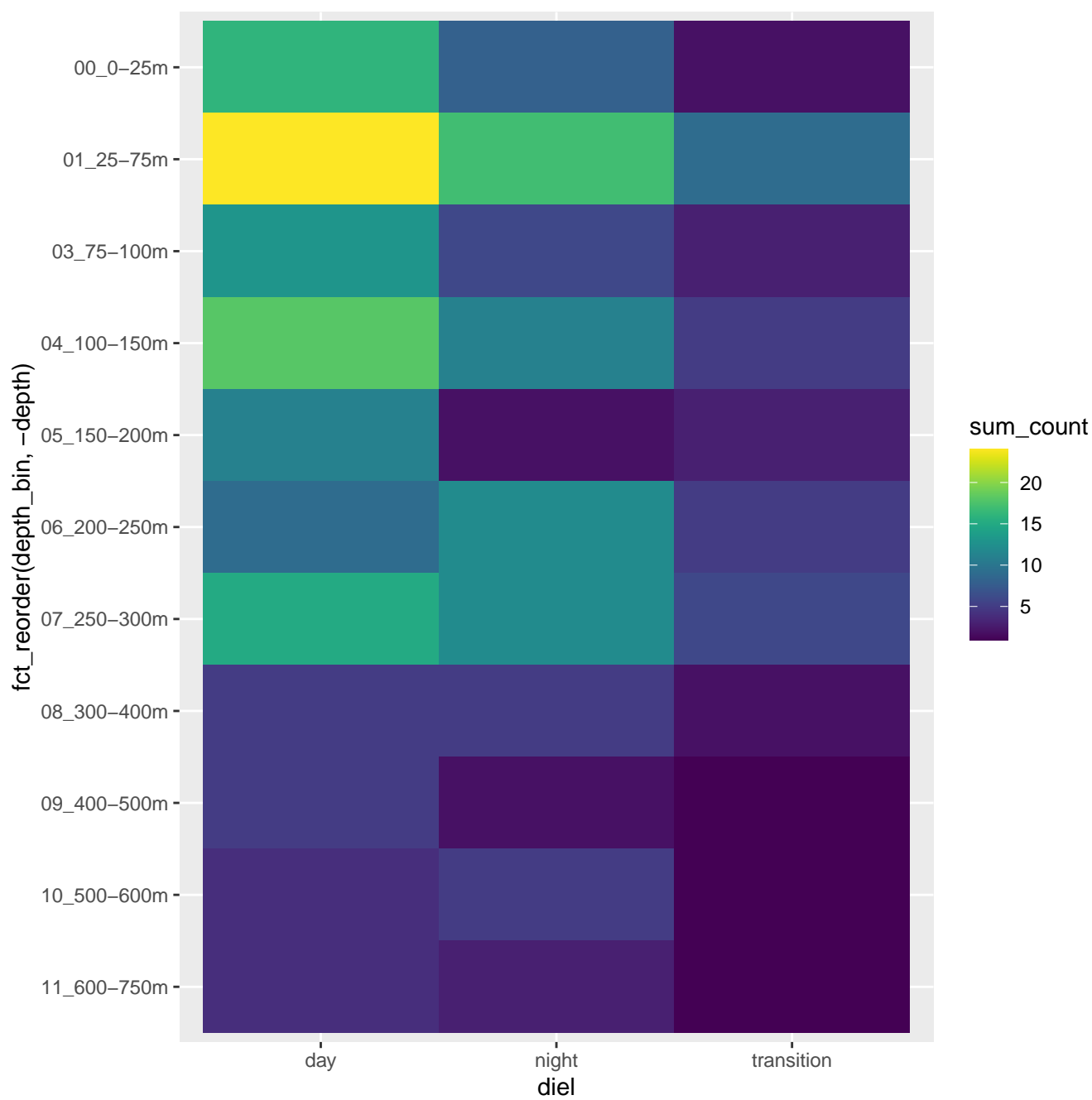


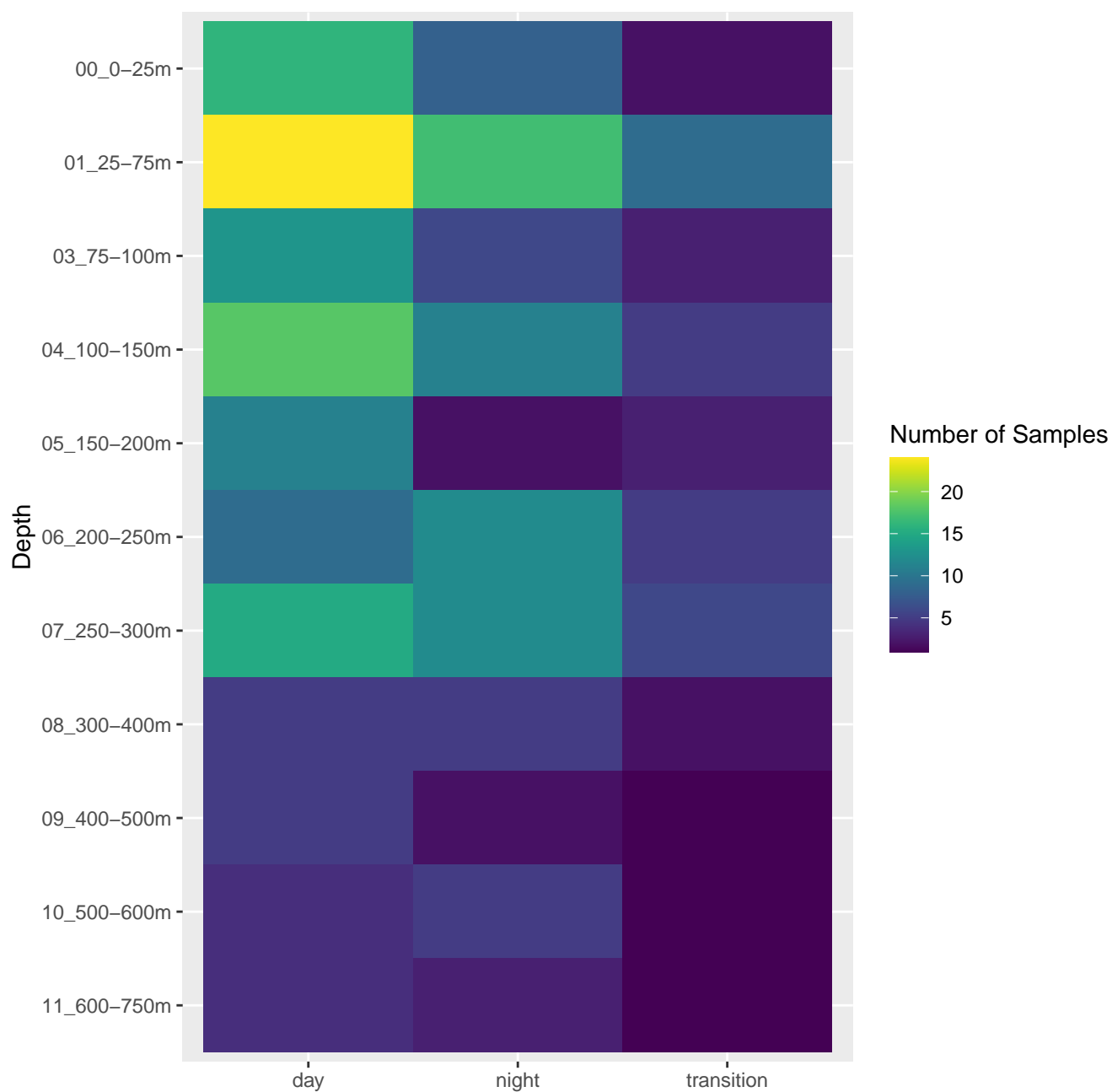


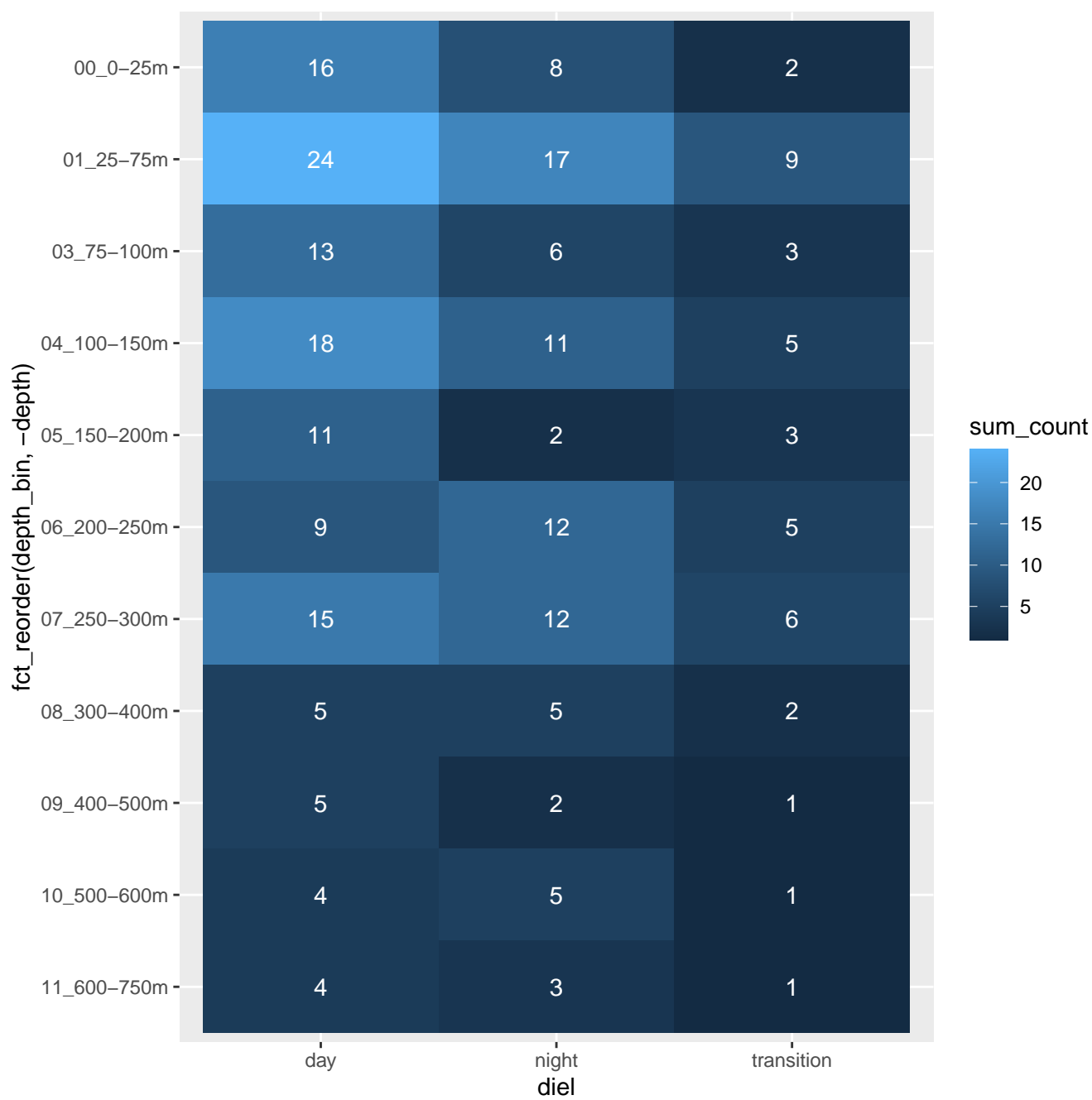


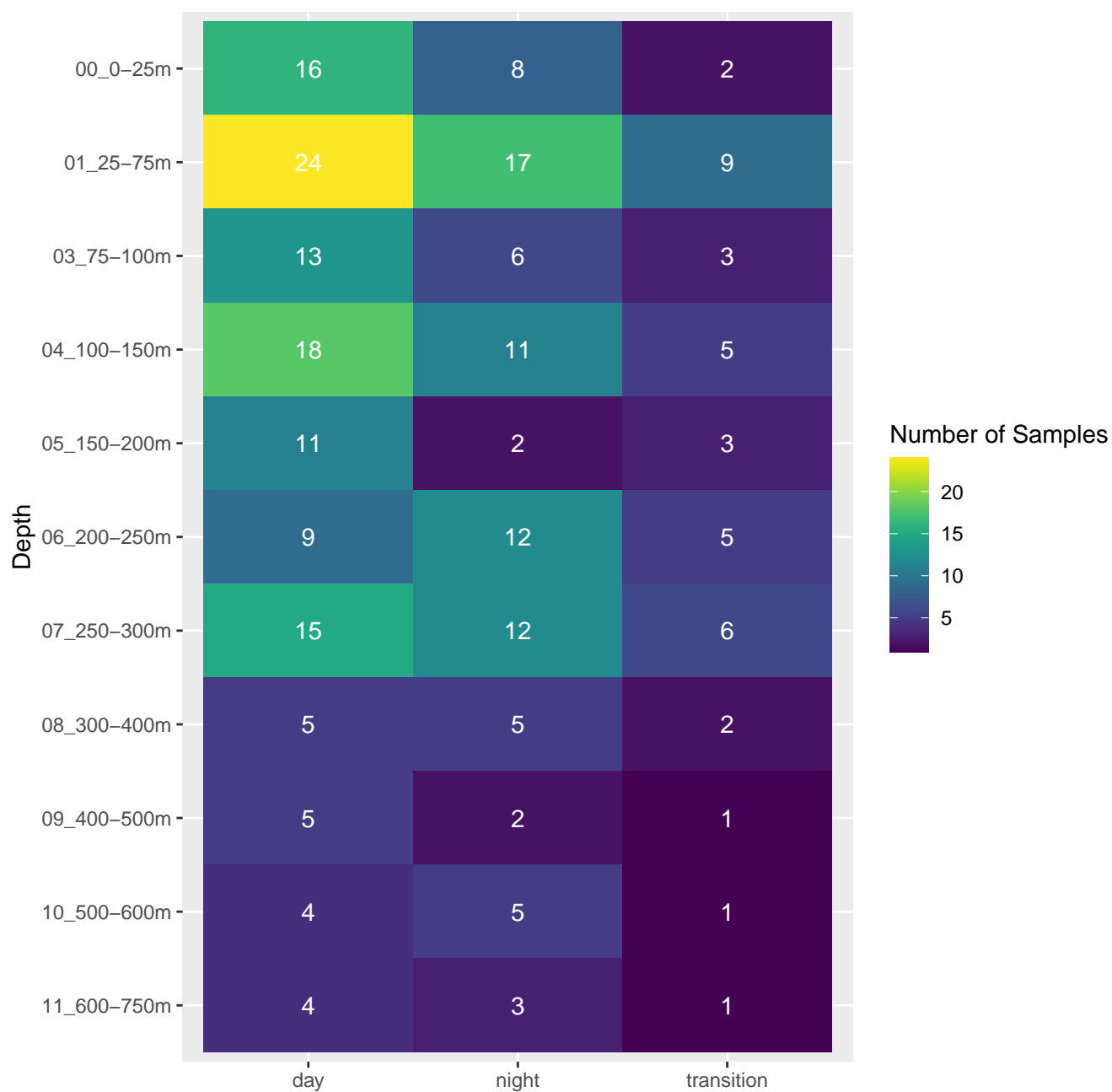


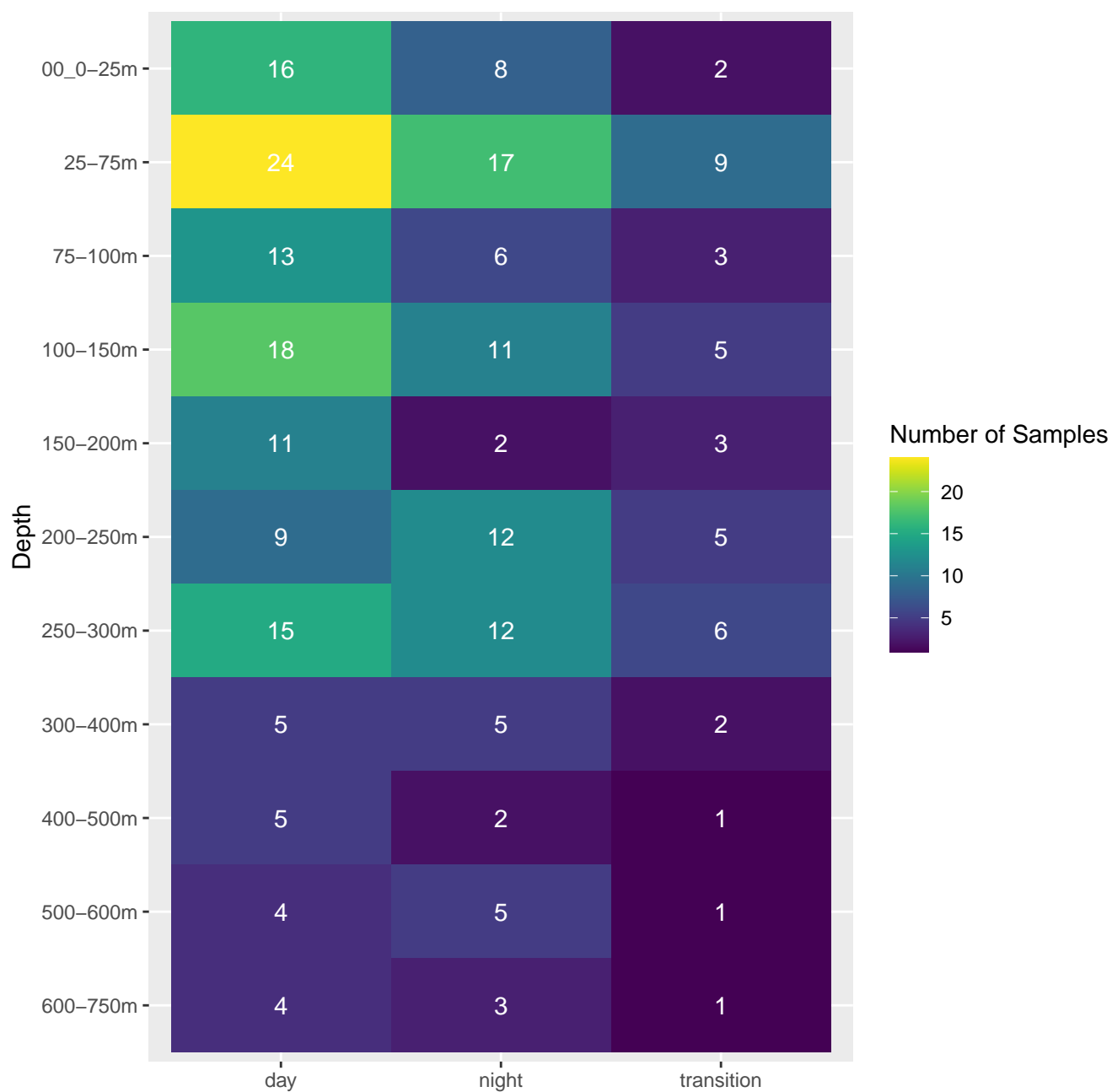


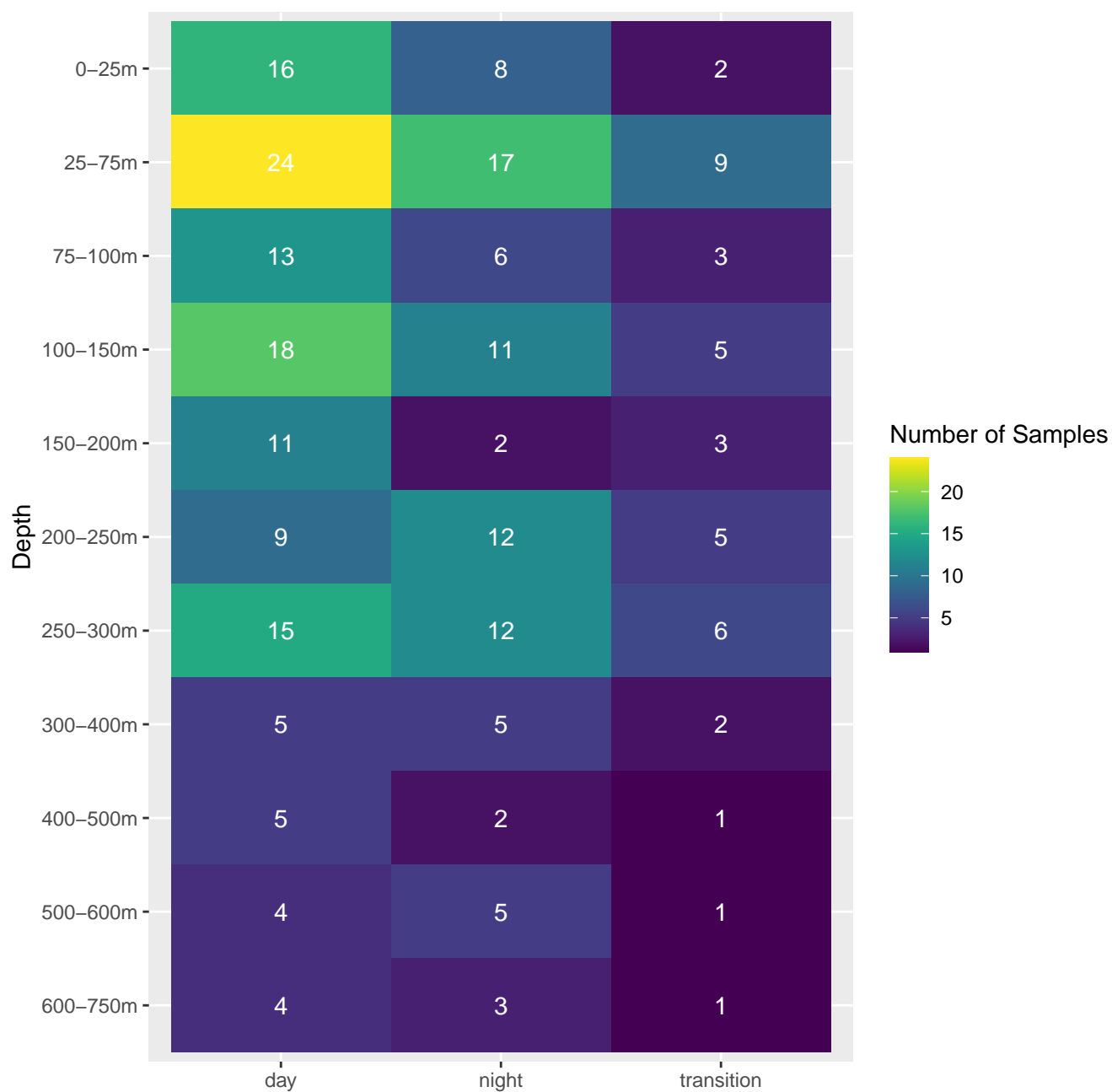







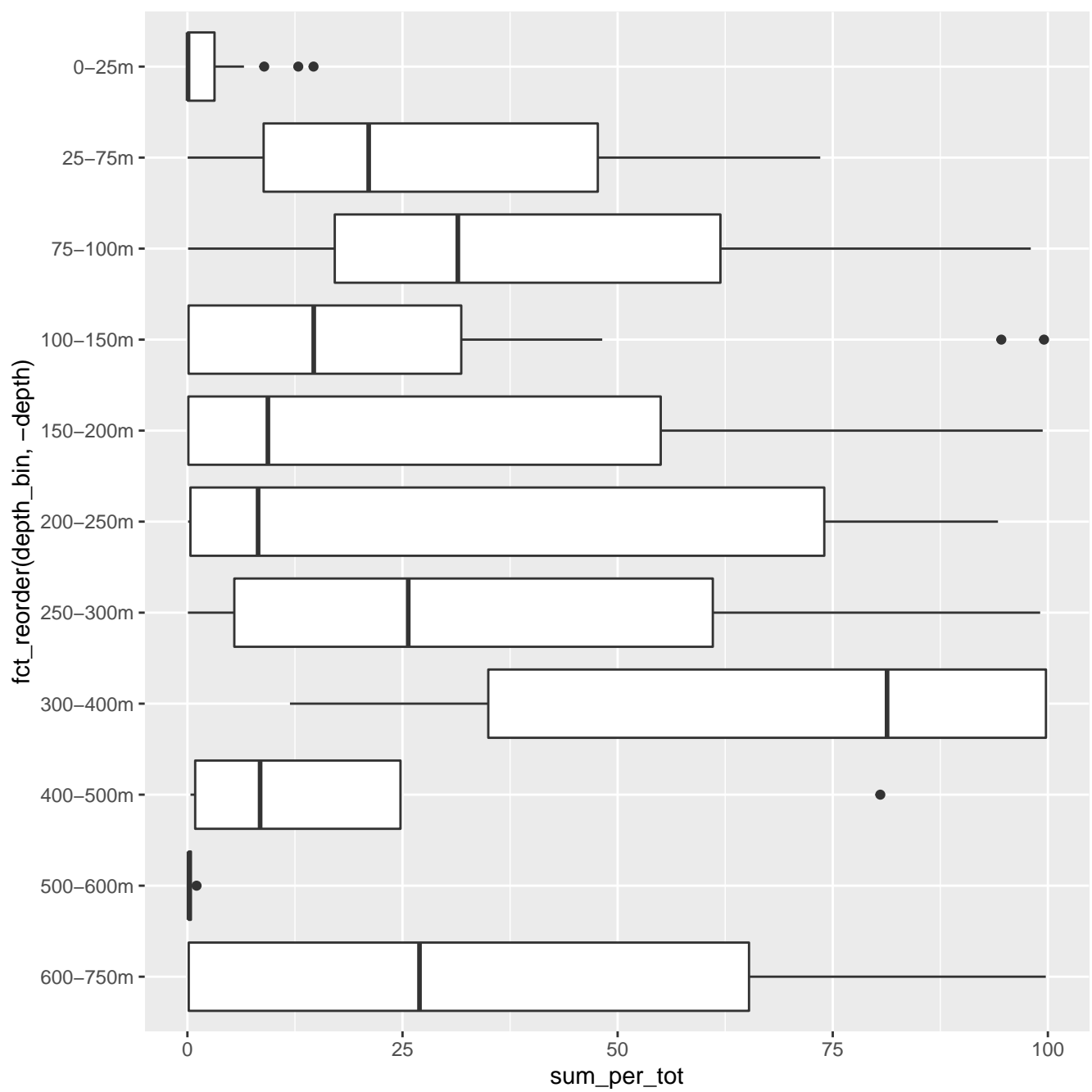


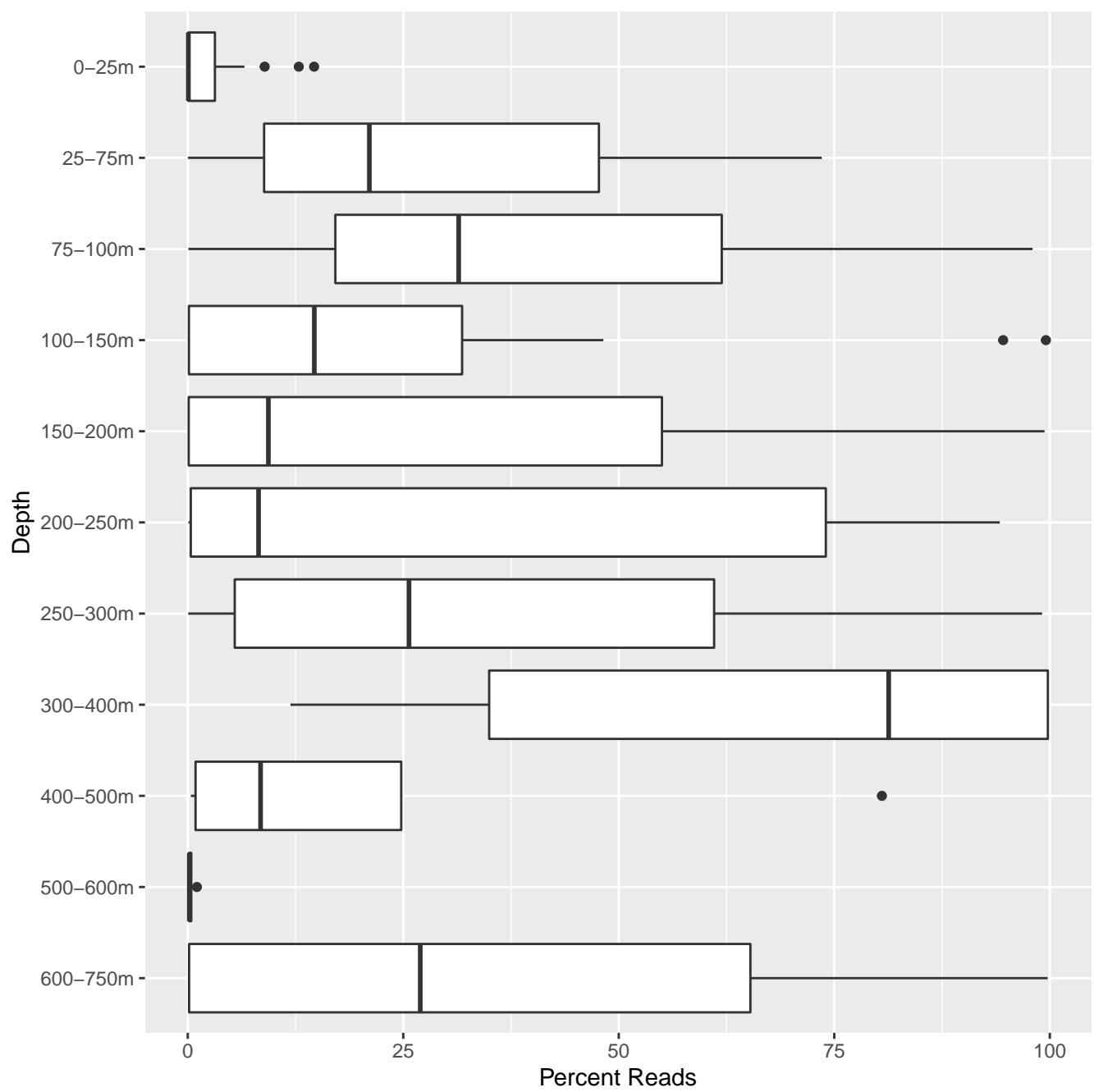


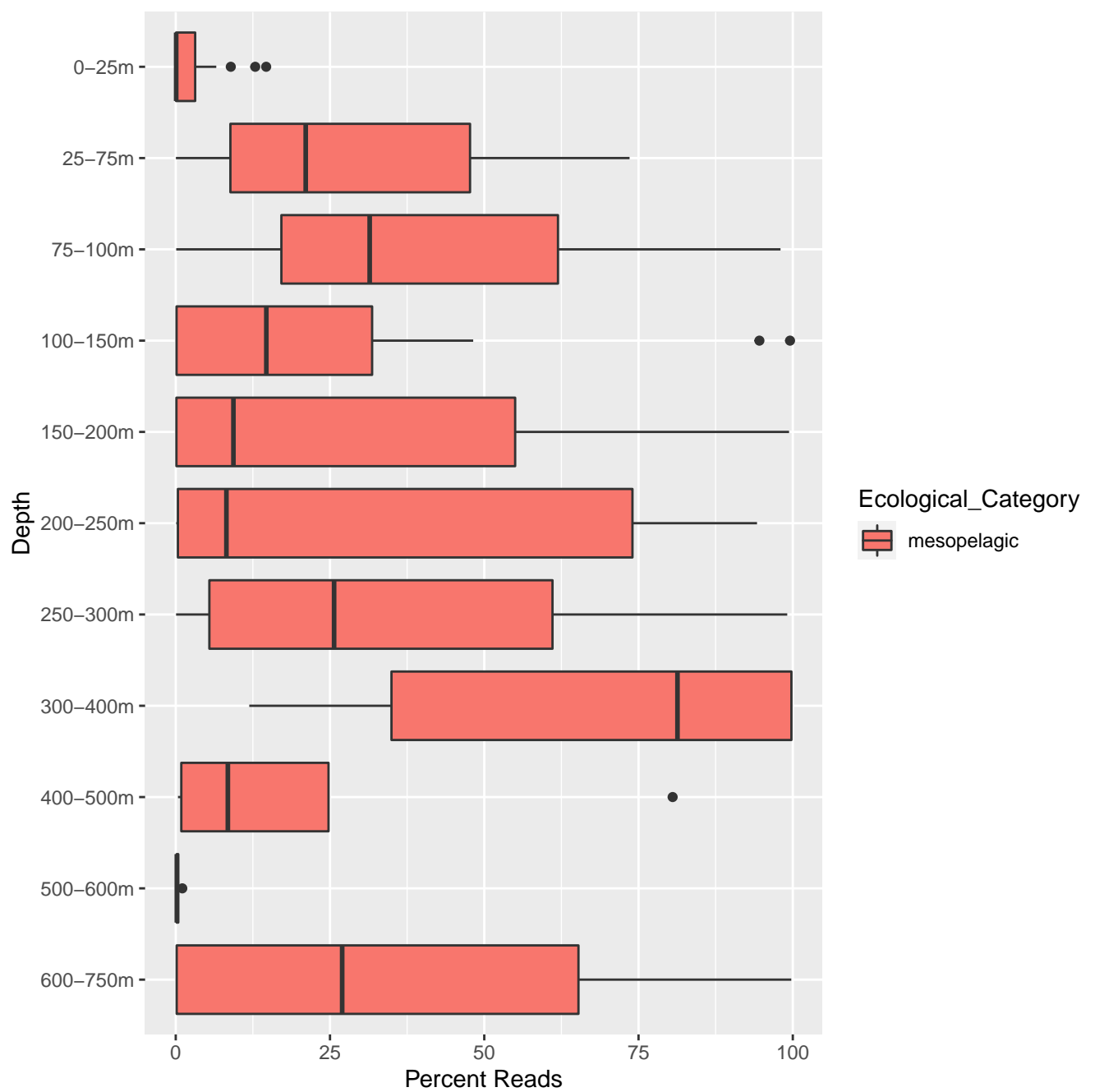


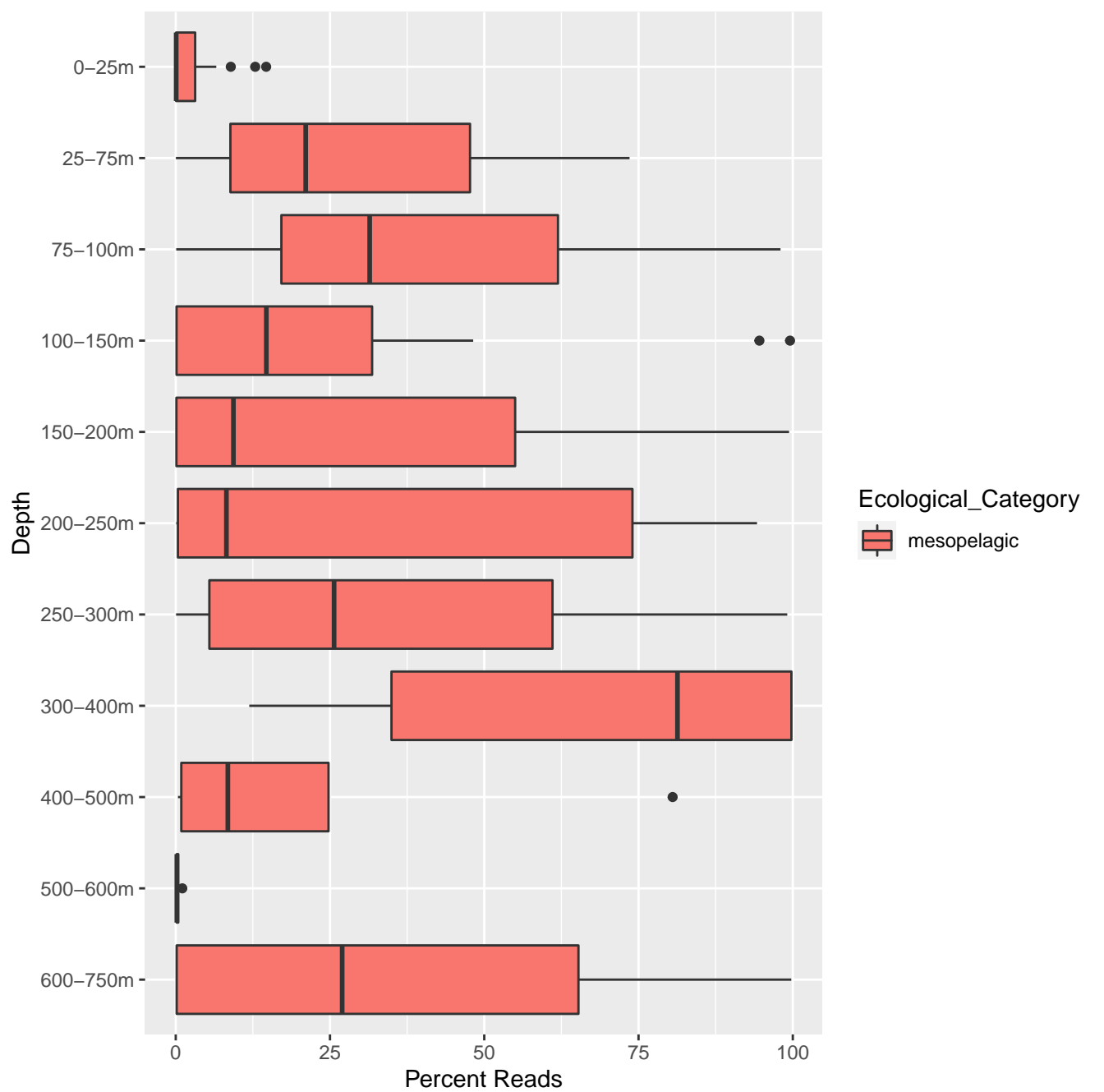


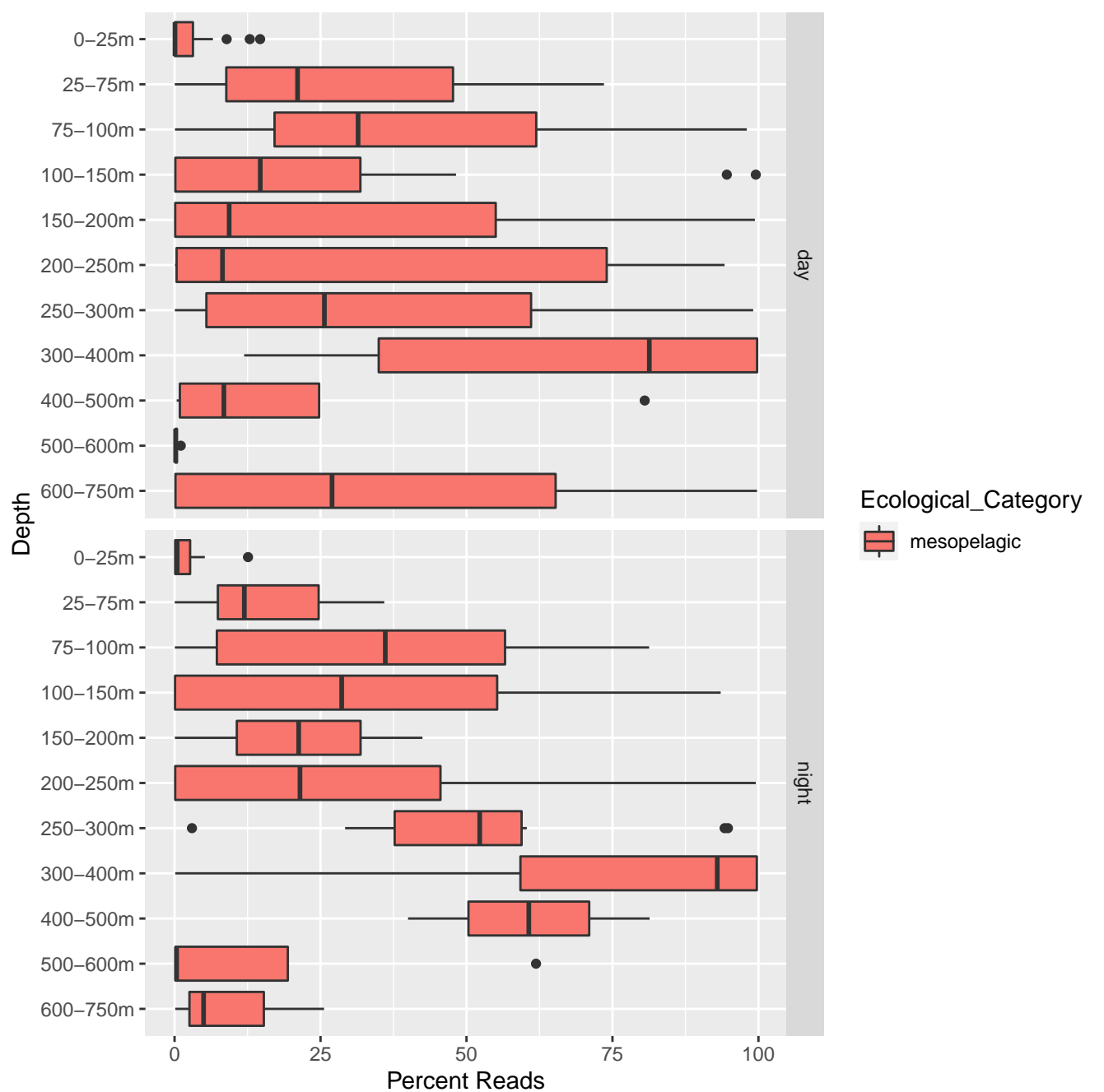


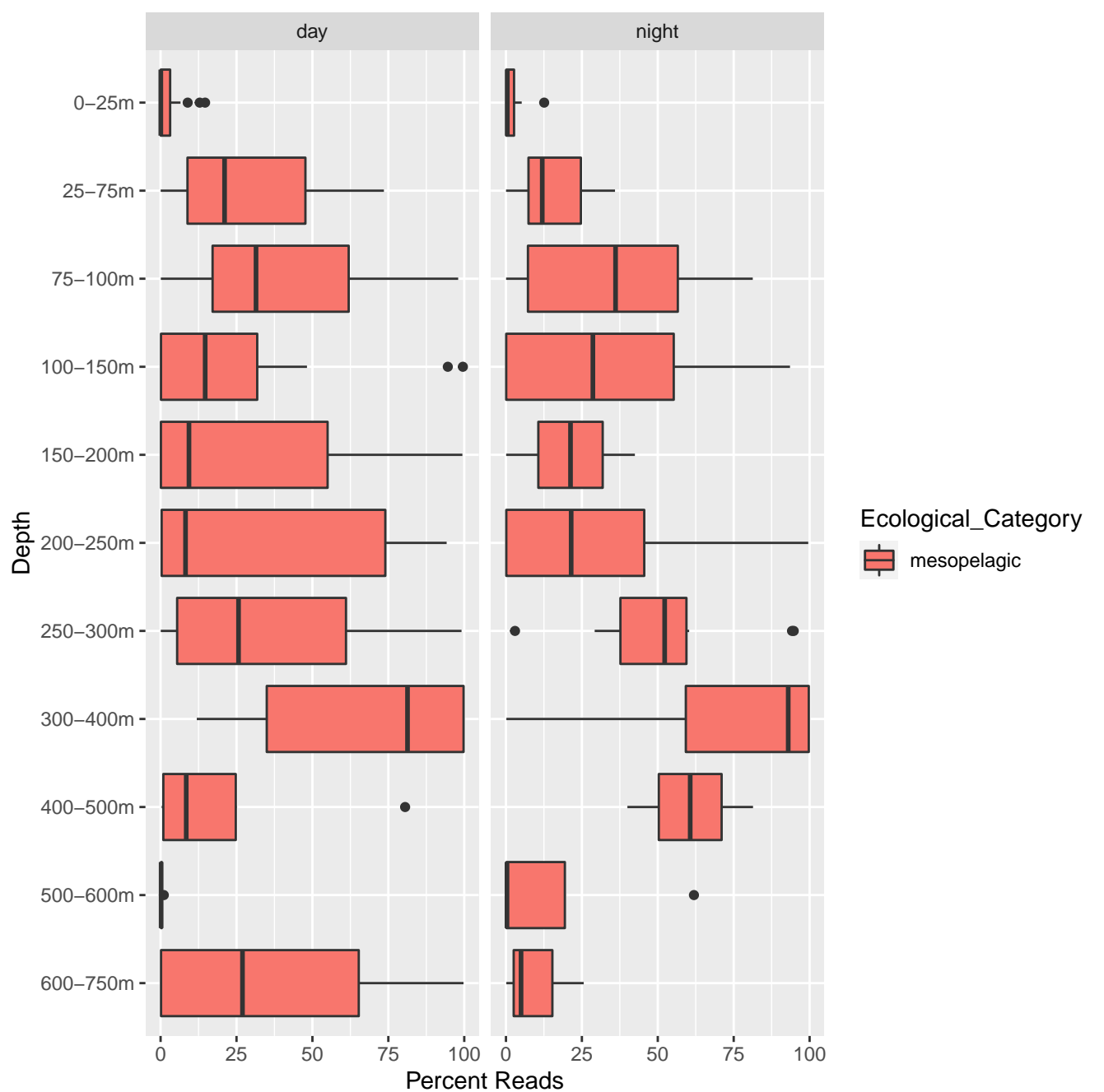












## mesopelagic

Depth

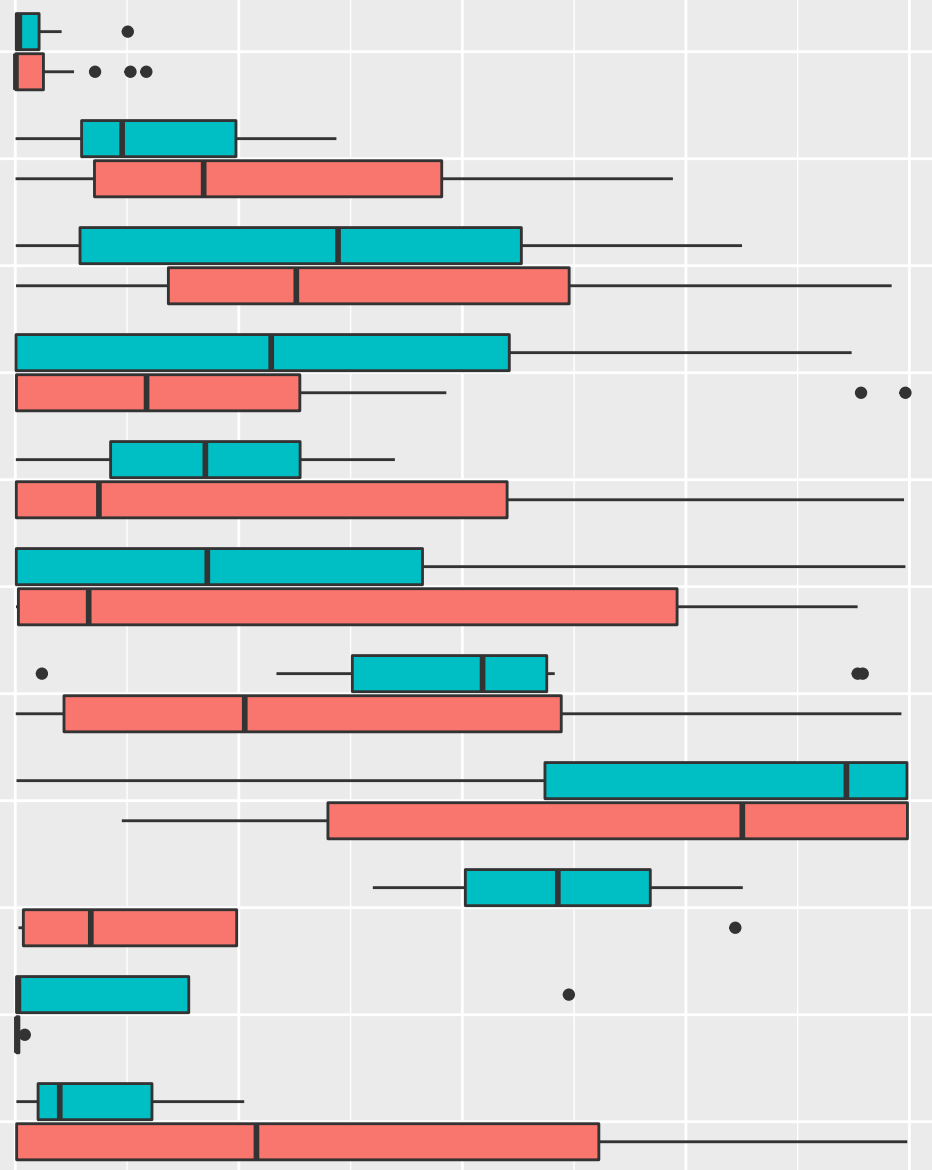
0–25m  
25–75m  
75–100m  
100–150m  
150–200m  
200–250m  
250–300m  
300–400m  
400–500m  
500–600m  
600–750m

diel


day  
night

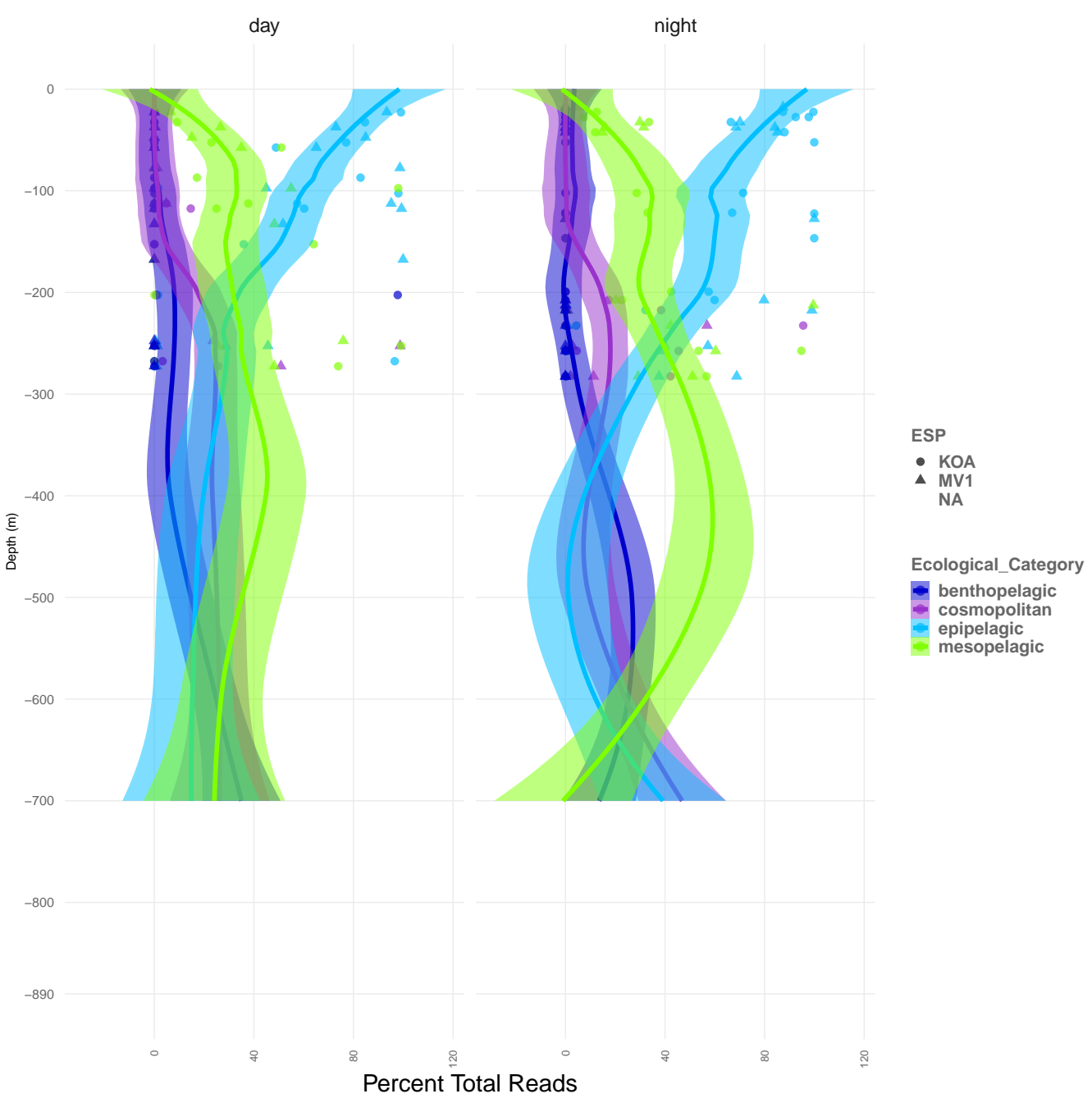
0 25 50 75 100

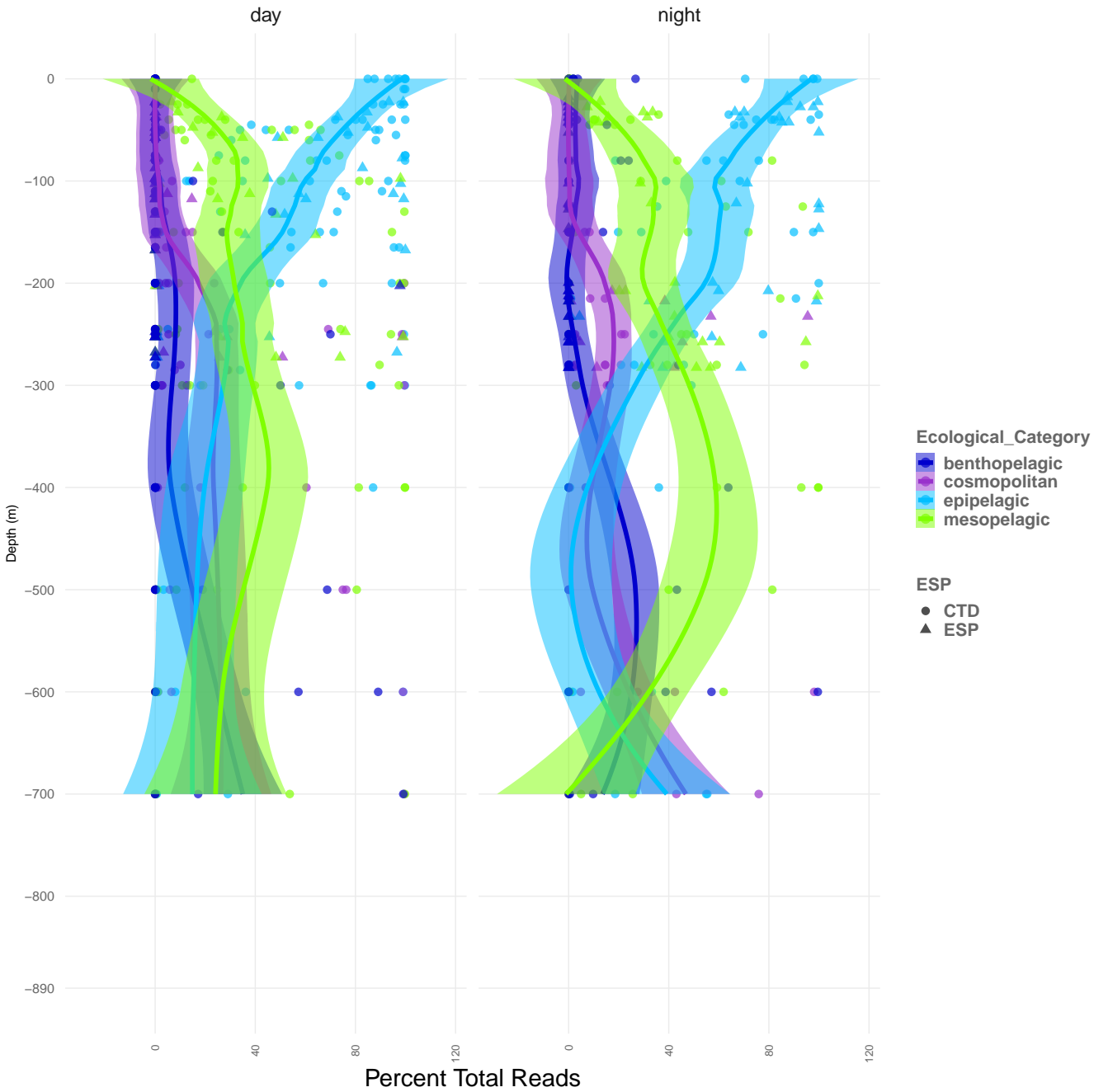
Percent Reads

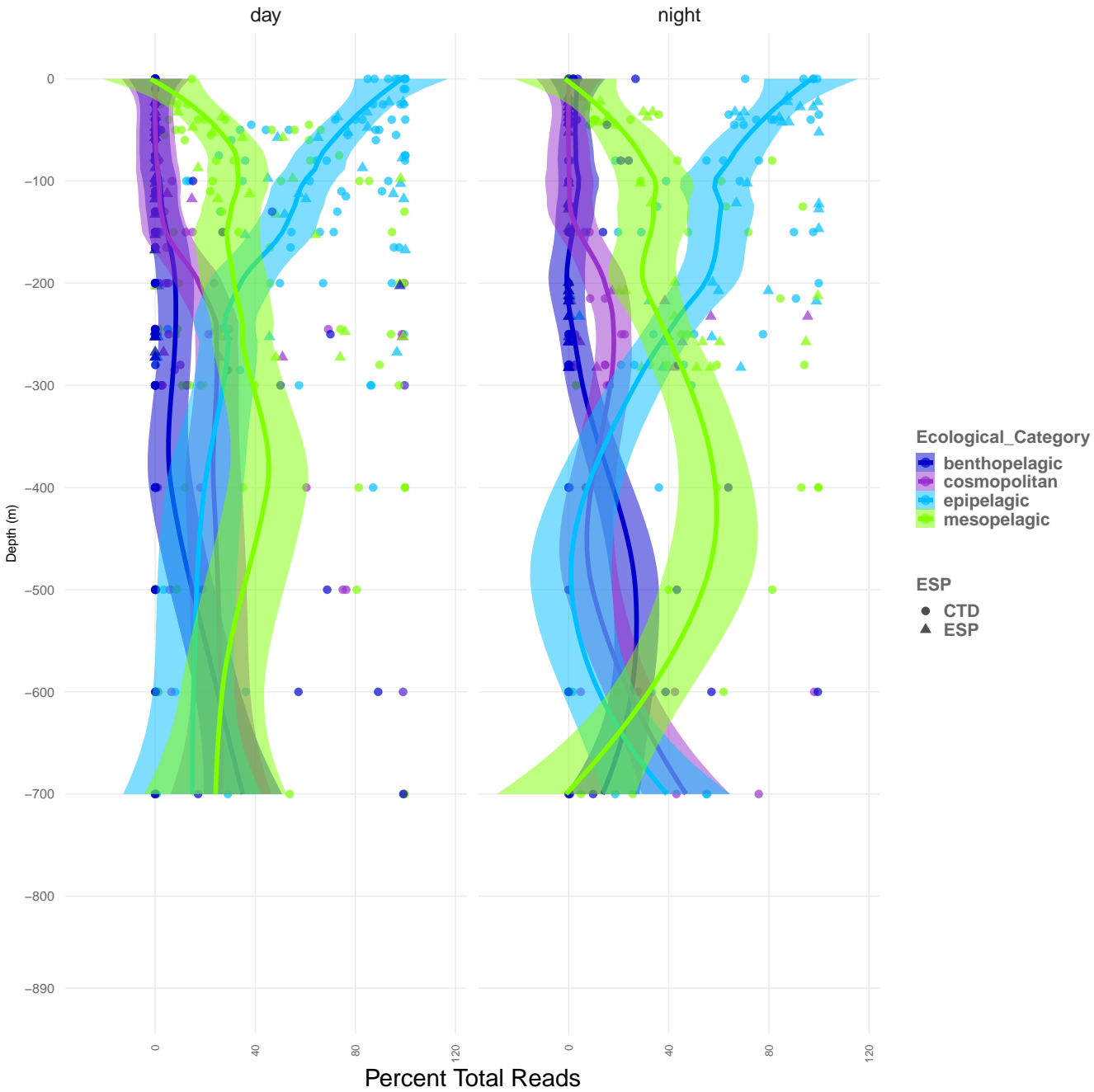


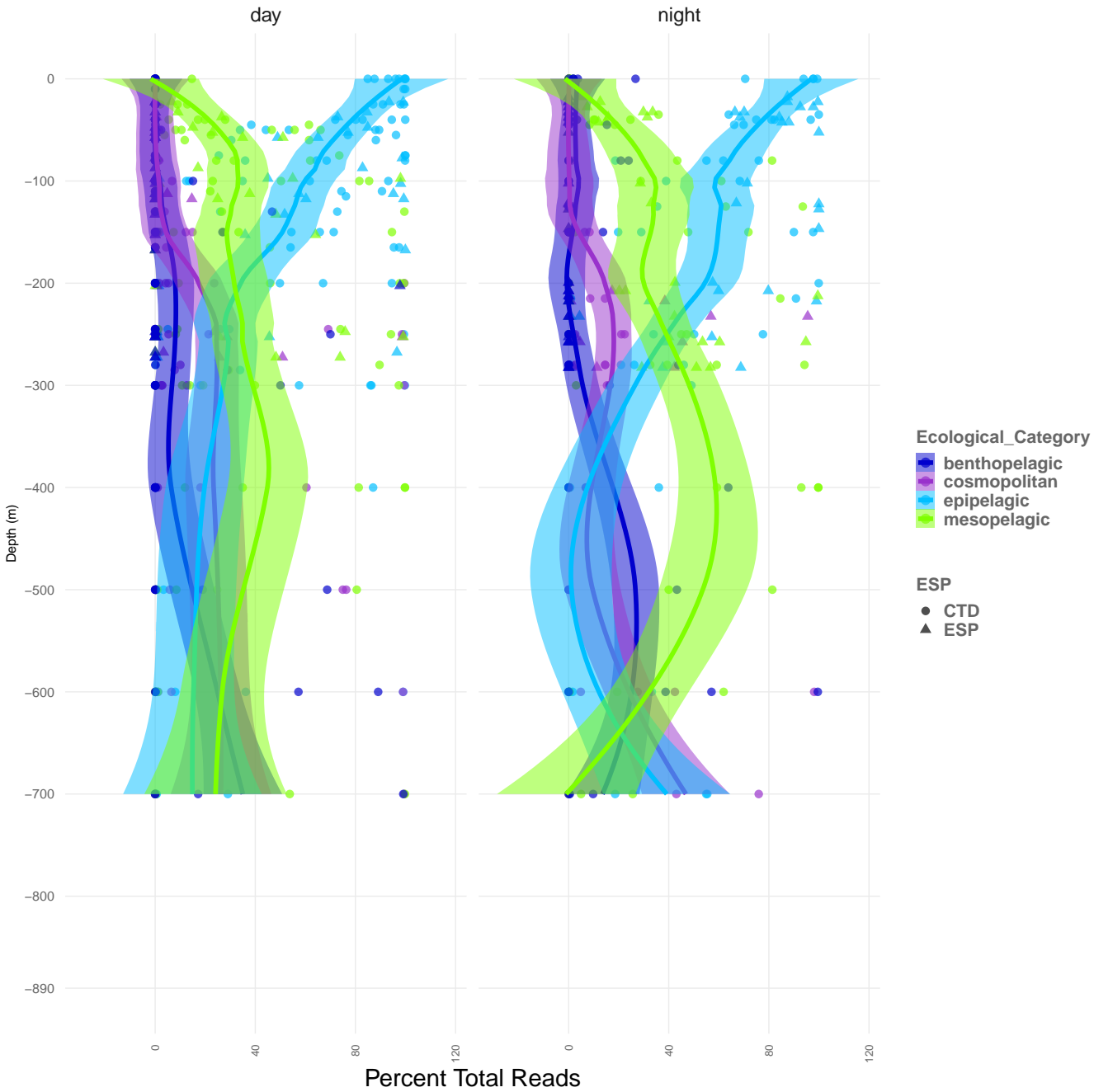


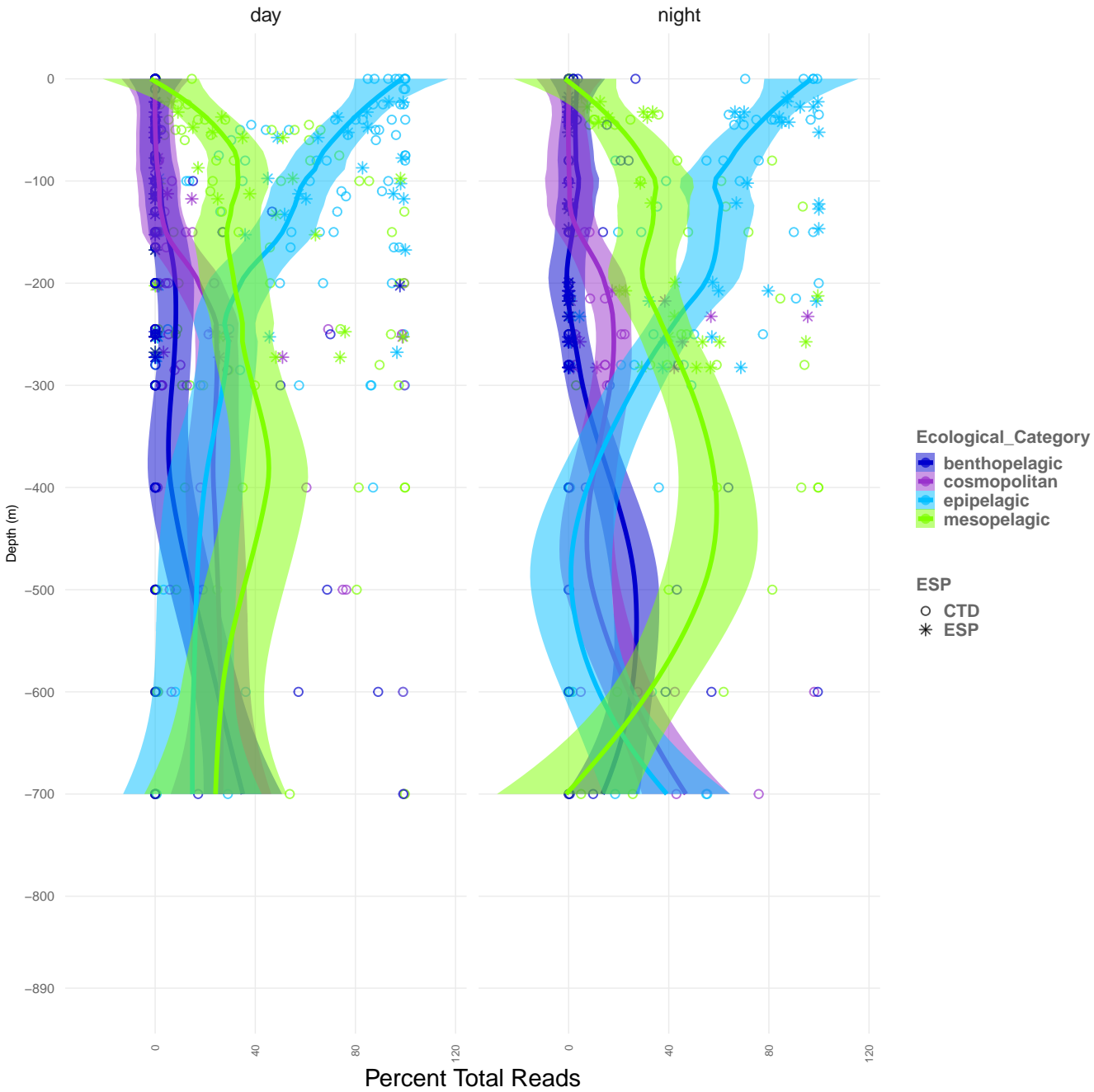


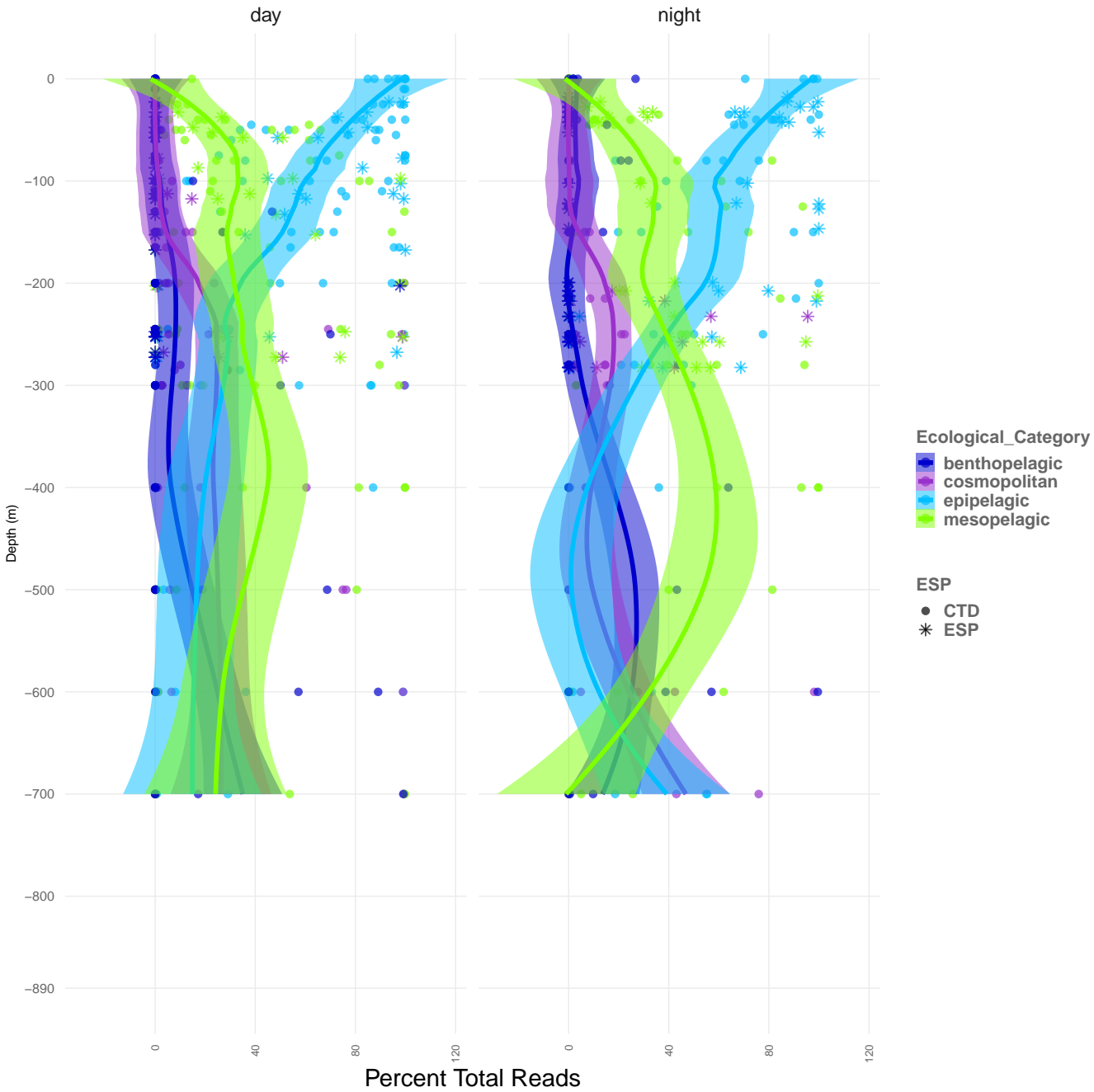


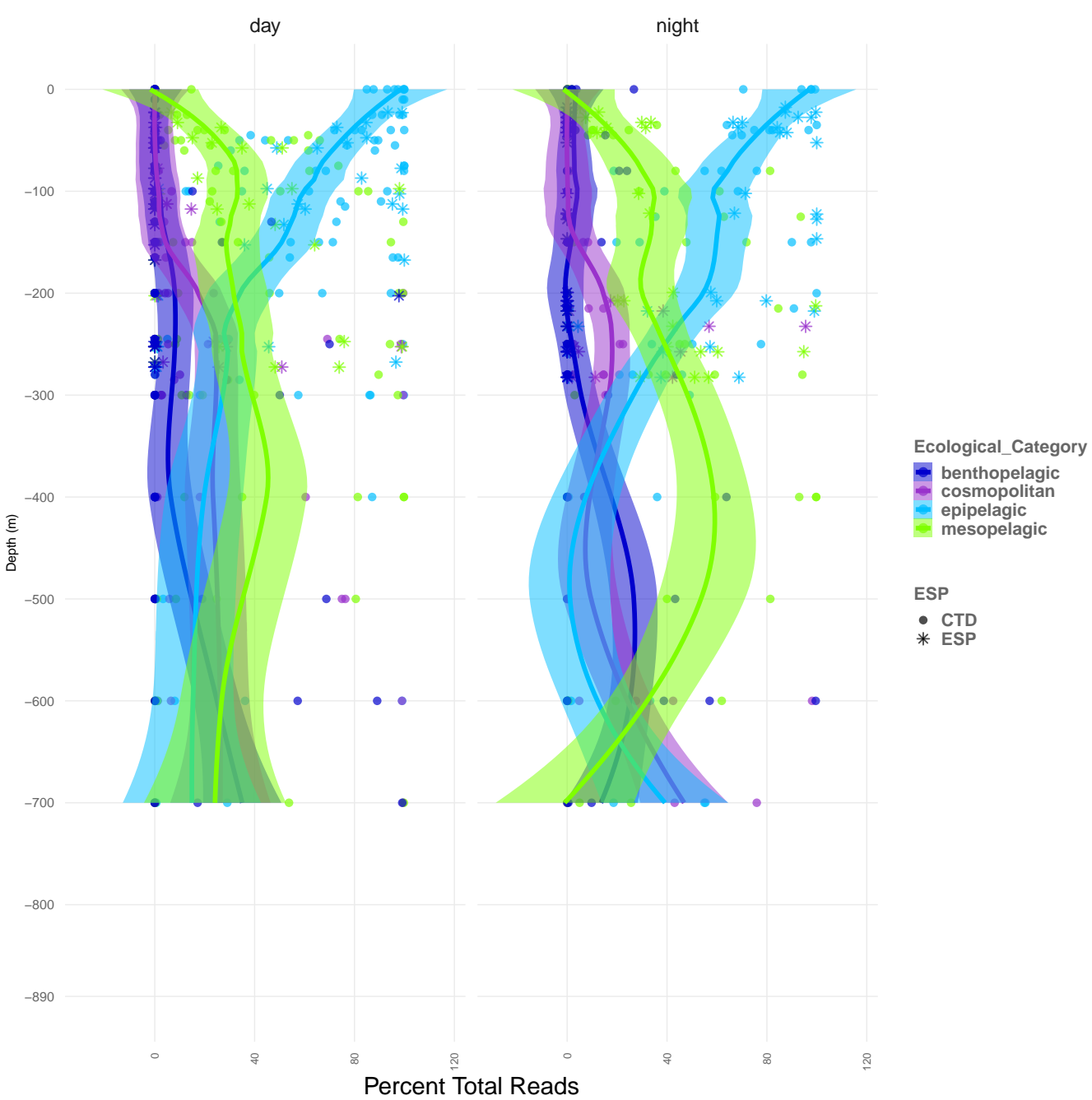




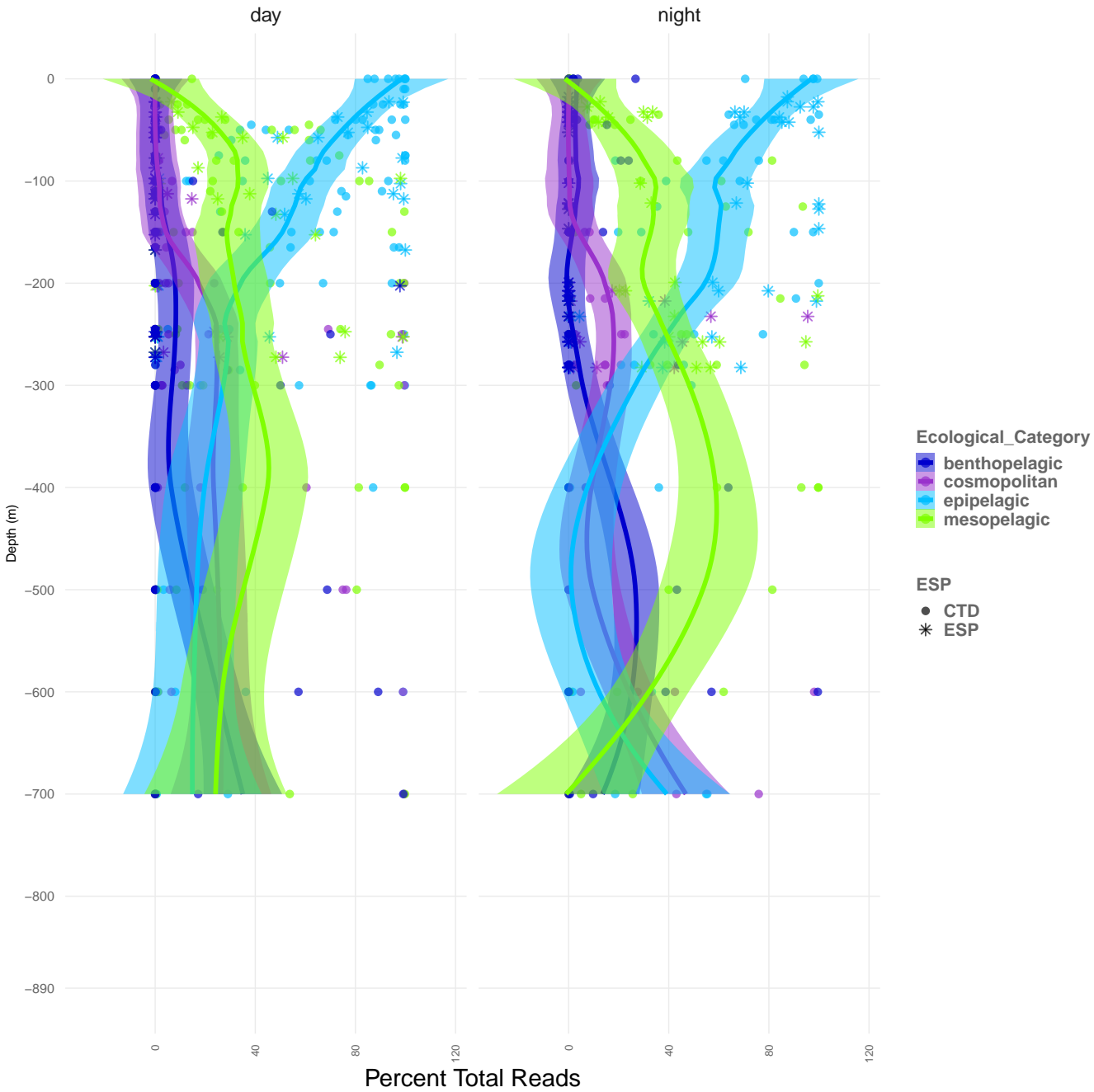


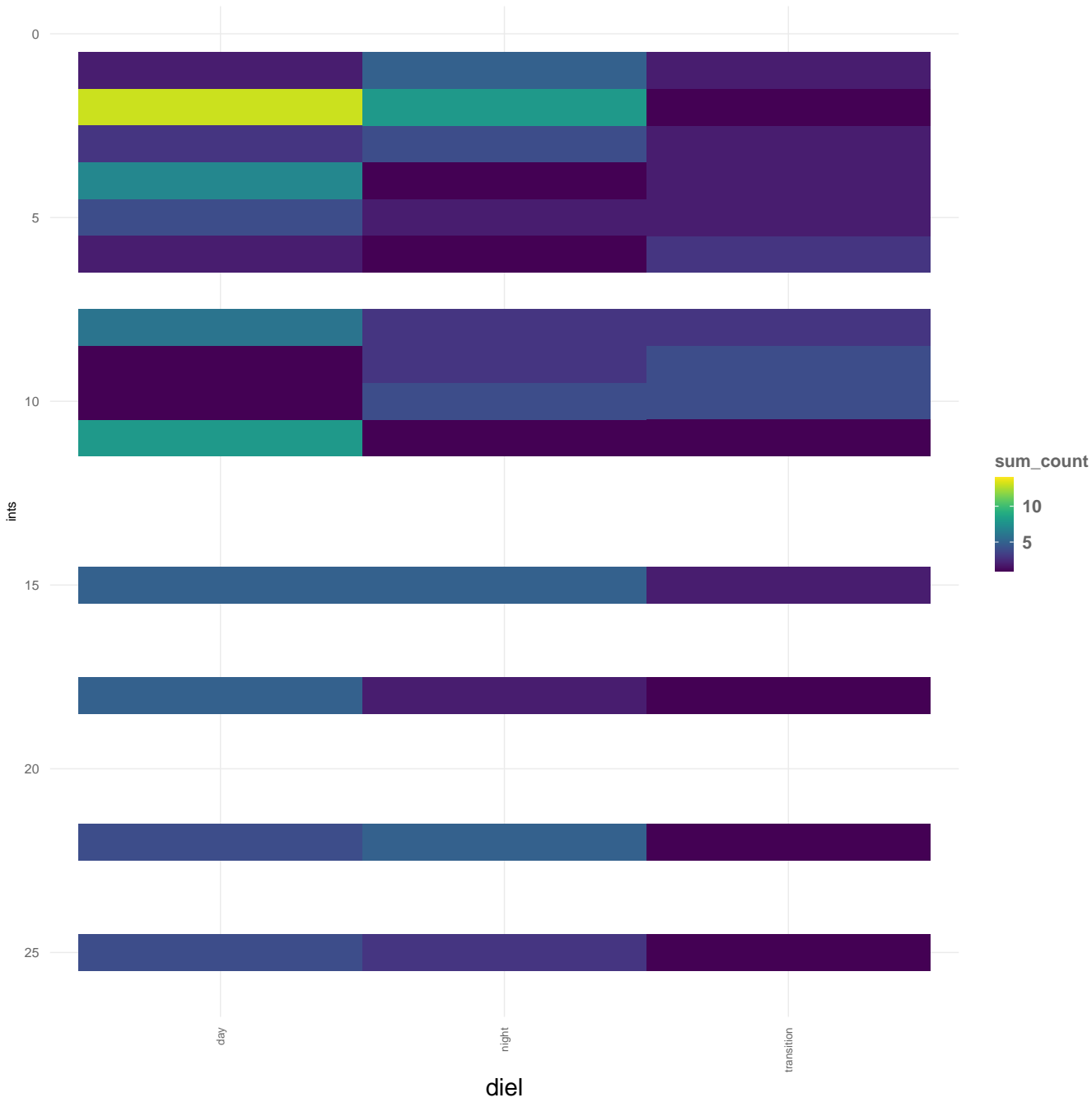




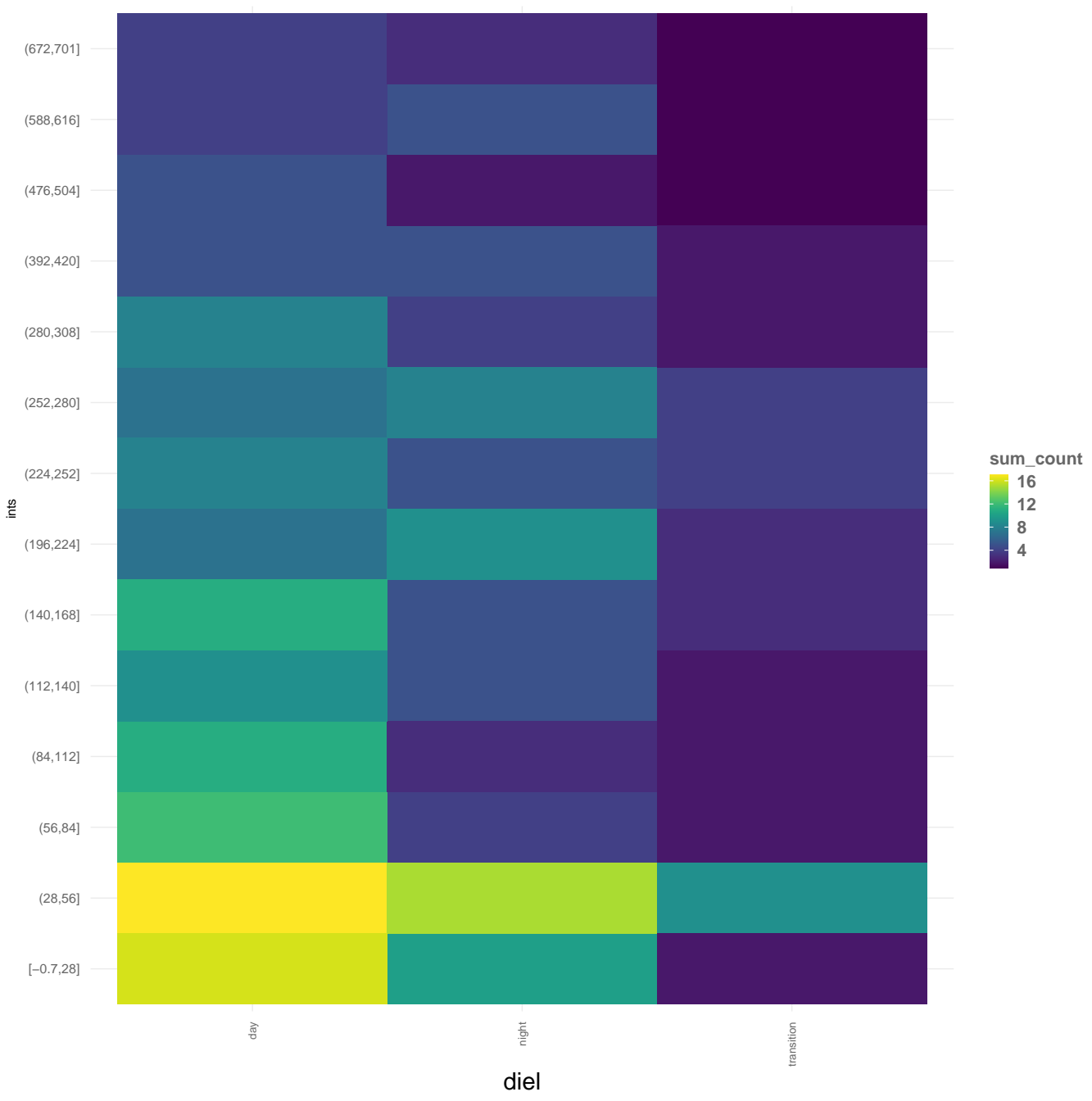


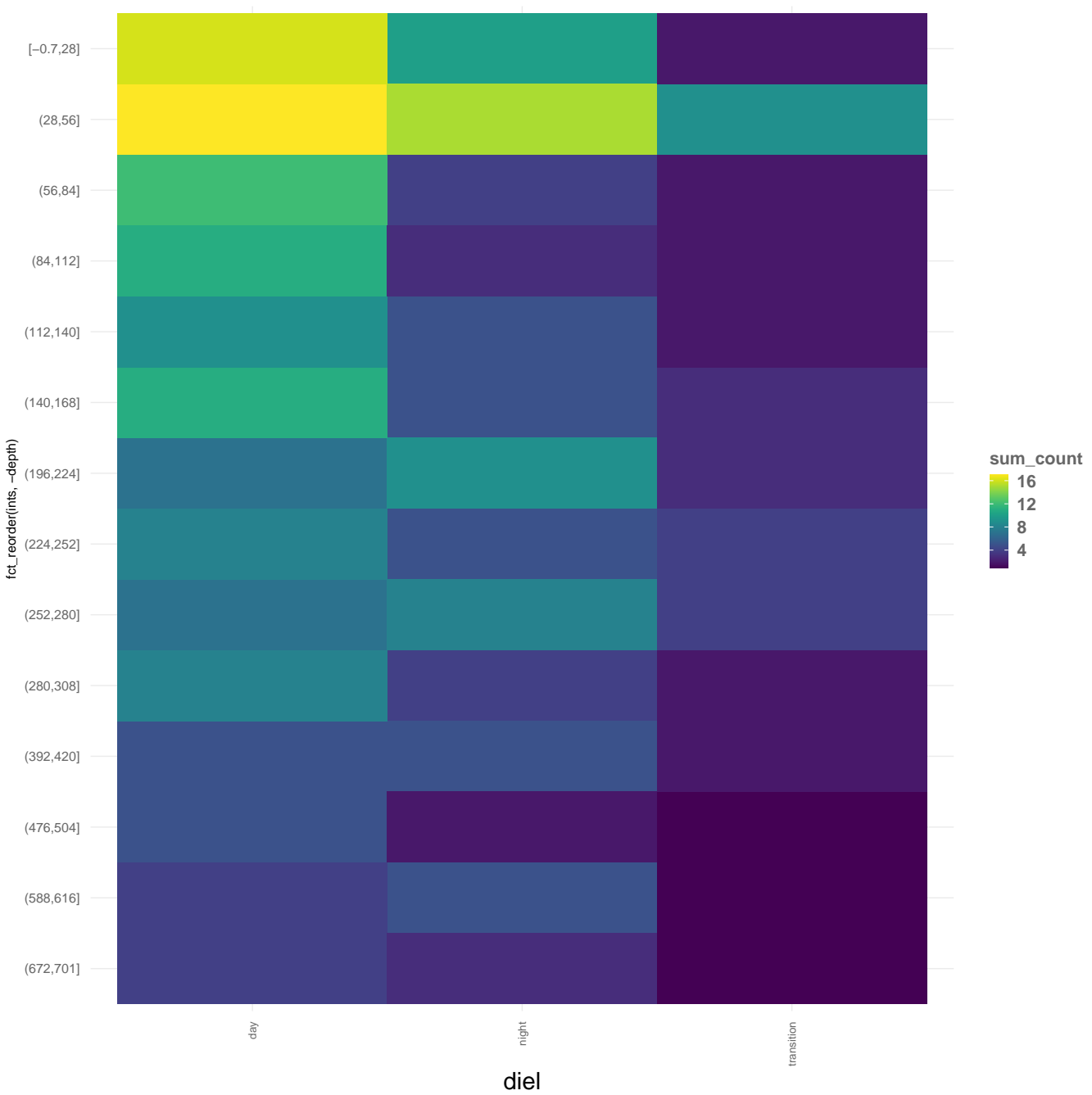


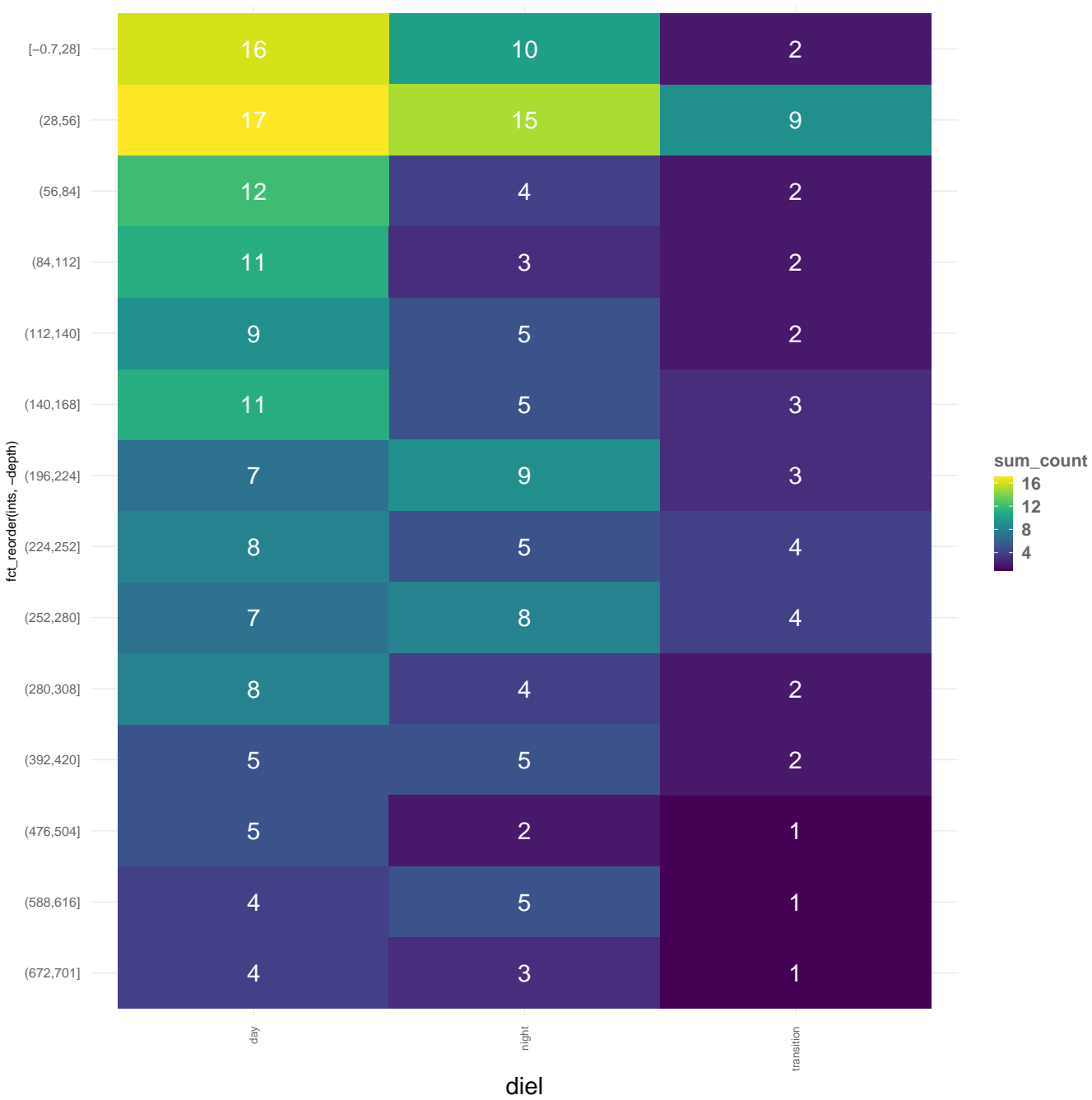


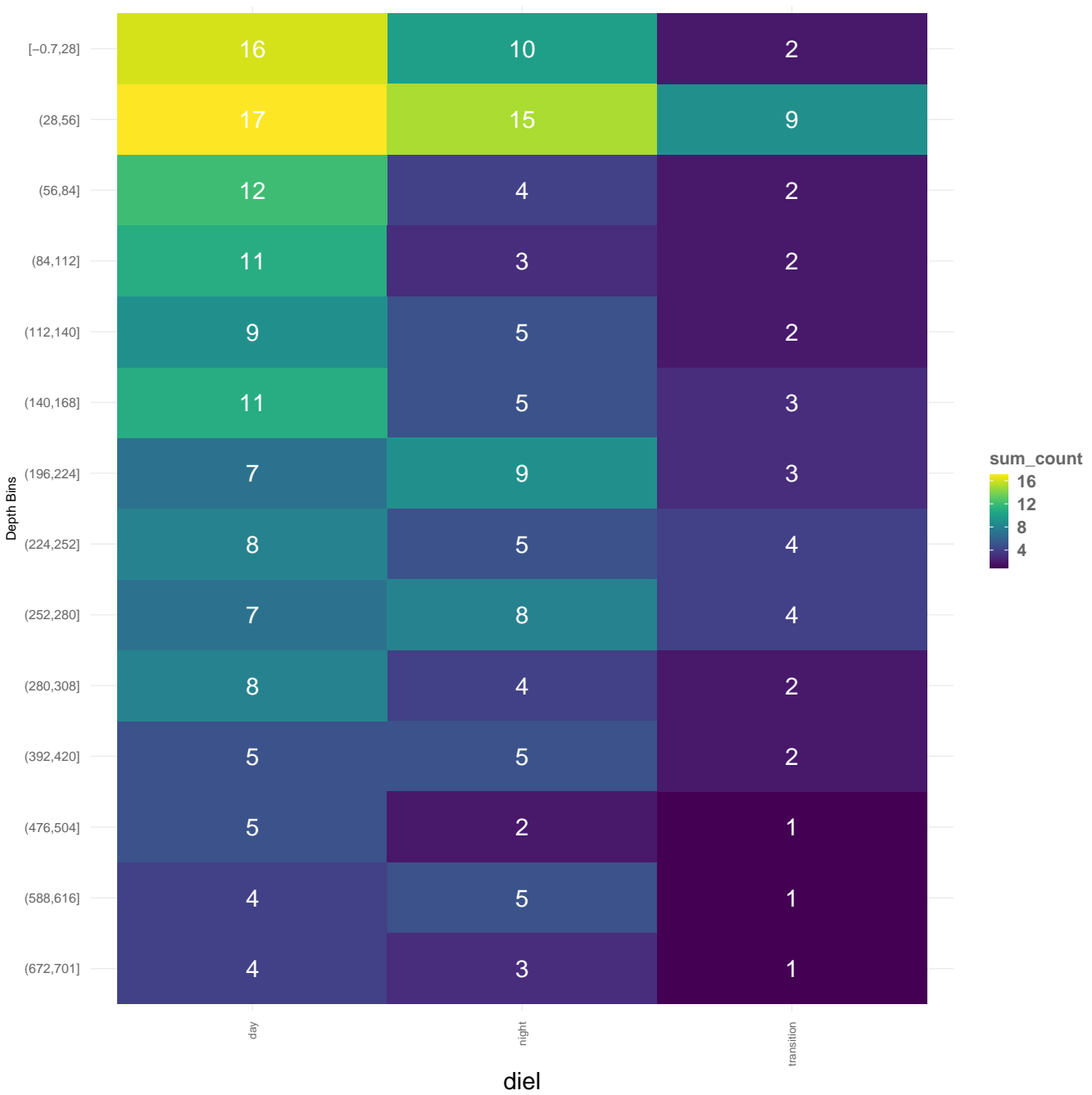


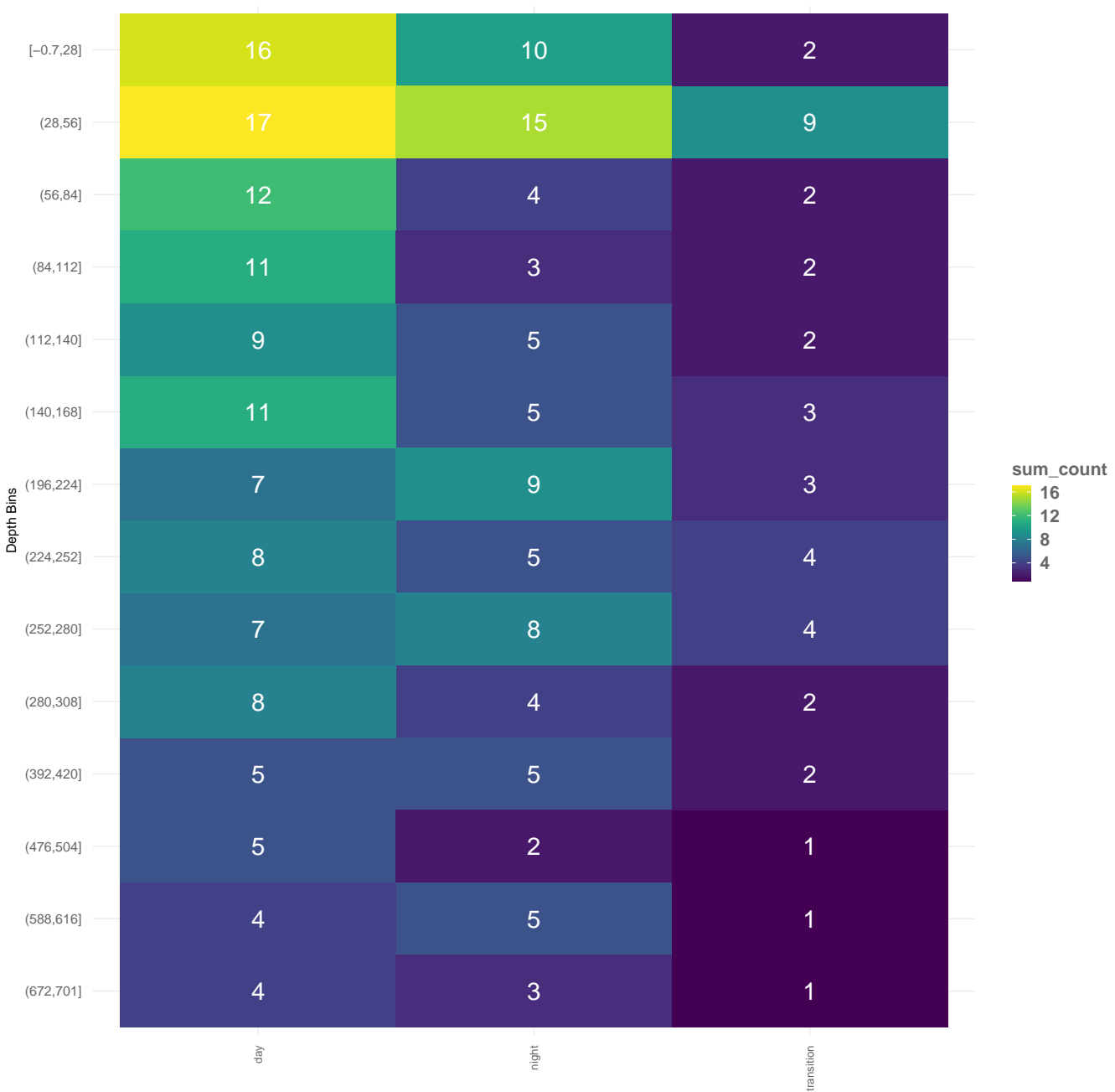










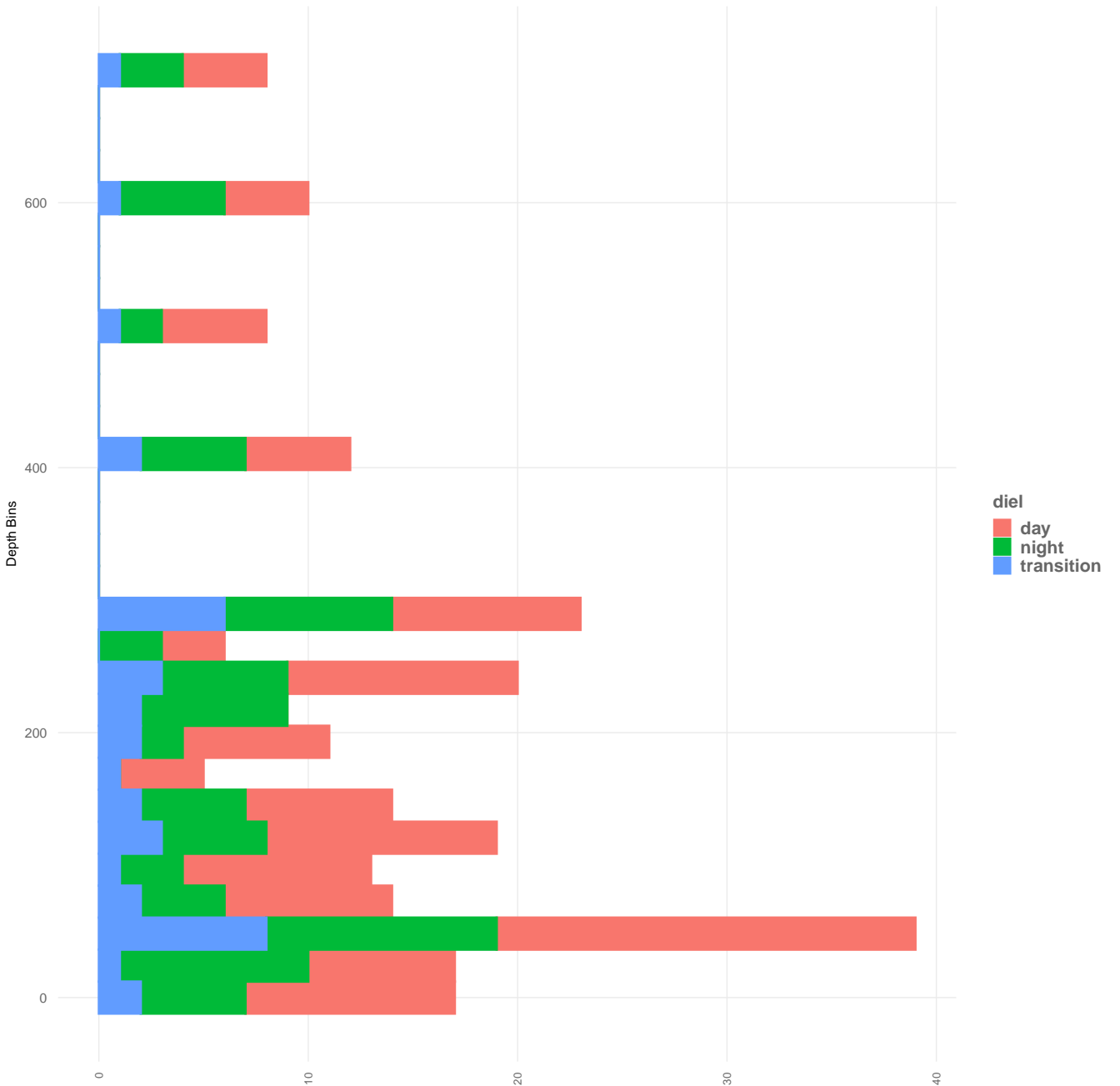


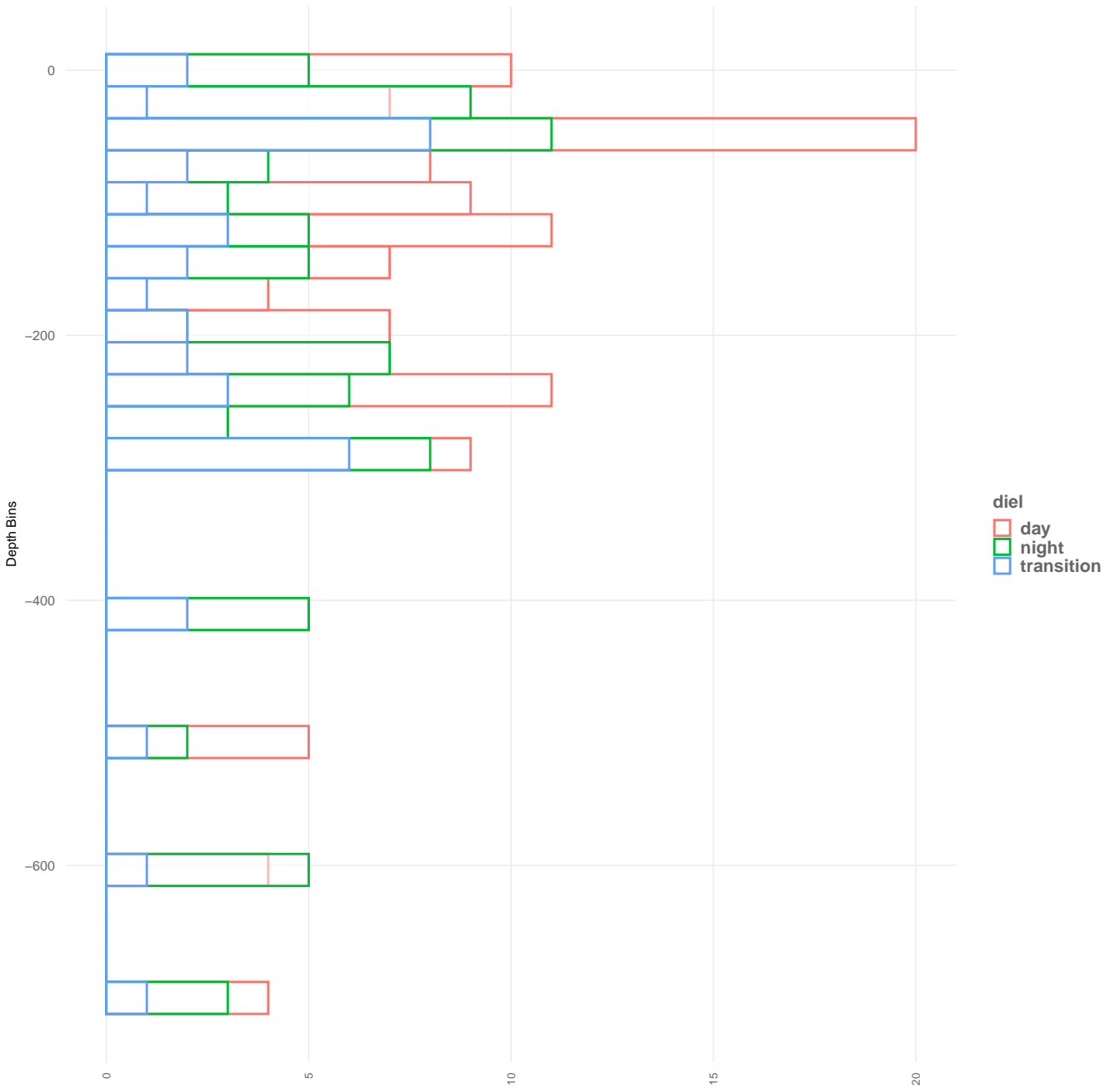


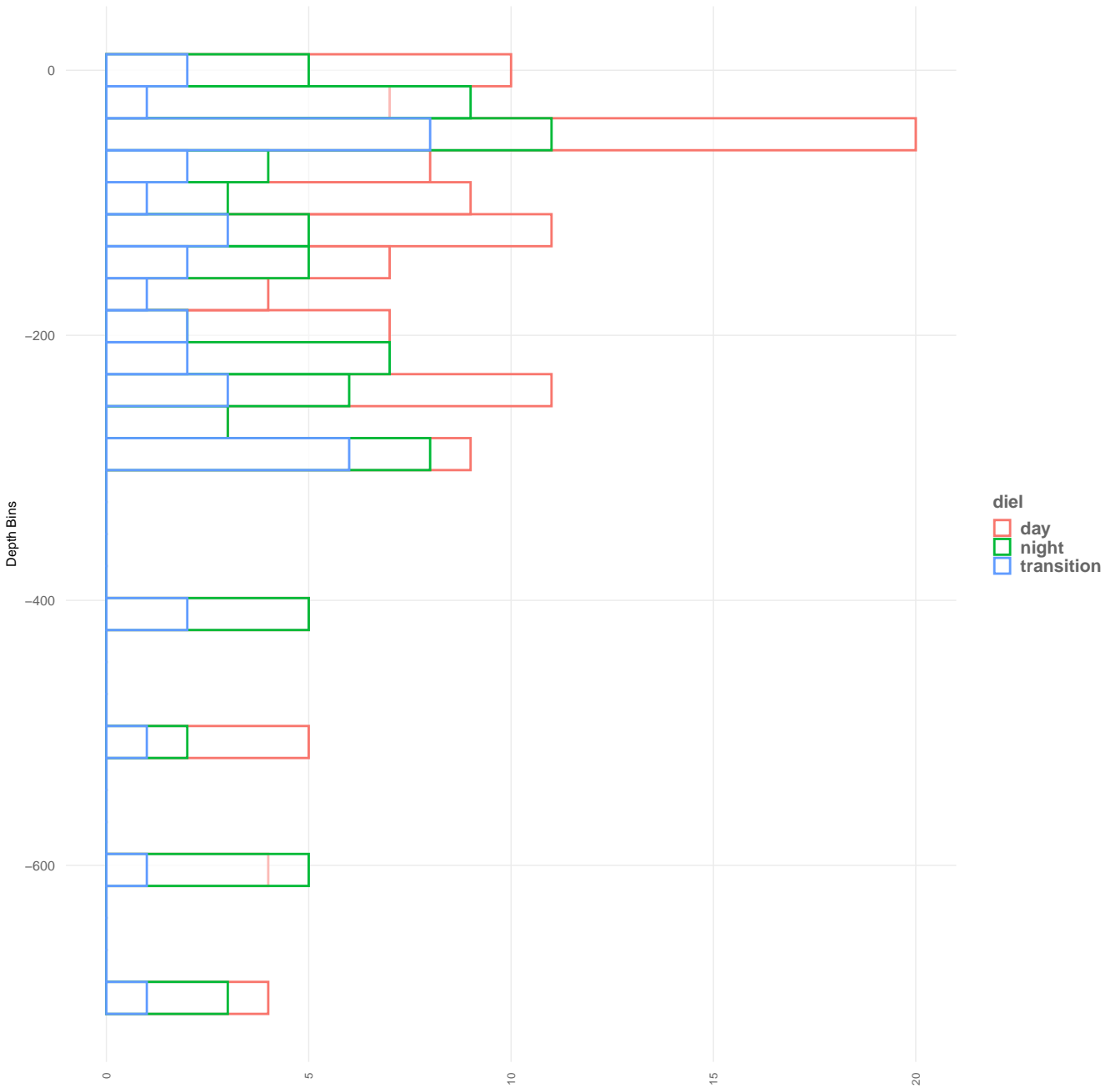


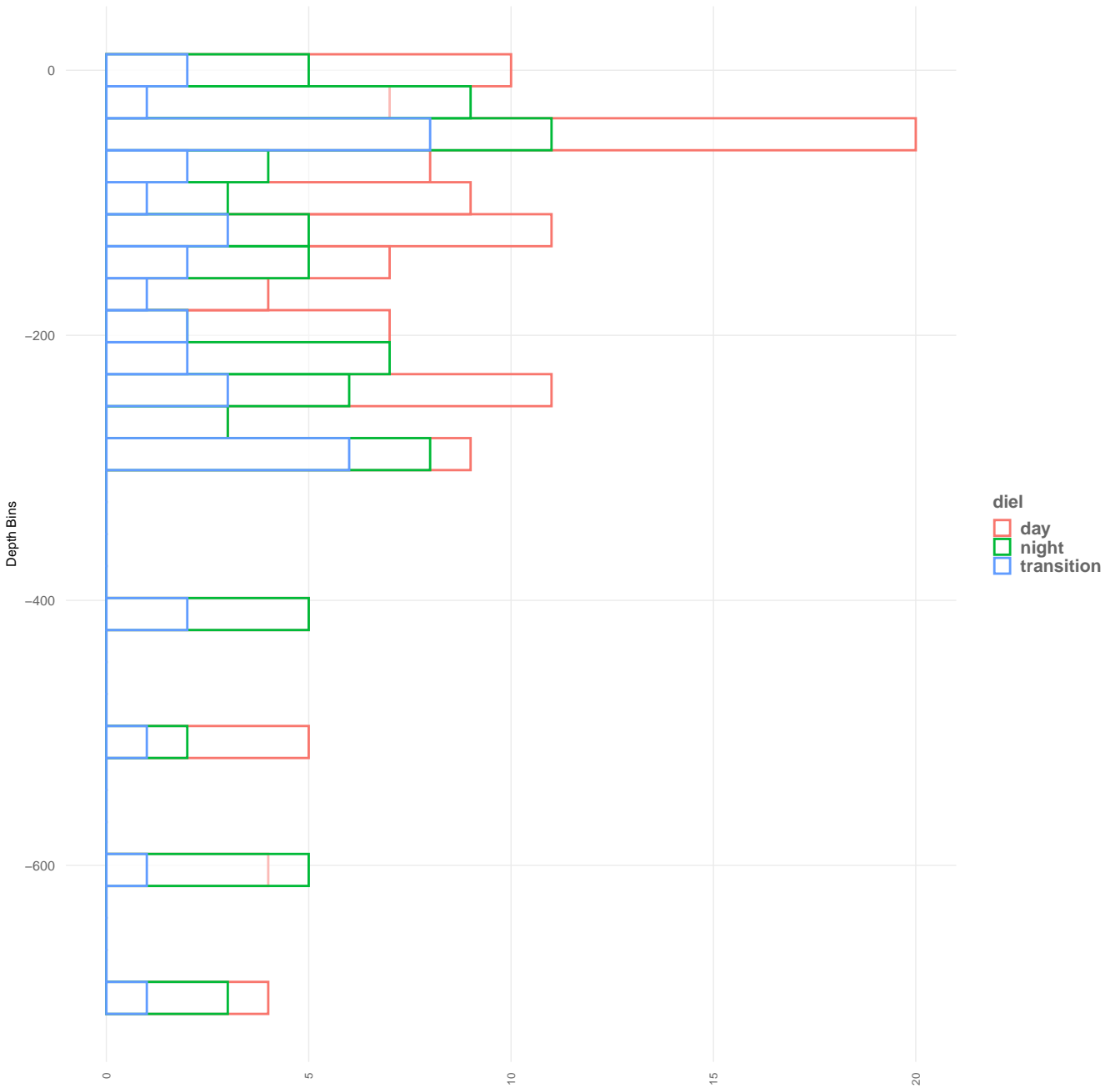


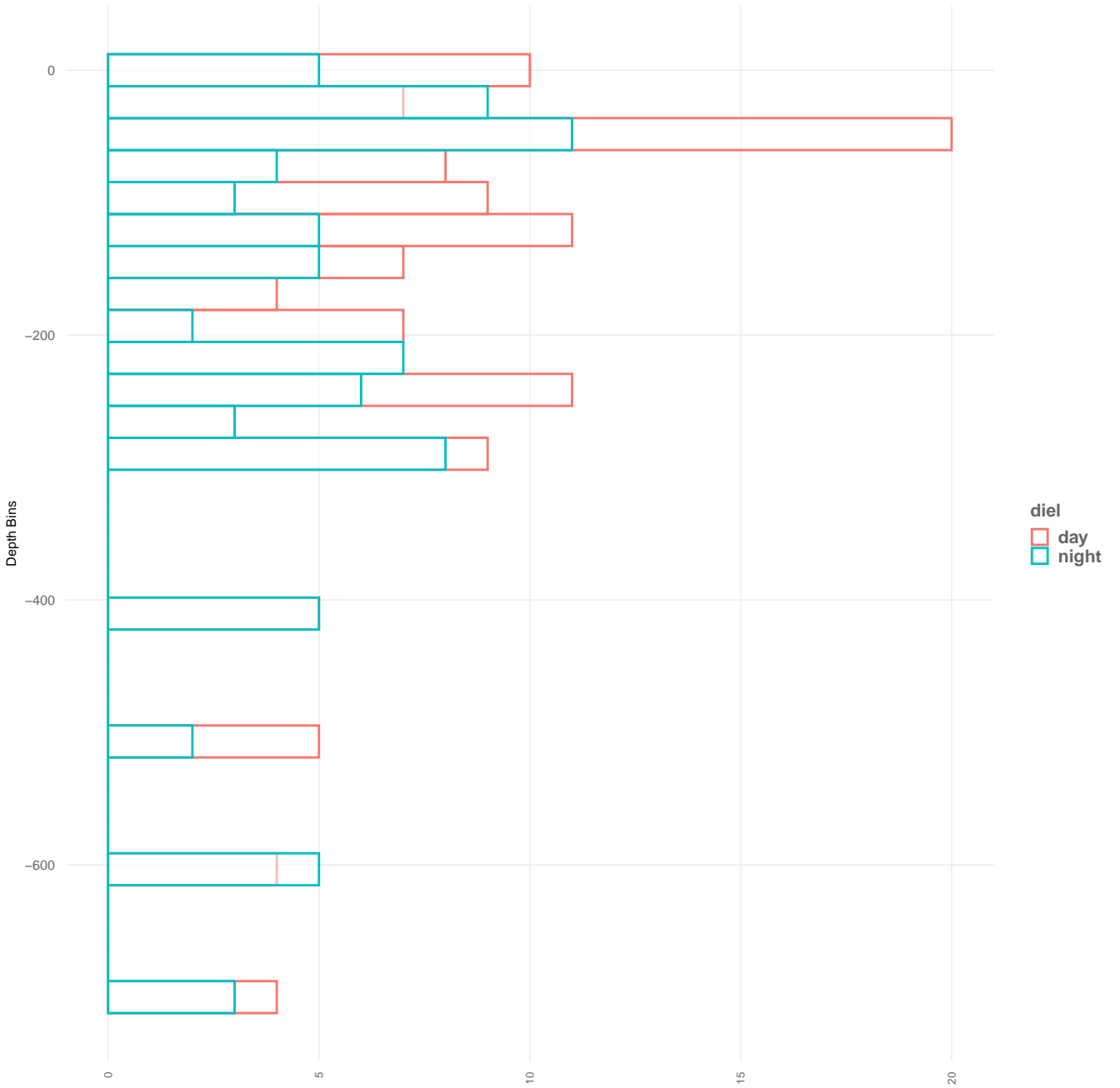




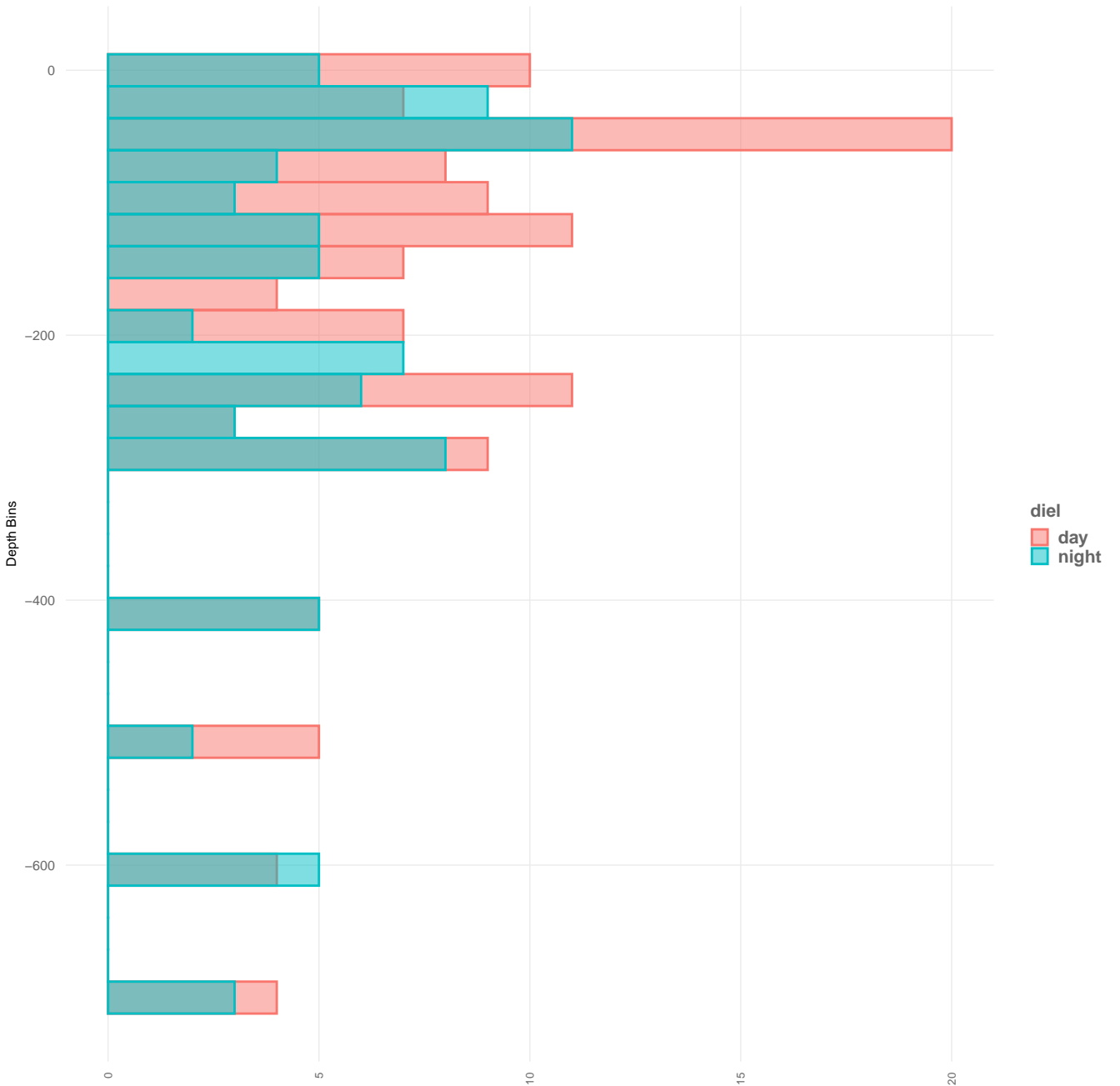


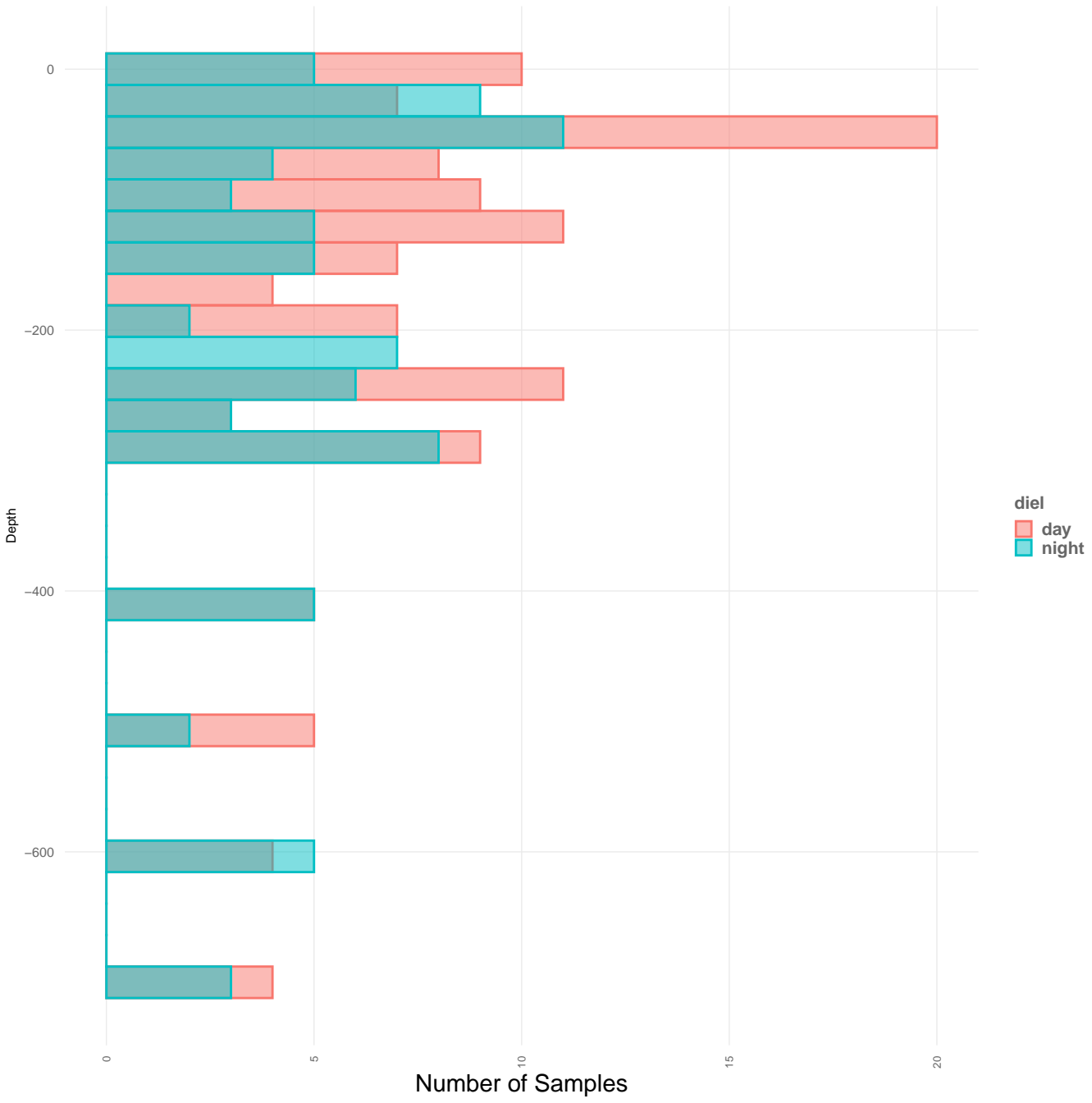


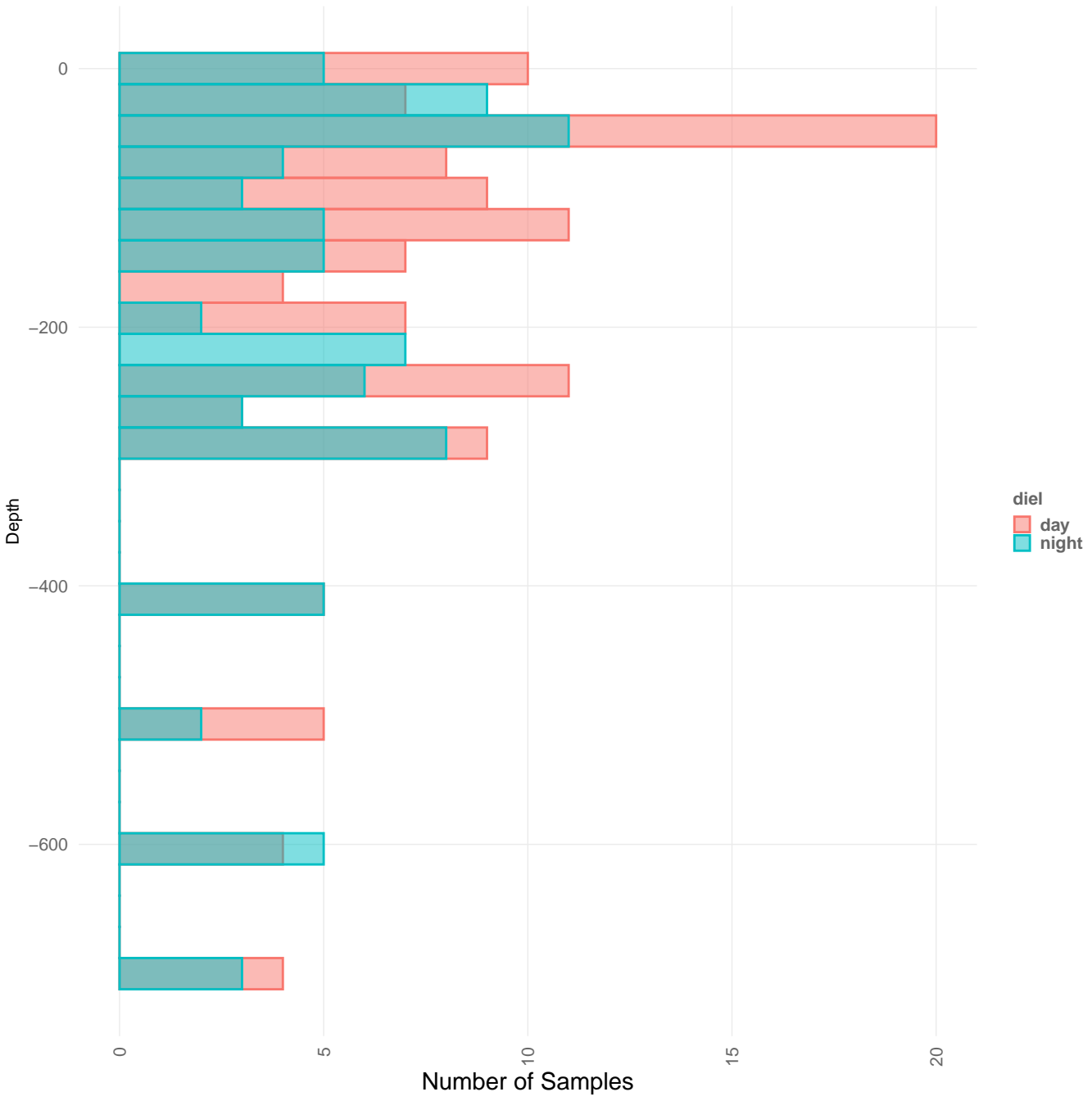


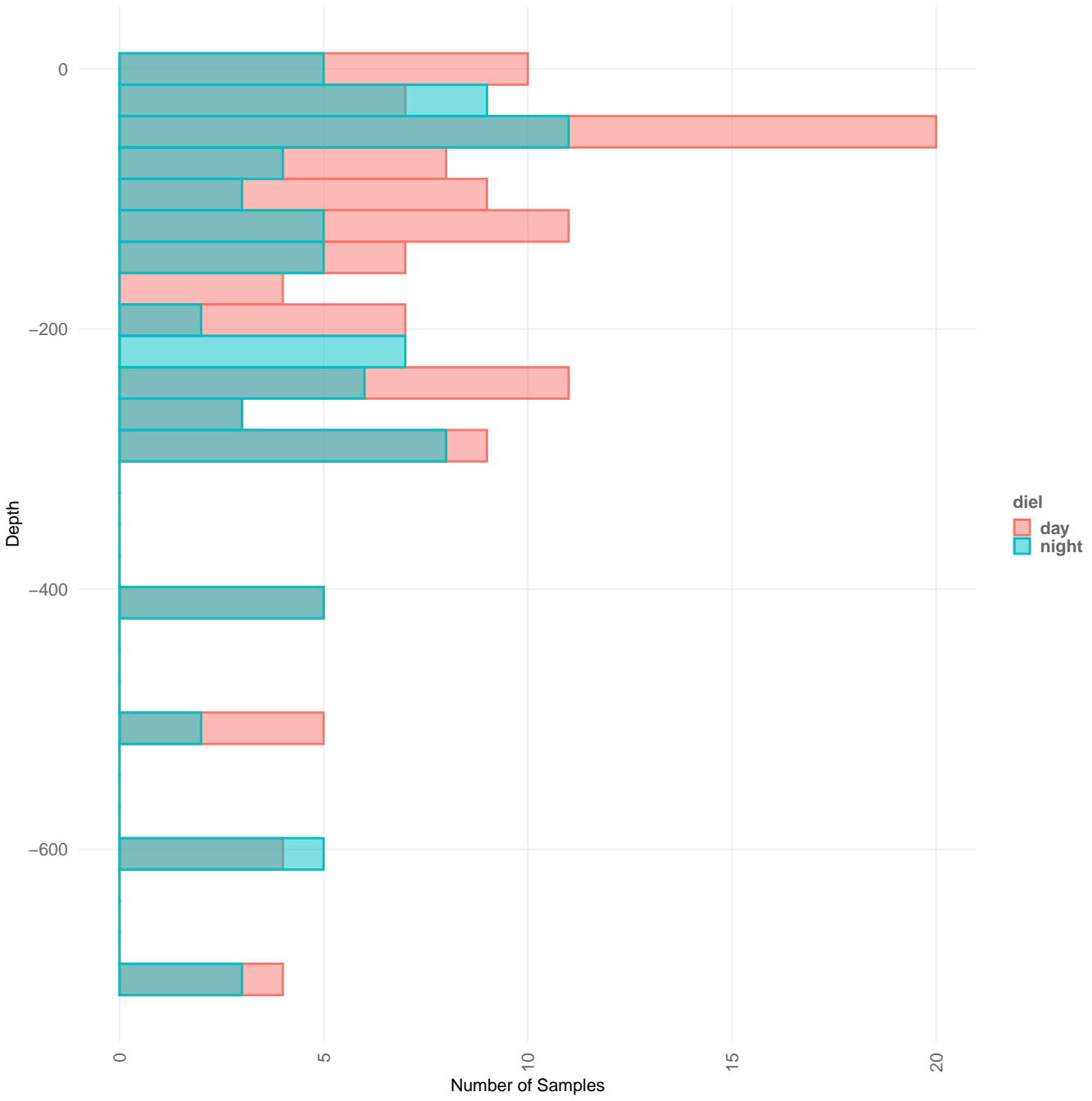


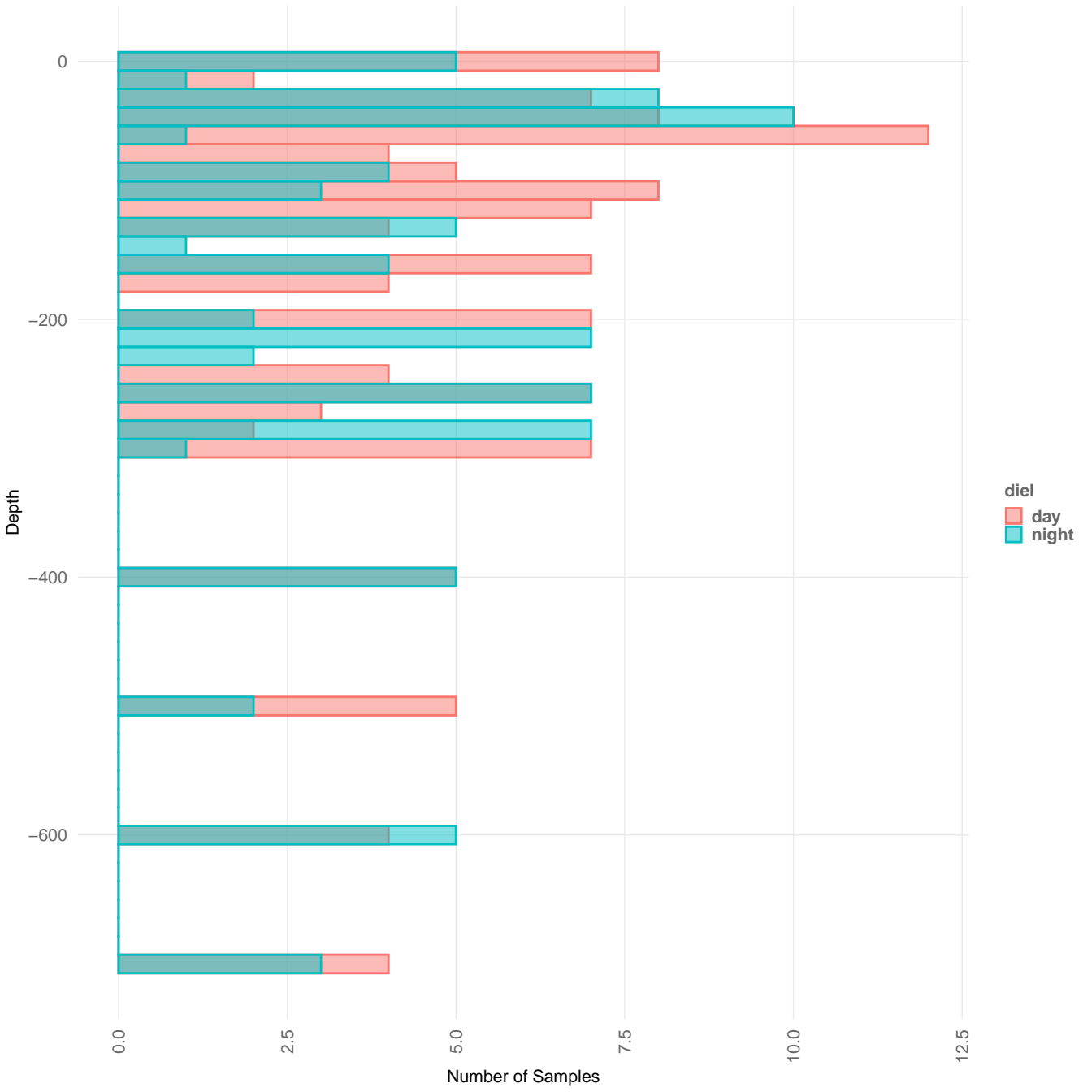


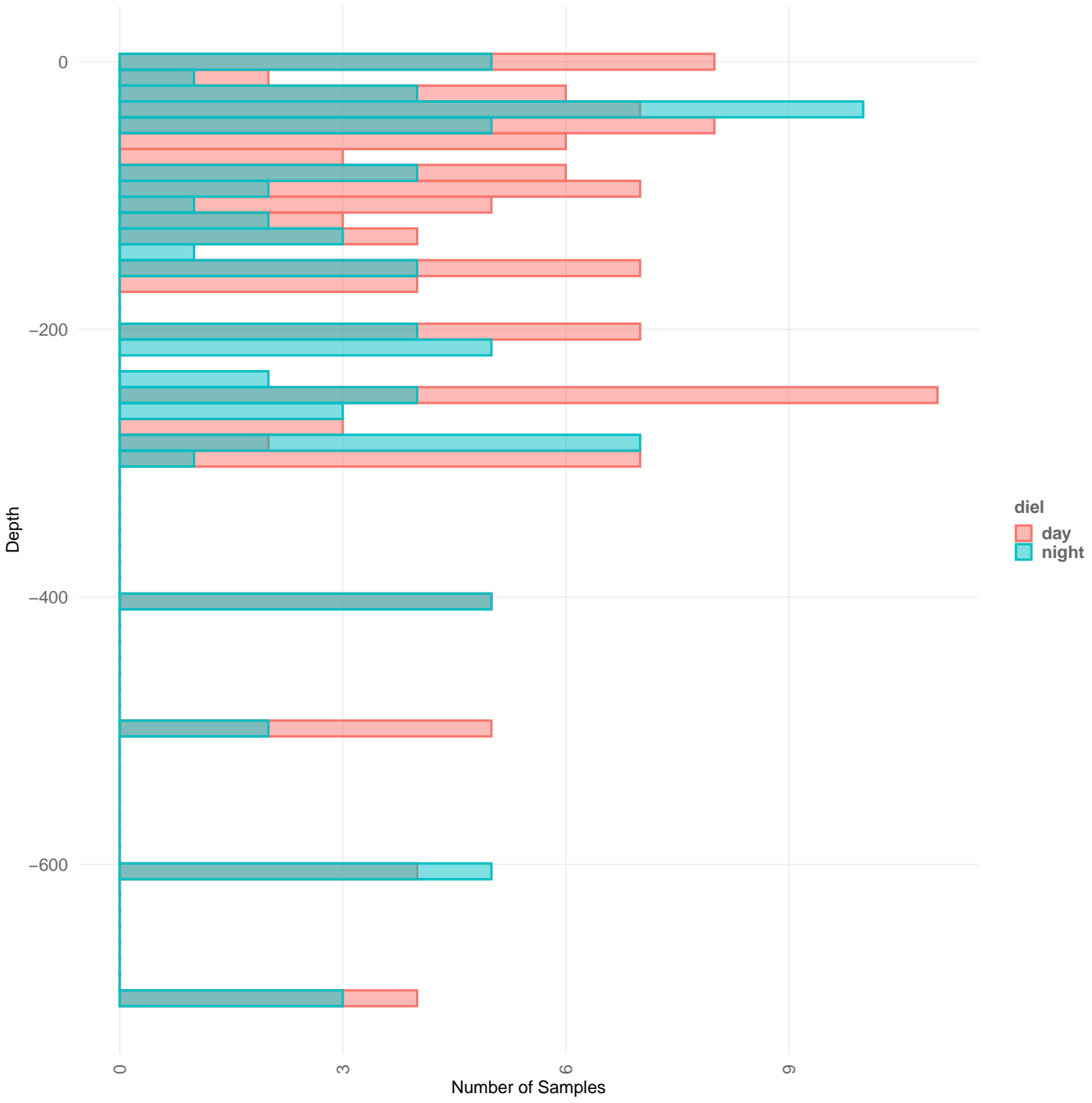


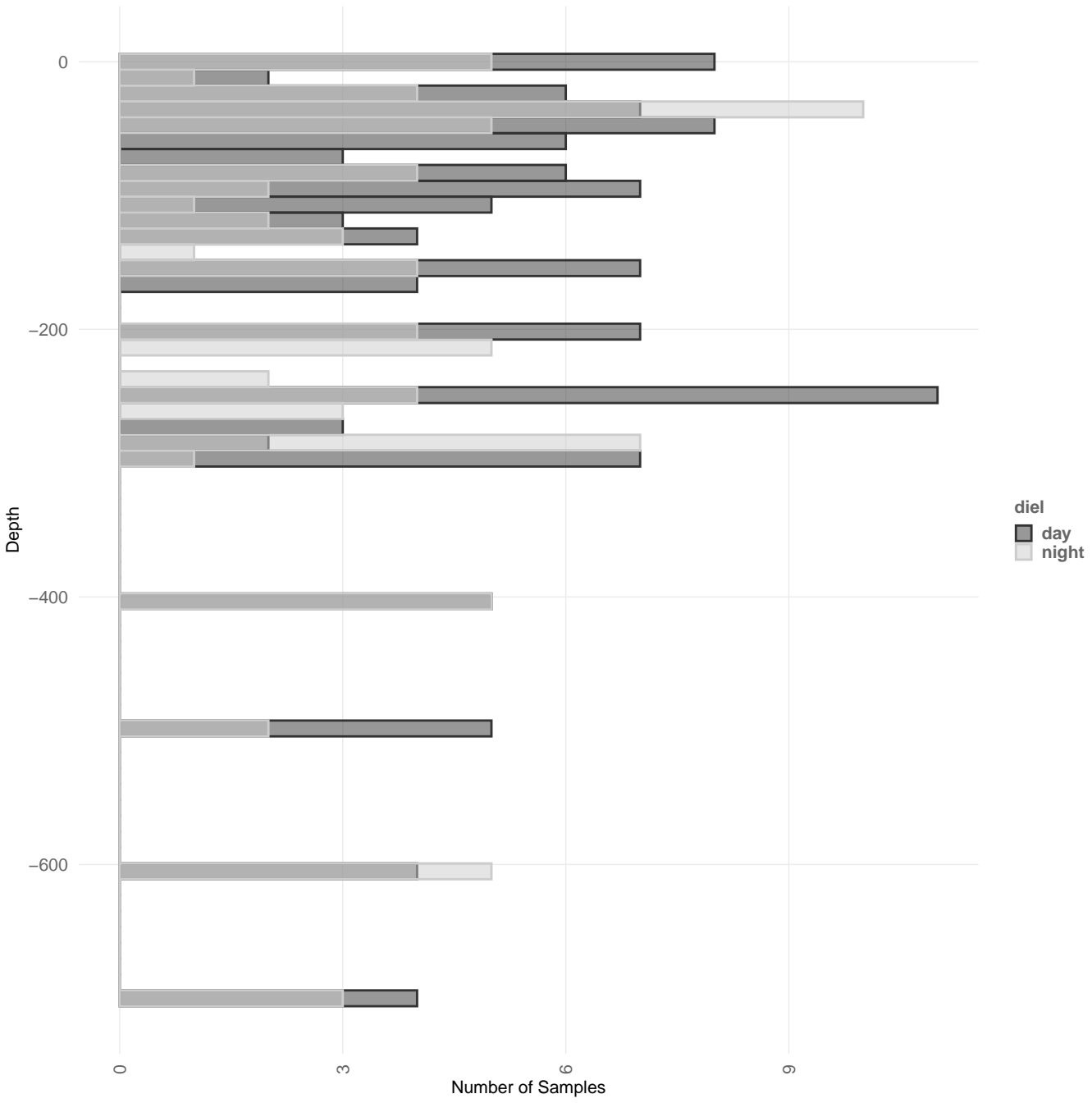


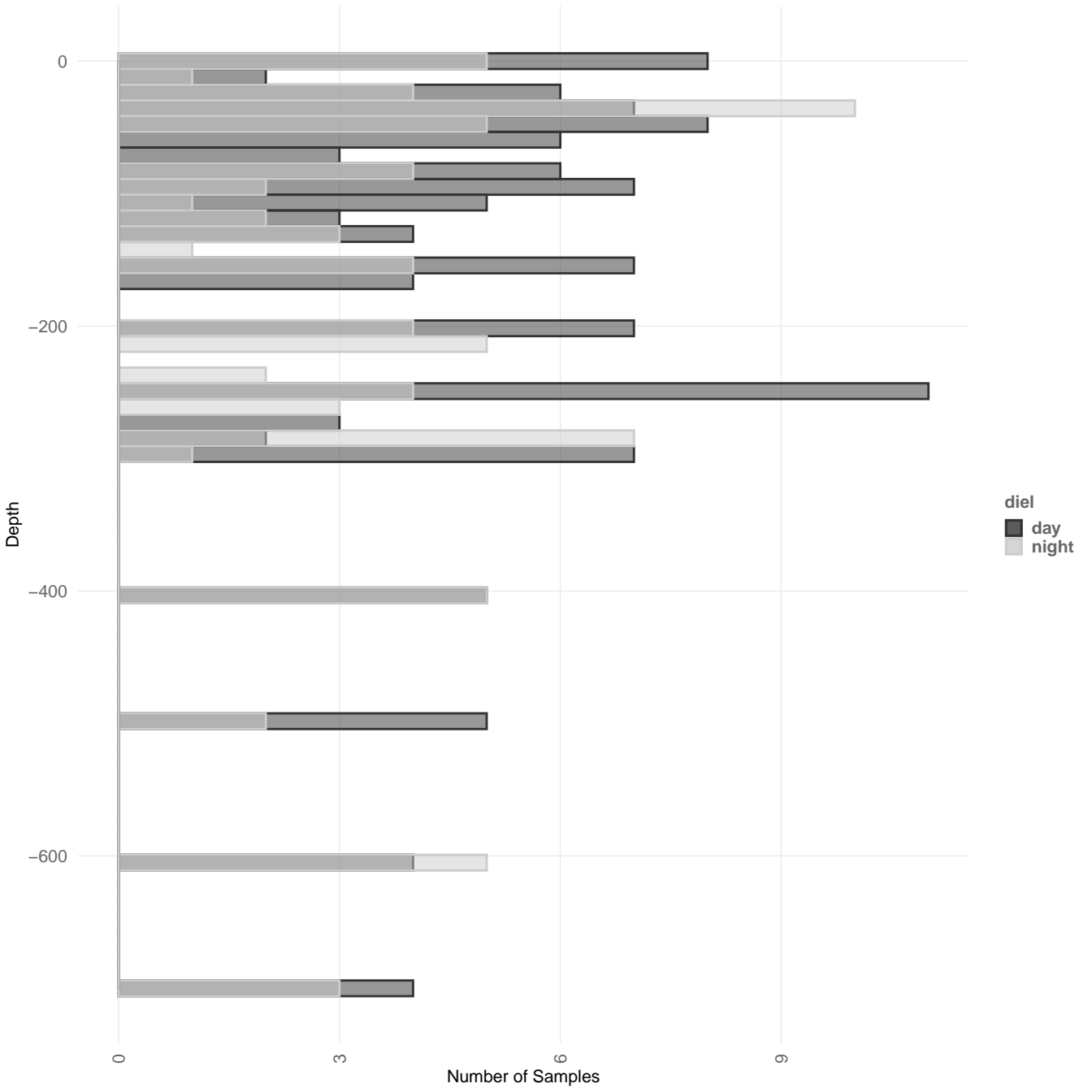




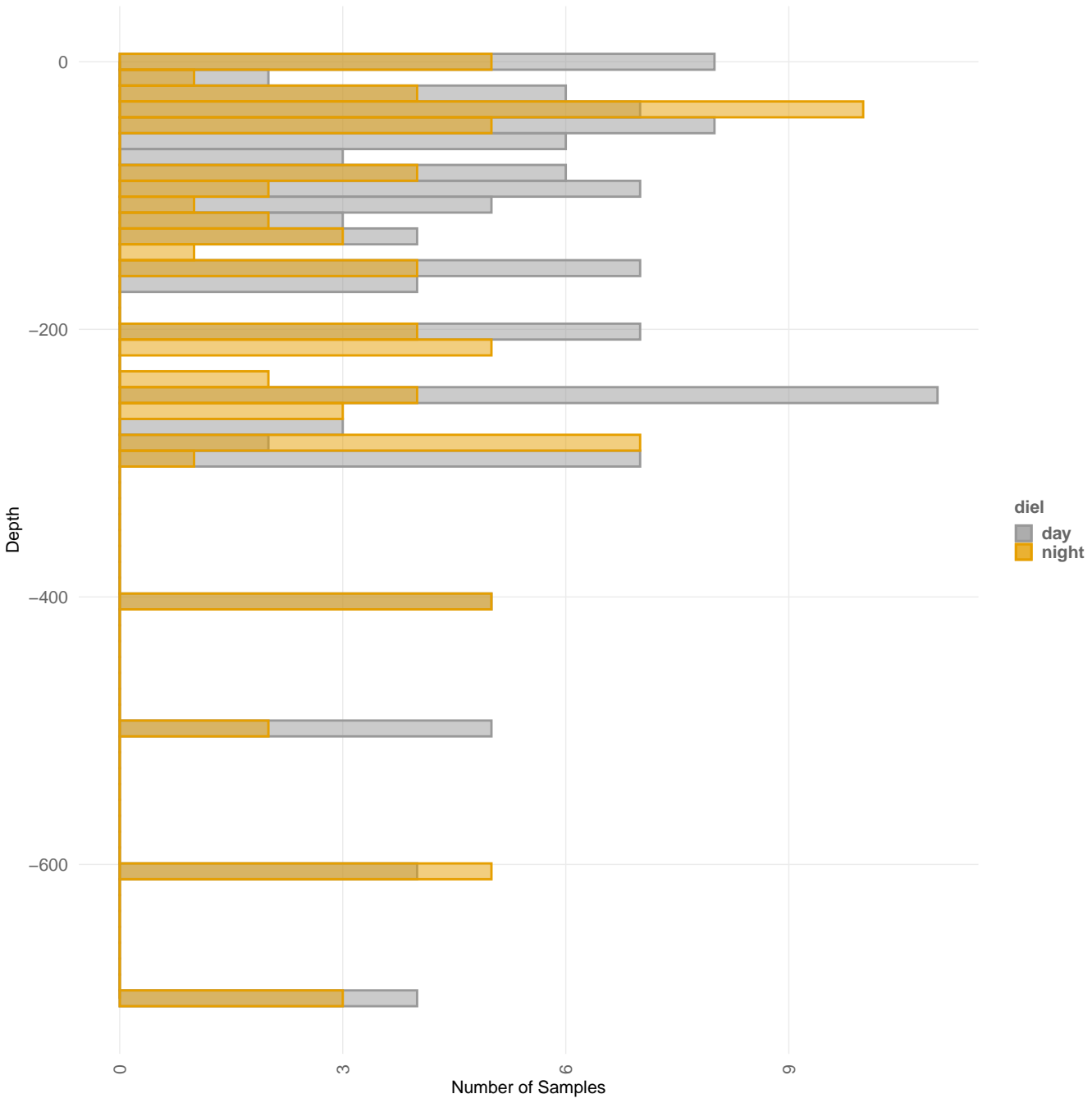


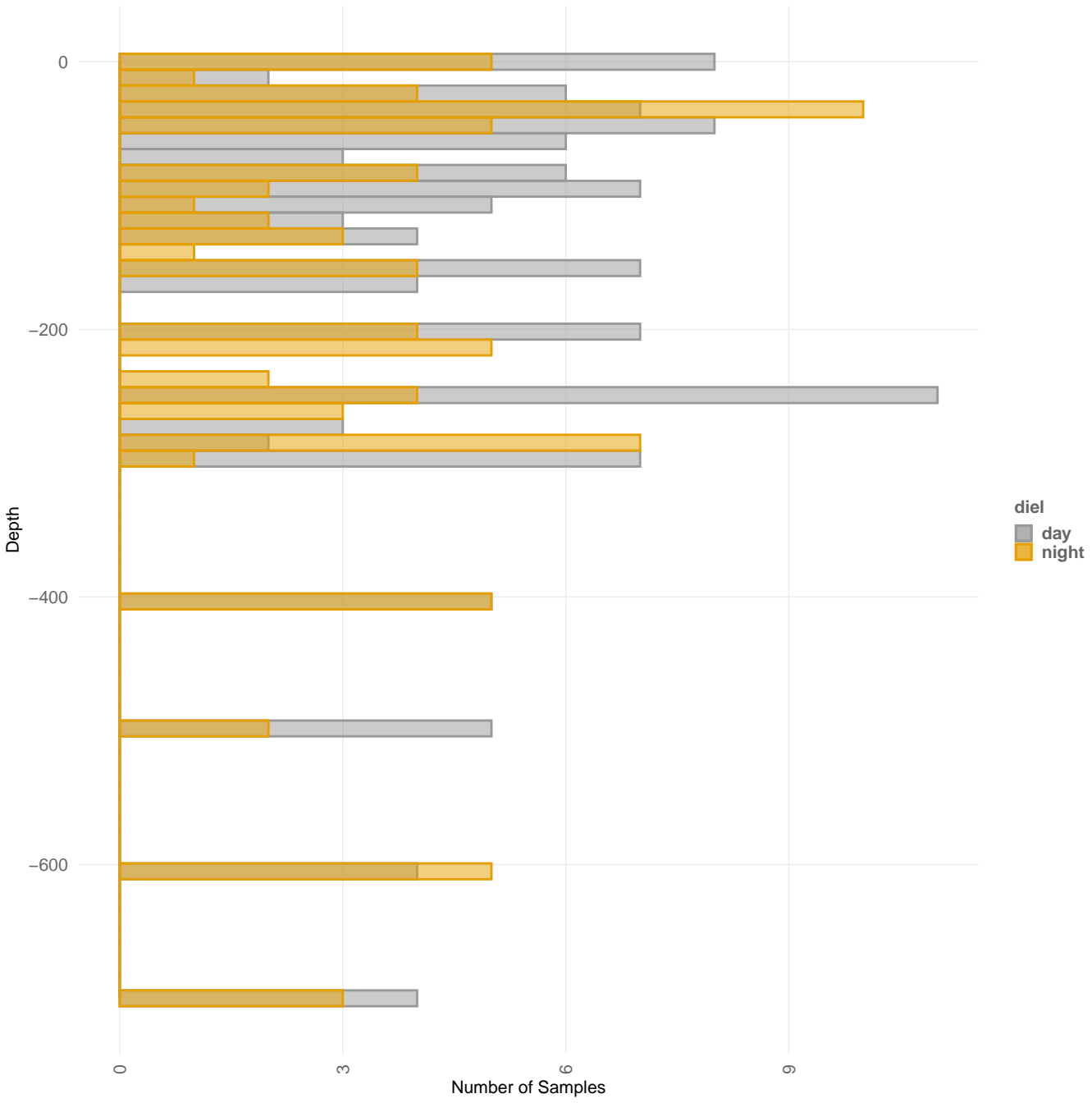


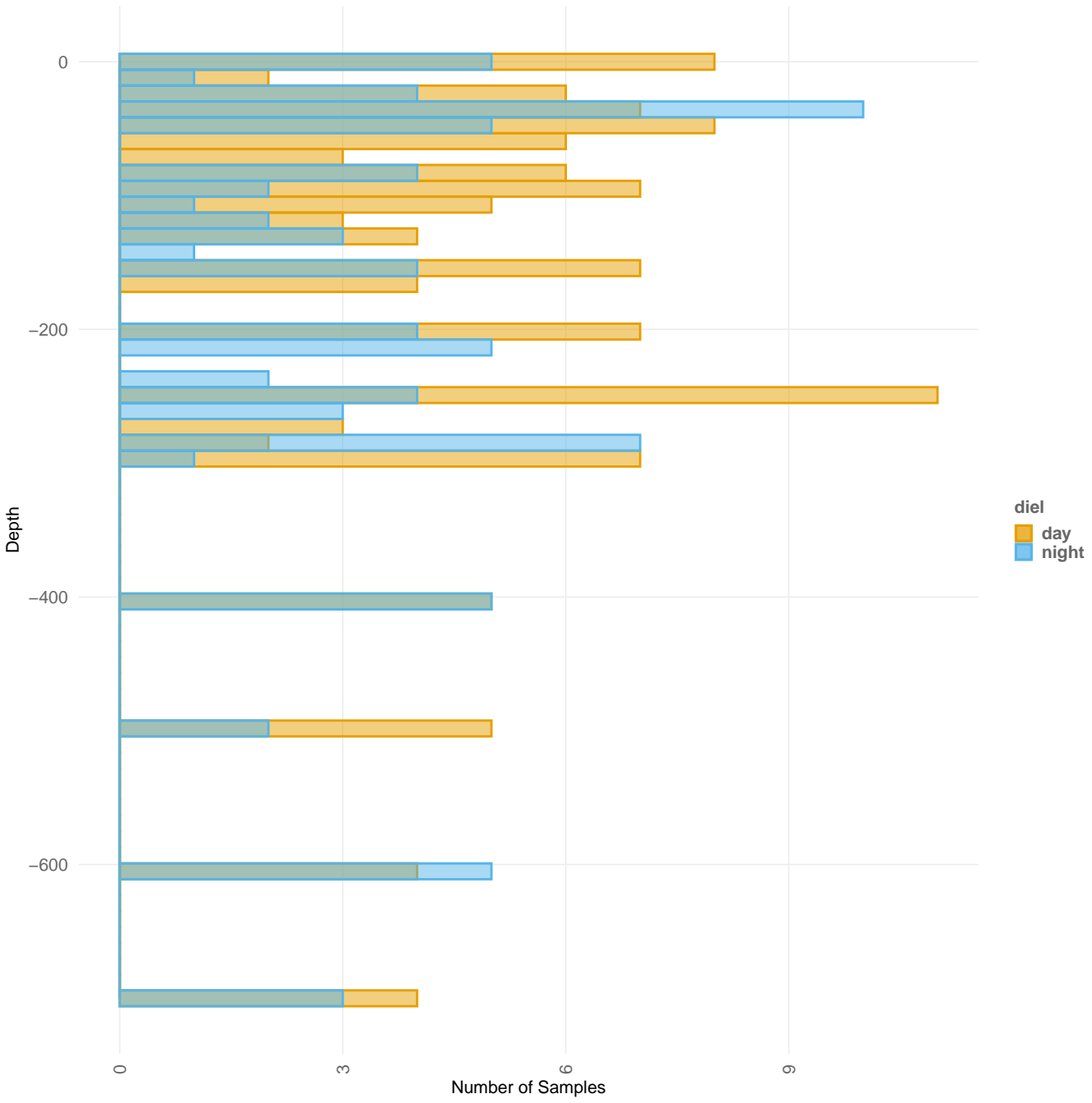




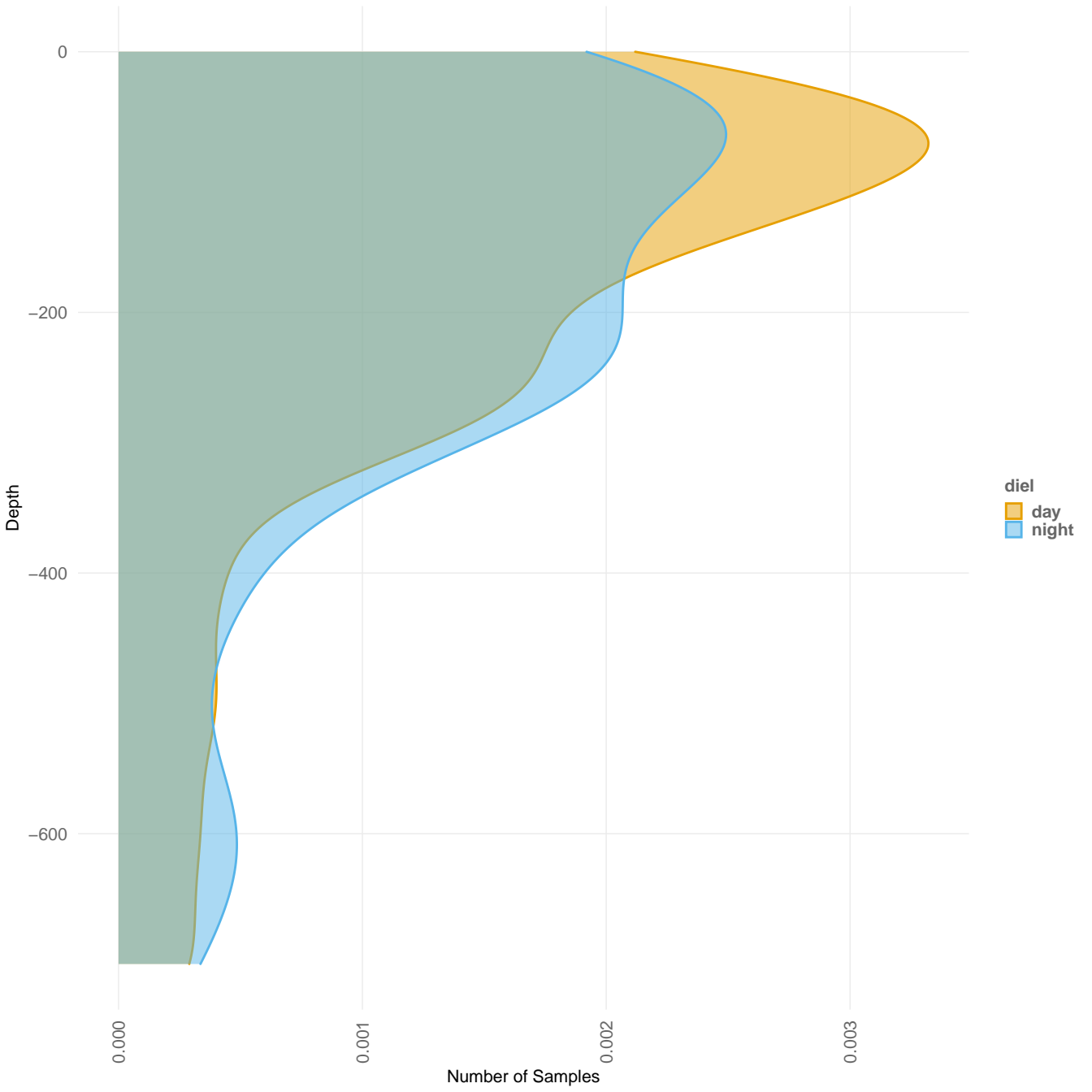






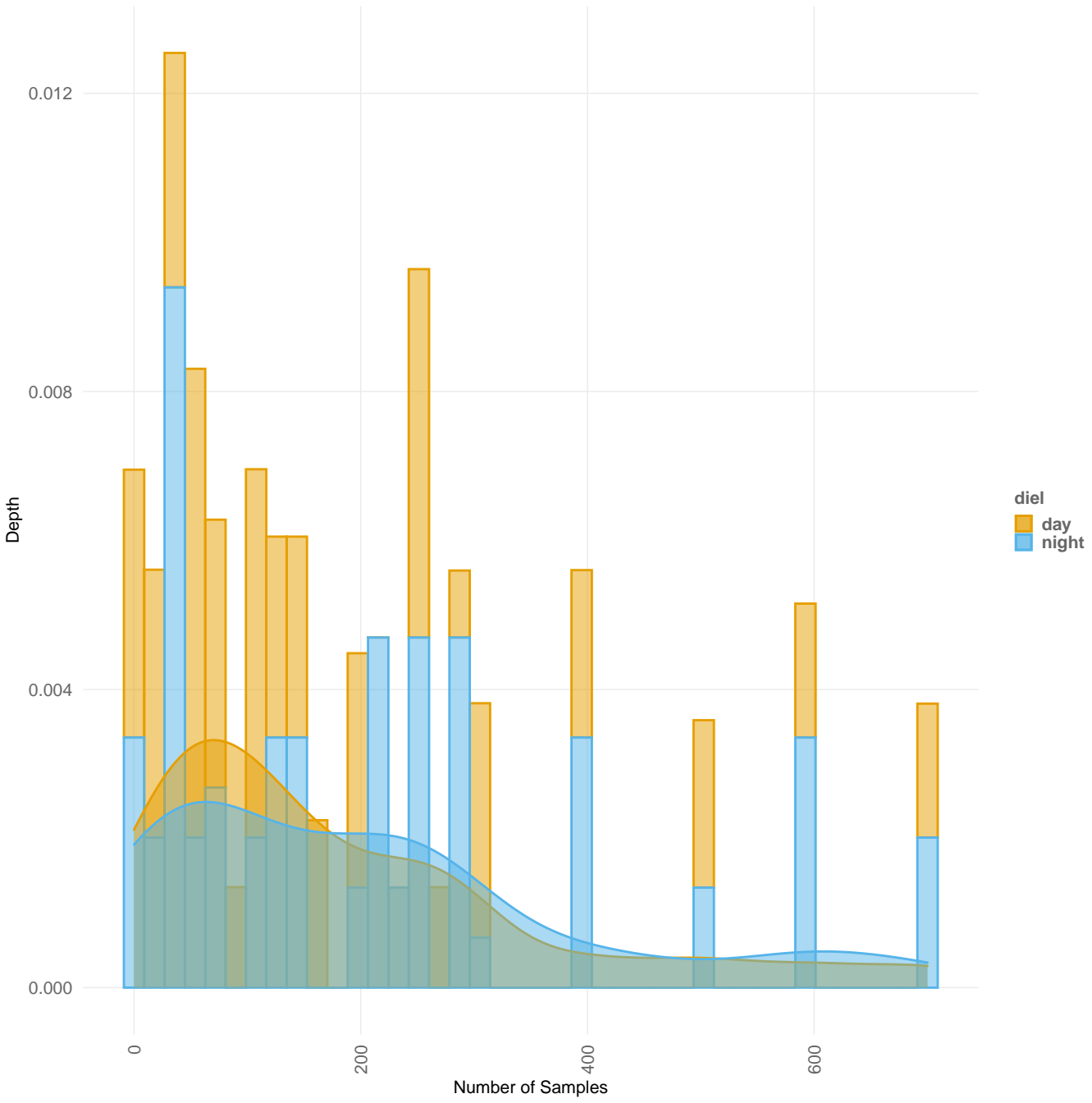




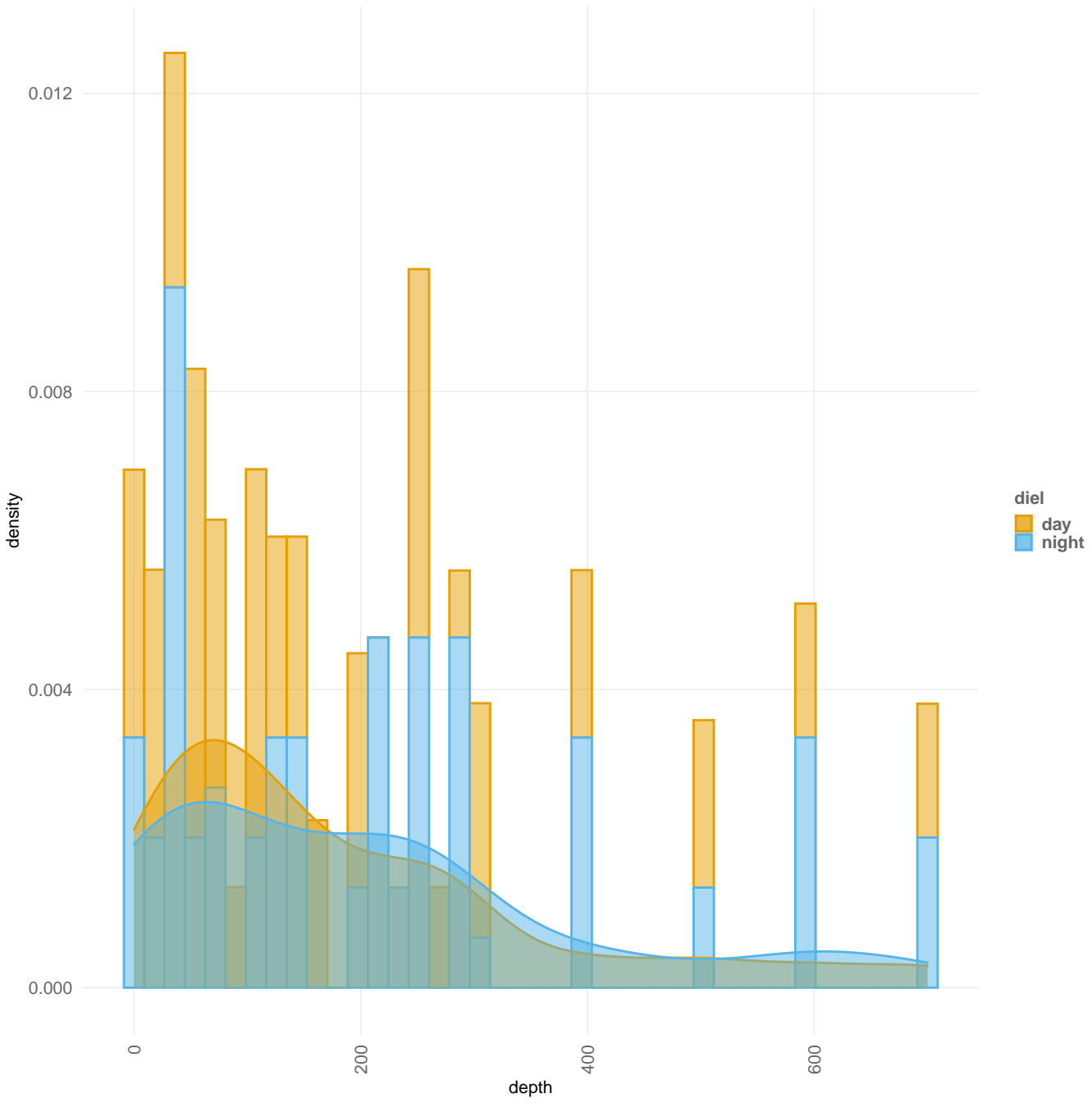


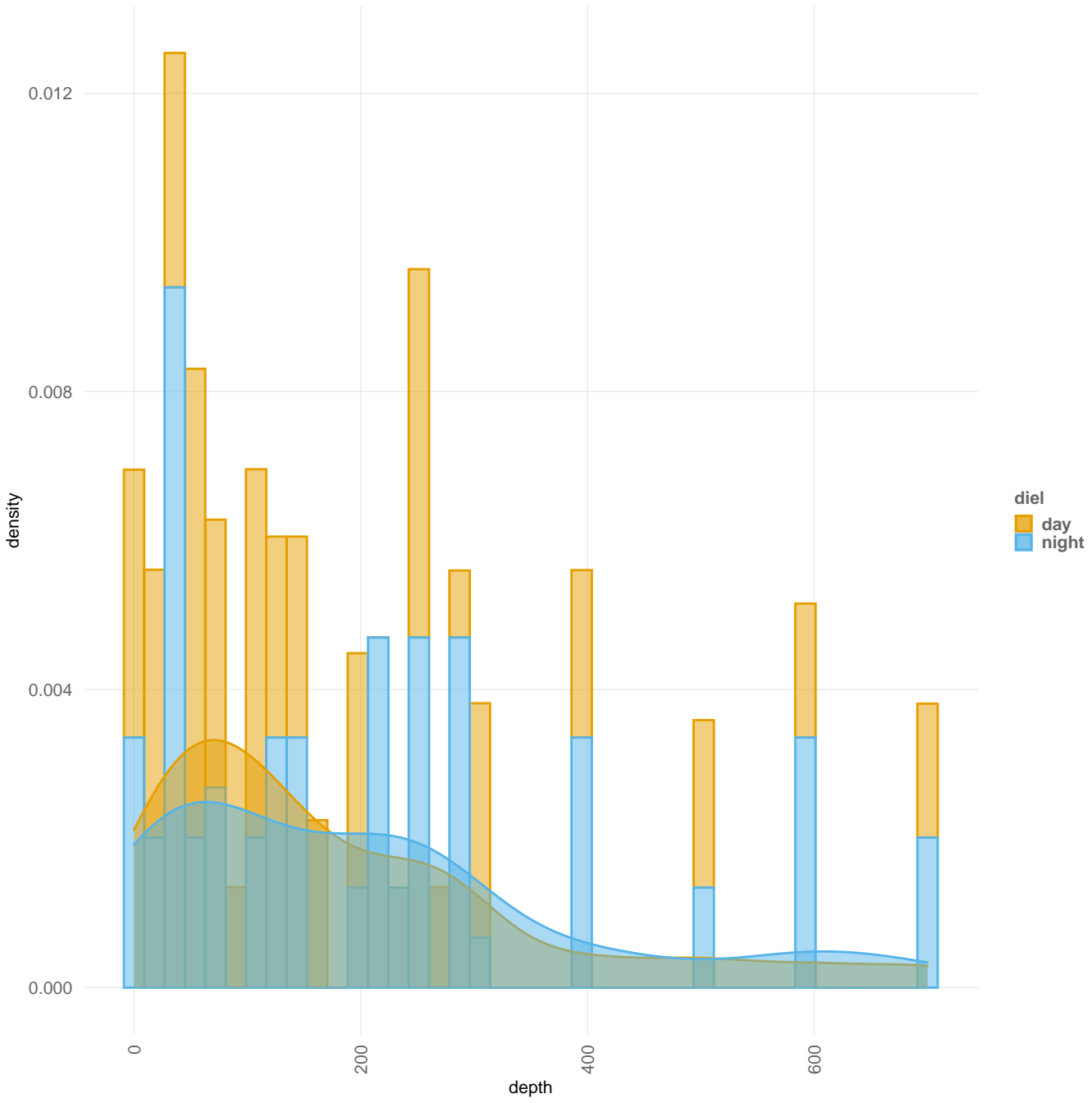












Sampling density with depth

