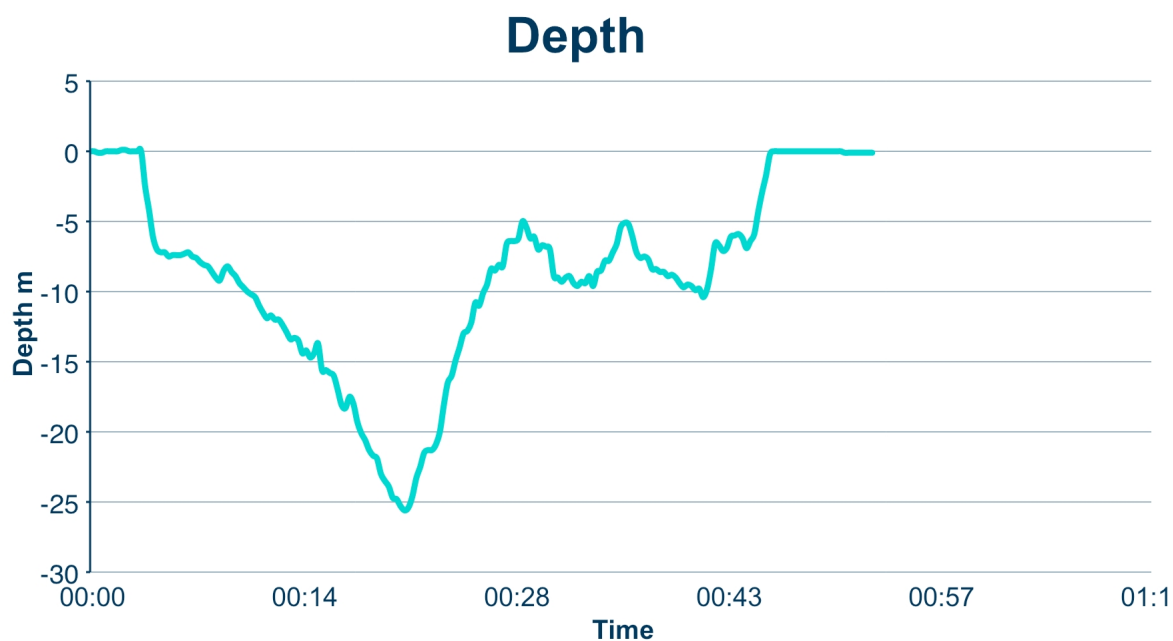


Date	Start	End	Duration
17.03.2020	12.22	13.16	00:54:50
Min. temp	Avg. temp	Max. depth	Avg. depth
0.0 °C	6.8 °C	26,0 m	8,6 m
Location		Map	
Trondheim, Norway <b>GPS:</b> 63.449, 10.427			
Operator			
Jonas Follesø, support@blueye.no, +47 40004643			

## Pipe Inspection


Trondheim wastewater facility



## Pictures




picture\_BYEDP060013\_2020-03-17\_123341.939.jpg



picture\_BYEDP060013\_2020-03-17\_123341.939.jpg



picture\_BYEDP060013\_2020-03-17\_123810.226.jpg



picture\_BYEDP060013\_2020-03-17\_124853.025.jpg





picture\_BYEDP060013\_2020-03-17\_130506.829.jpg