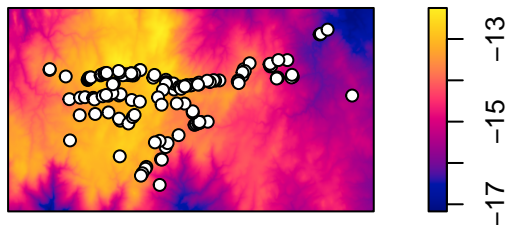
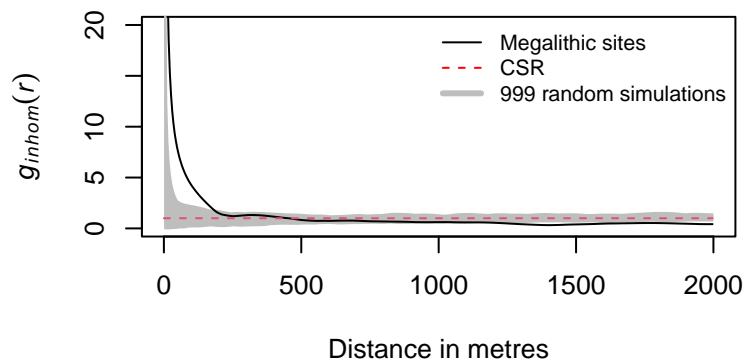


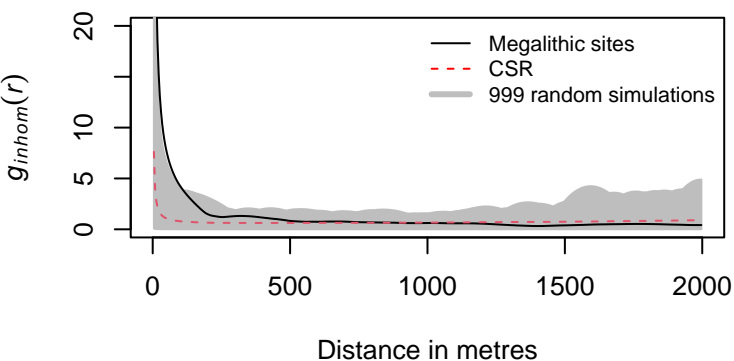
## Logistic Regression Map



## a. Random model



## b. First-order model



## c. Second-order model (ArealInter = 150)

