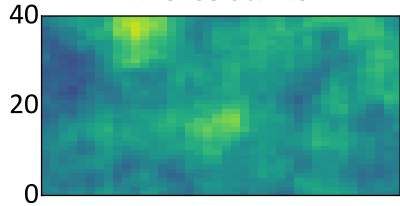
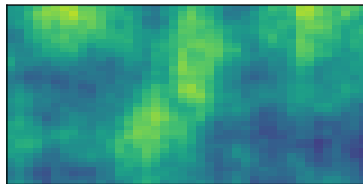


Elevation (m)

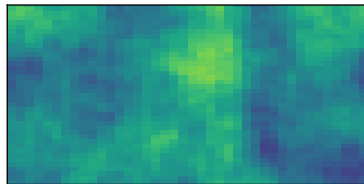
xz slice at: 1.0



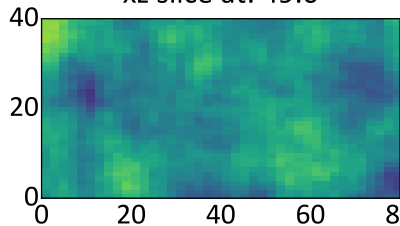
xz slice at: 17.0



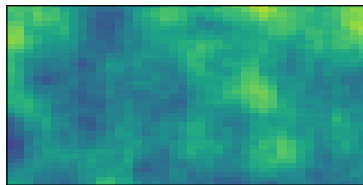
xz slice at: 33.0



xz slice at: 49.0



xz slice at: 65.0



Easting (m)

3.87

1.89

-0.09

-2.07

-4.05