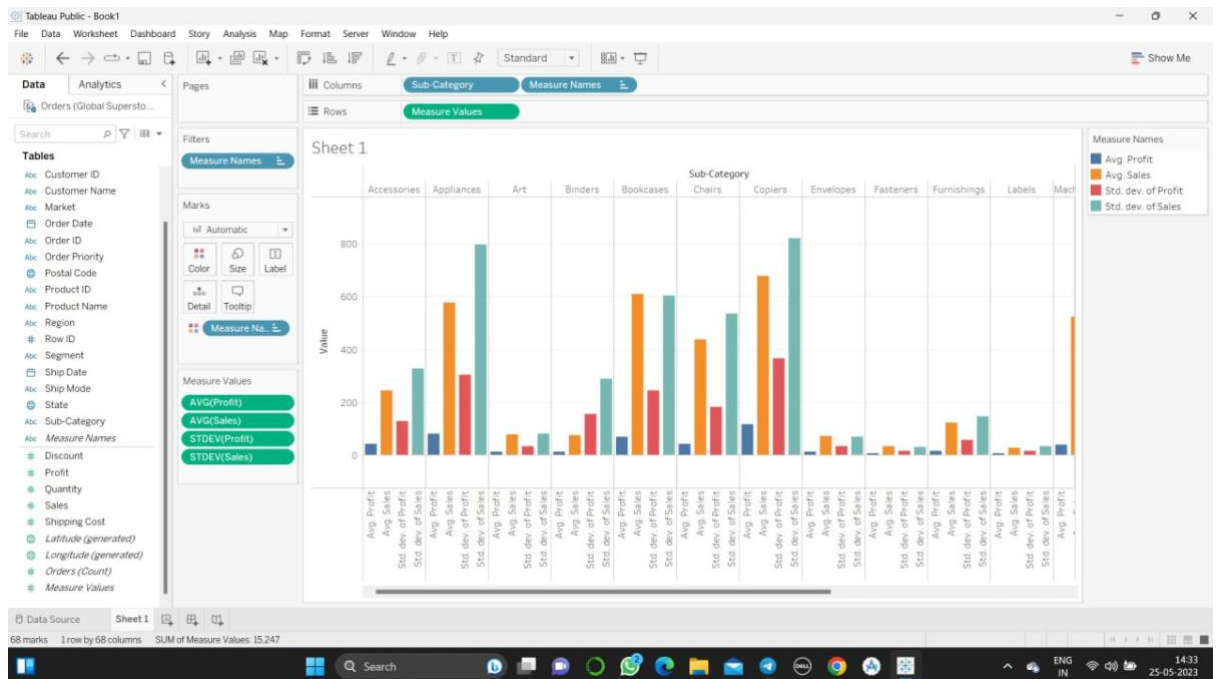
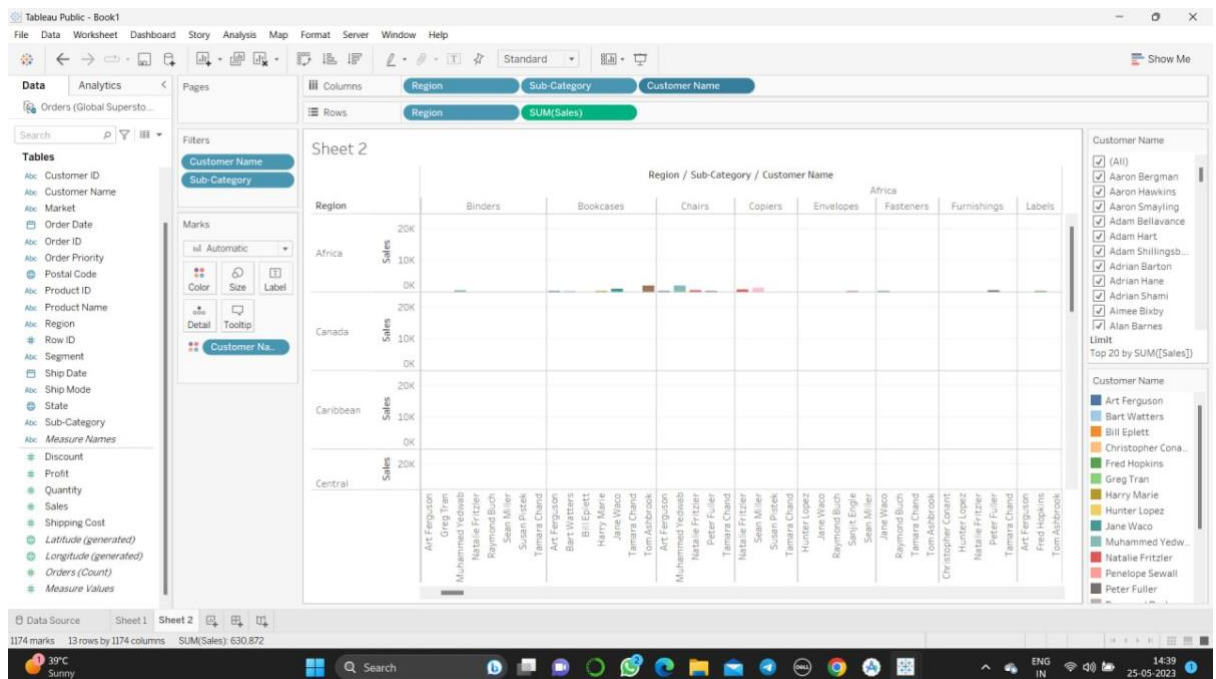
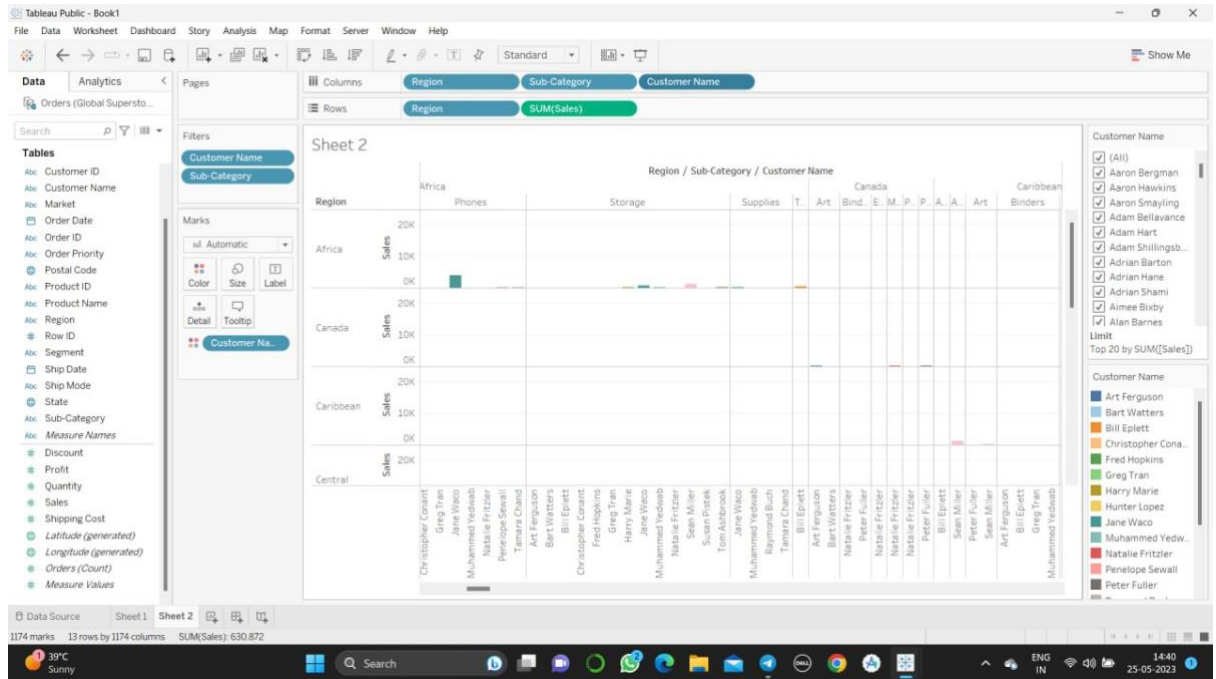


- 1) Using Orders in Global Superstore, which Sub-Category has Standard Deviation for Sales and Profit one point more than the Mean of Sales and Profit?

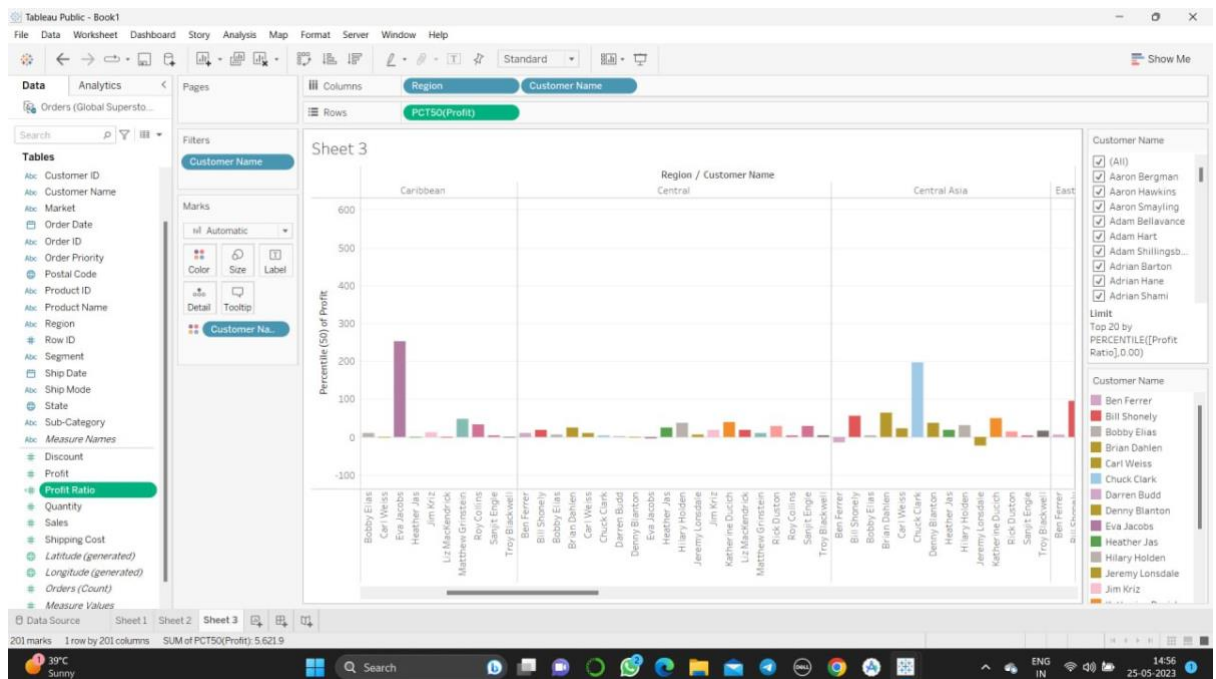


- 2) Using Global Superstore, identify the Sub-Categories where Top 20 Customers that have Sales more than the other Sub-Categories in the same Region.





- 3) Using Global Superstore, identify the Regions where Top 20 Customers that have overall Profit Ratio (Profit as % of Sales) which is double the Profit Ratio of other Customers in the Region.



- 4) Using Orders and Returns on Global Superstore, identify the Manager whose Region Sales were greater than the Overall Average Sales?

