

Singapore Carpark Availability Dashboard

Real-time Analysis

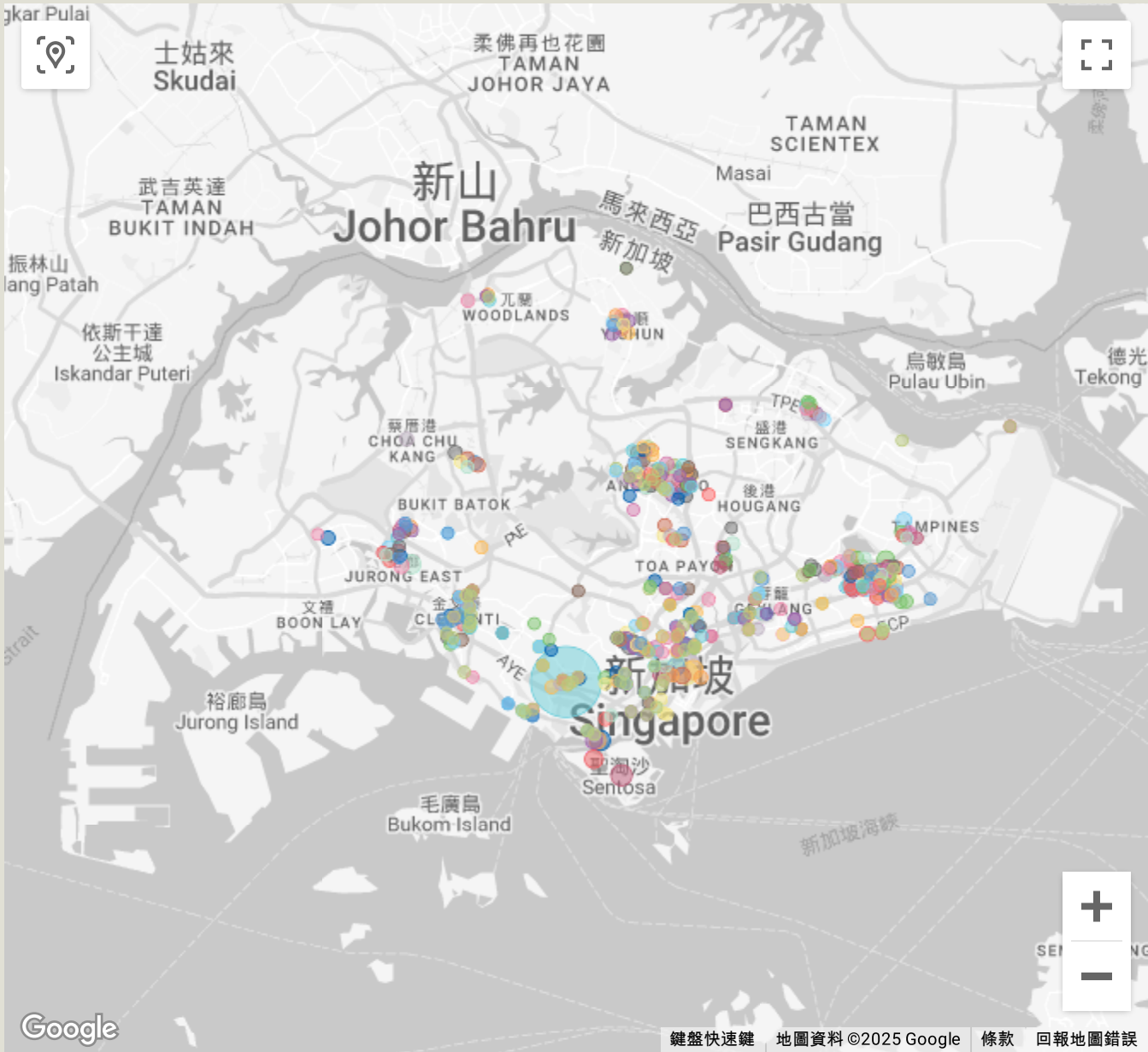
Select Agency

Select Area

Parking Type

Select Carpark ID

Singapore Live Parking Availability Map



Last Updates

2025年3月30日 午夜12:00

Total Carparks

500

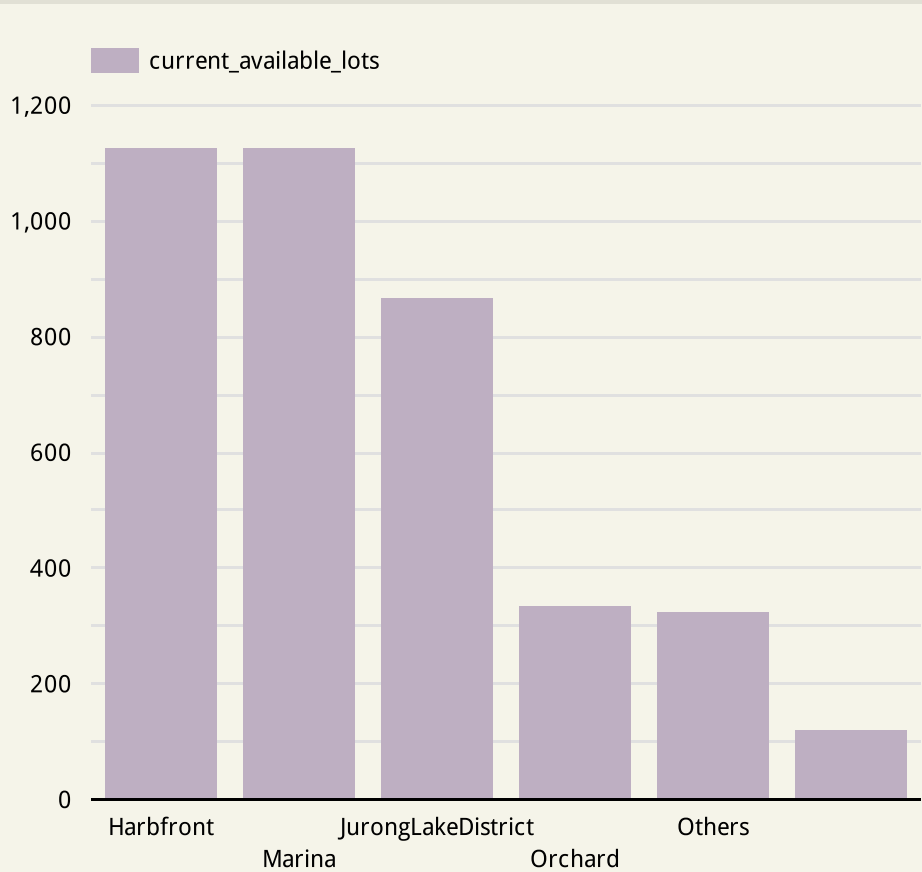
Total Data Points

152,000

Average Available Lots

161

Average Available Lots by Area



current_available_lots

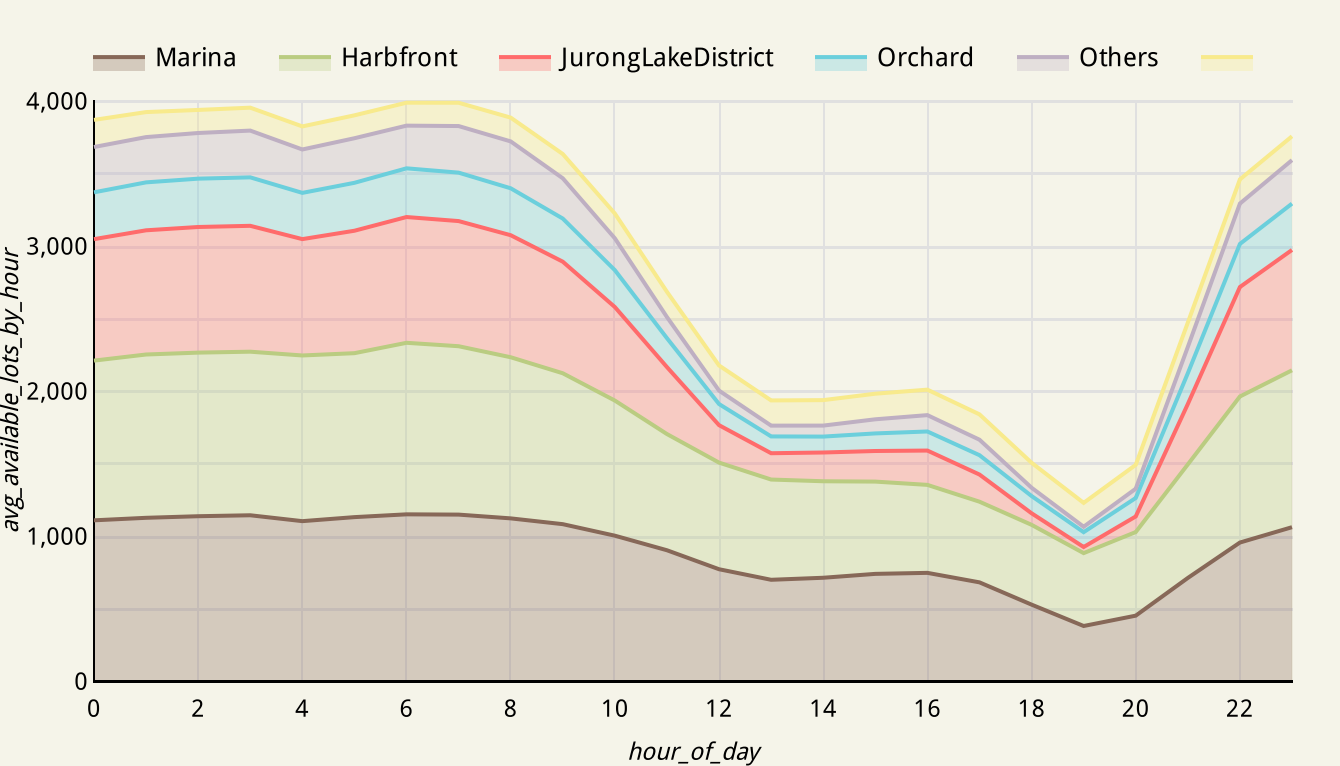
0.0 • 9,872.0

current_available_lots

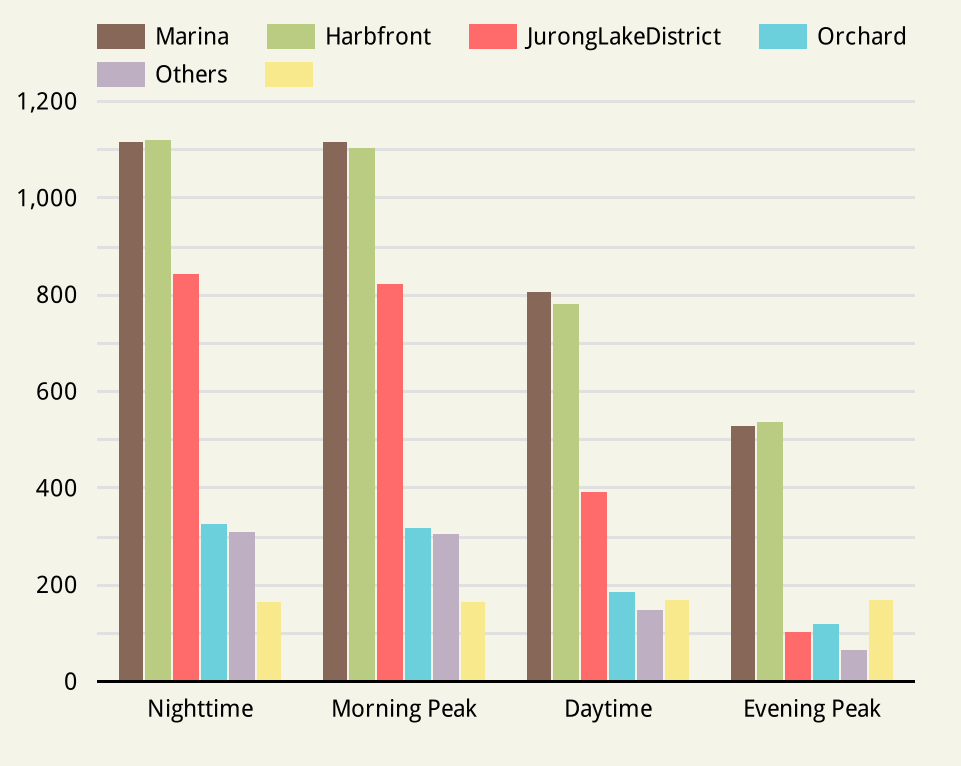
9872 2747 1776 1553 1388 1235 1162 1132 1047 920 901 860 795 744 616

Historical Analysis

24-Hour Availability Trend



Available Lots by Time Category



Hourly Heatmap by Area

Area / avg_available_lots_by_hour					
hour_of_day	Marina	Harbfront	JurongLake...	Orchard	Others
12	1,109.89	1,101.05	837.42	322.77	312.42
1	1,127.29	1,125.82	856.21	330.47	312.1
2	1,138.27	1,127.83	866.04	333.21	314.84
3	1,144.81	1,127.7	867.75	334.14	322.3
4	1,104.26	1,142.16	802.17	318.76	299.22
5	1,132	1,130.25	844.08	330.37	307.36
6	1,151.24	1,182.53	867.08	335.75	294.25
7	1,149.35	1,160.87	862.75	333.87	321.24
8	1,123.37	1,110.8	841.33	323.46	323.17
9	1,083.46	1,040.3	769.25	297.27	277.66

Most Crowded Carparks

Development		Current Availa... ① ▲	Average Availa... ② ▼
1.	BLK 19 TO 21/23/24/30/32 ...	0	28.02
2.	BLK 91/97 BEDOK NORTH A...	0	17.46
3.	BLK 139-144 BISHAN STREE...	0	16.57
4.	BLK 209/210 ANG MO KIO ...	0	6.66
5.	BLK 28 JALAN BUKIT MERAH	0	4.36
6.	BLK 15/16 MARSILING LANE	0	3.18
7.	VERDUN ROAD OFF STREET	0	3.18
8.	BLK 348 ANG MO KIO AVE...	0	3
9.	BLK 304/307/319 ANG MO ...	0	2.62
10.	BLK 349-355 CLEMENTI AV...	0	2.02