

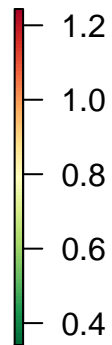
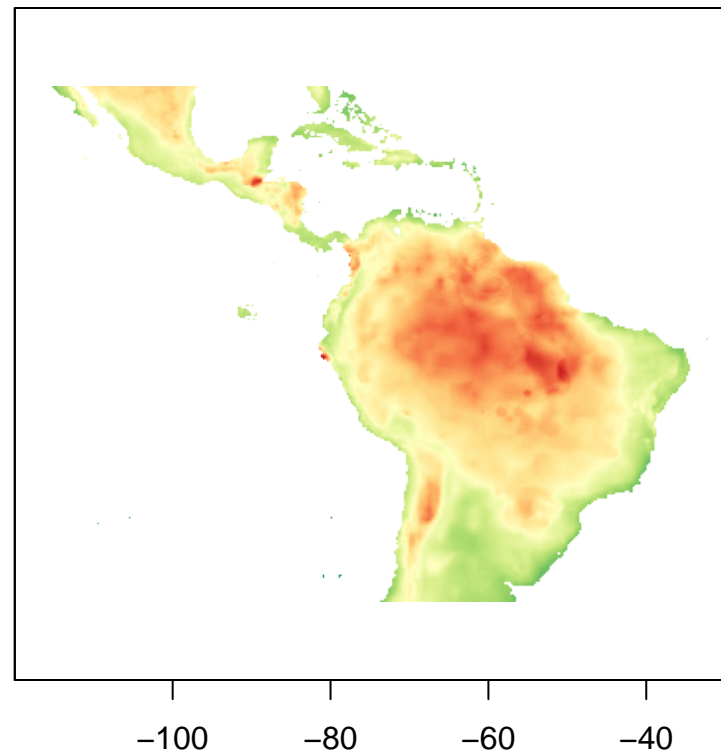
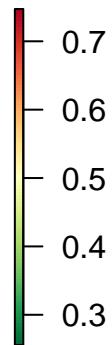
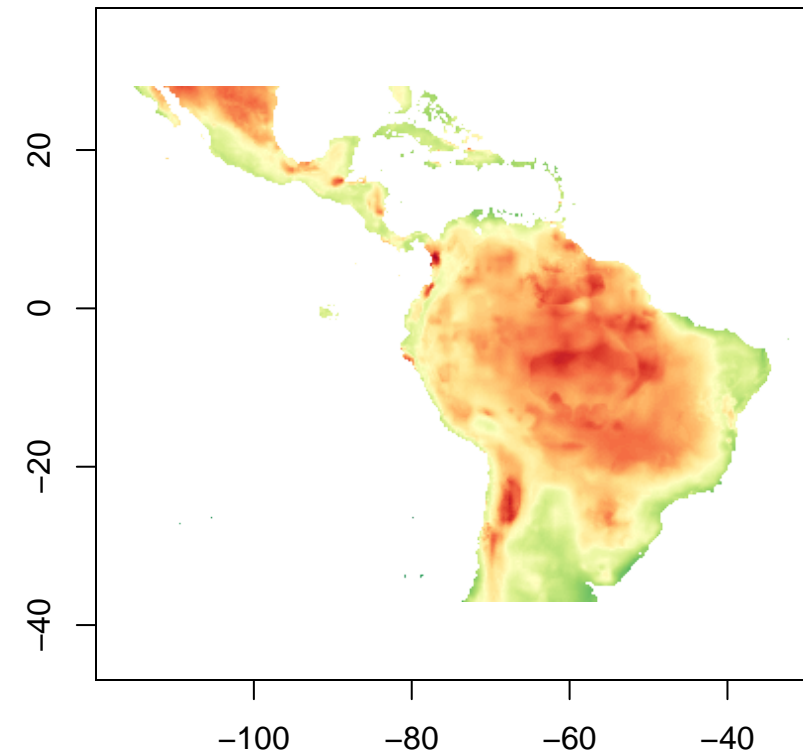
Multivariate baseline-std anomalies

2061–2080

Free scale

SSP2.RCP4.5

SSP5.RCP8.5



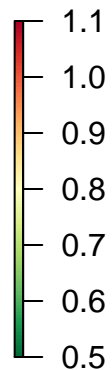
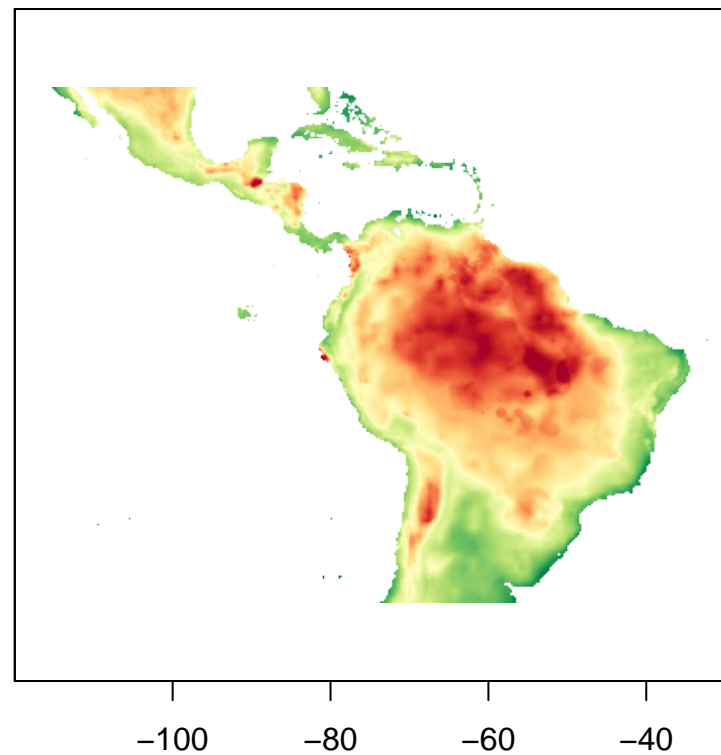
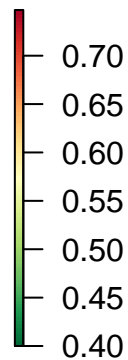
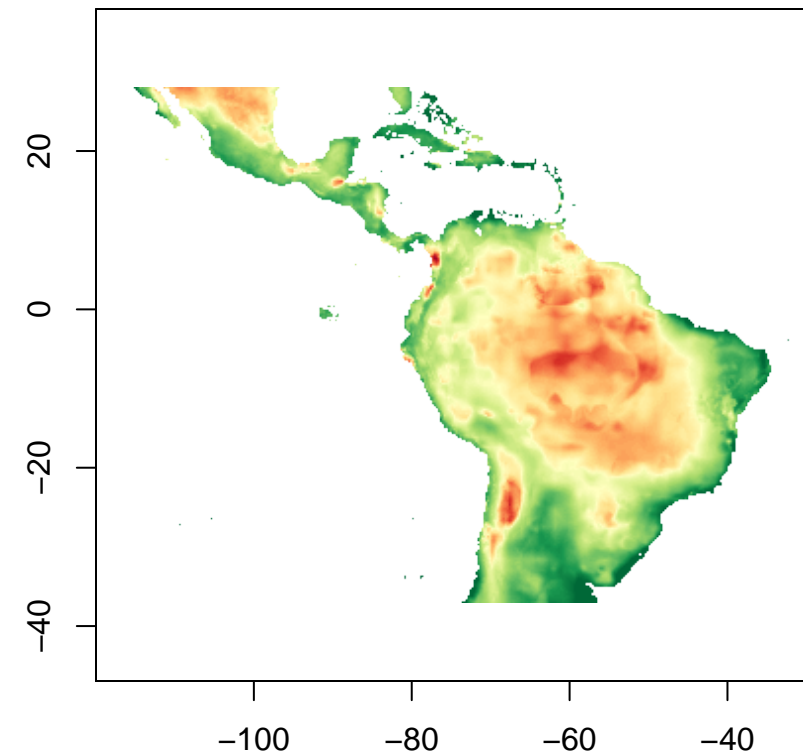
Multivariate baseline-std anomalies

2061-2080

Indep. contrasted

SSP2.RCP4.5

SSP5.RCP8.5



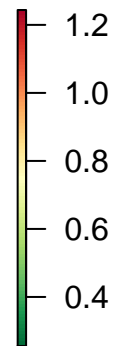
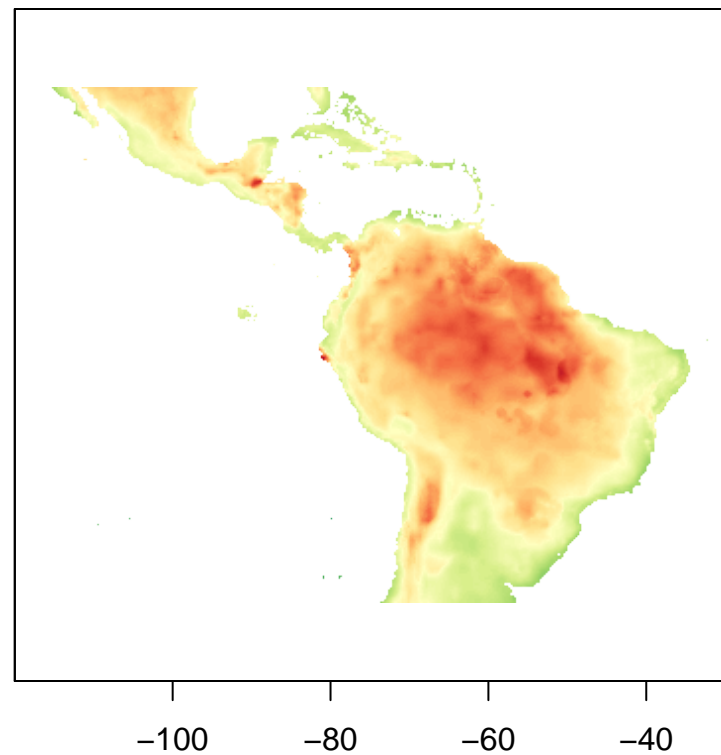
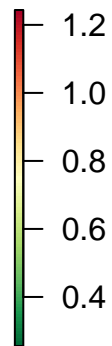
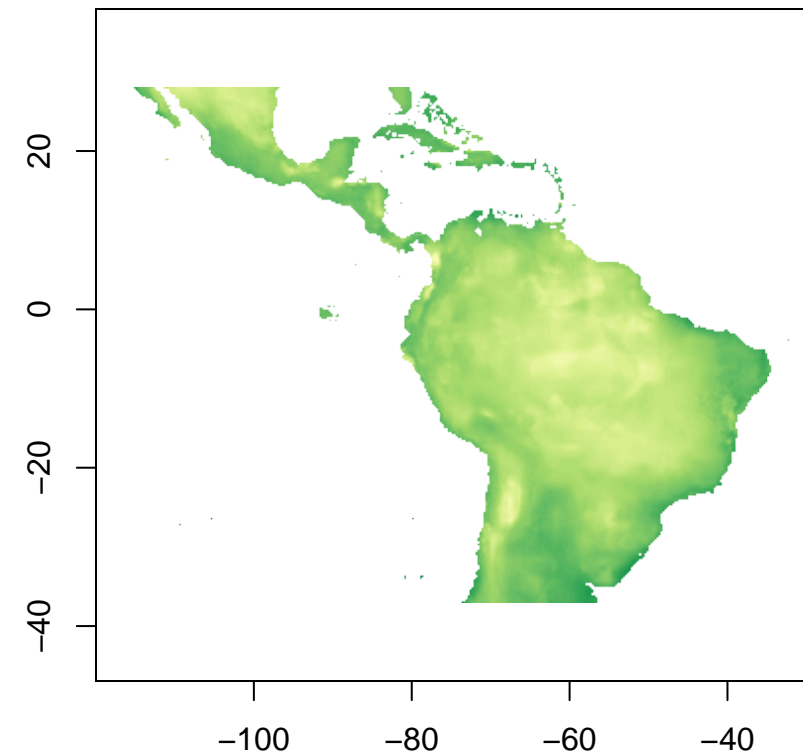
Multivariate baseline-std anomalies

2061–2080

All included (min-max)

SSP2.RCP4.5

SSP5.RCP8.5



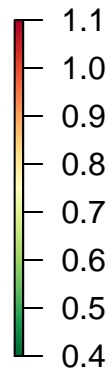
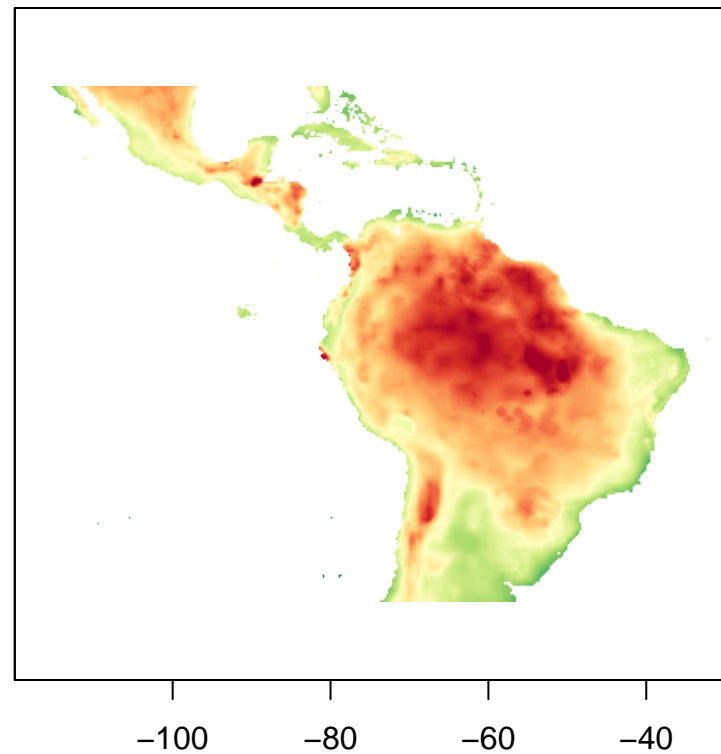
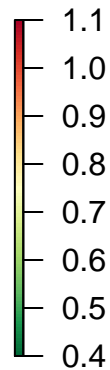
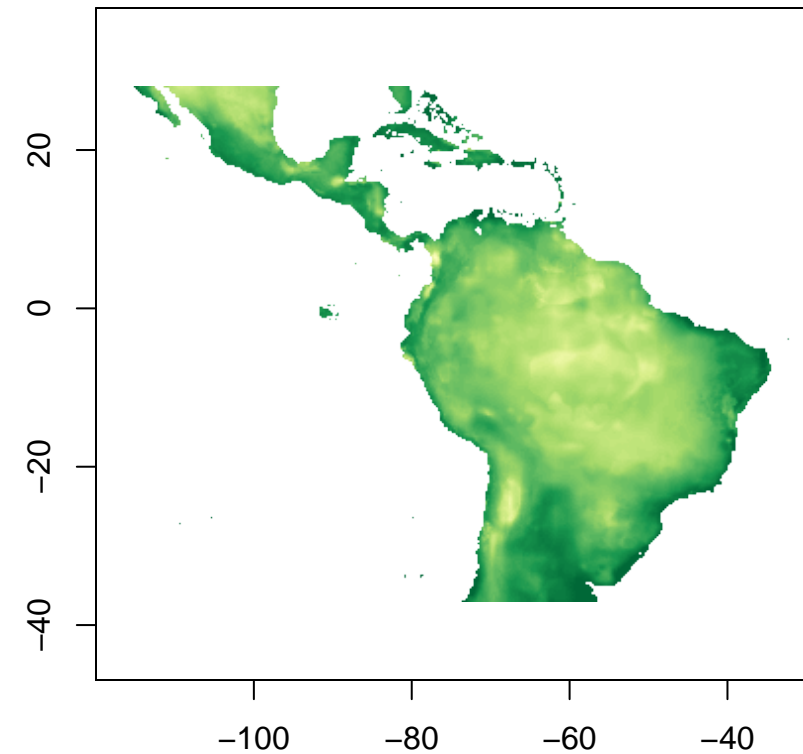
Multivariate baseline-std anomalies

2061–2080

Contrasted

SSP2.RCP4.5

SSP5.RCP8.5

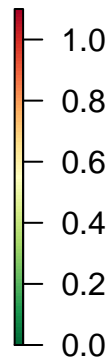
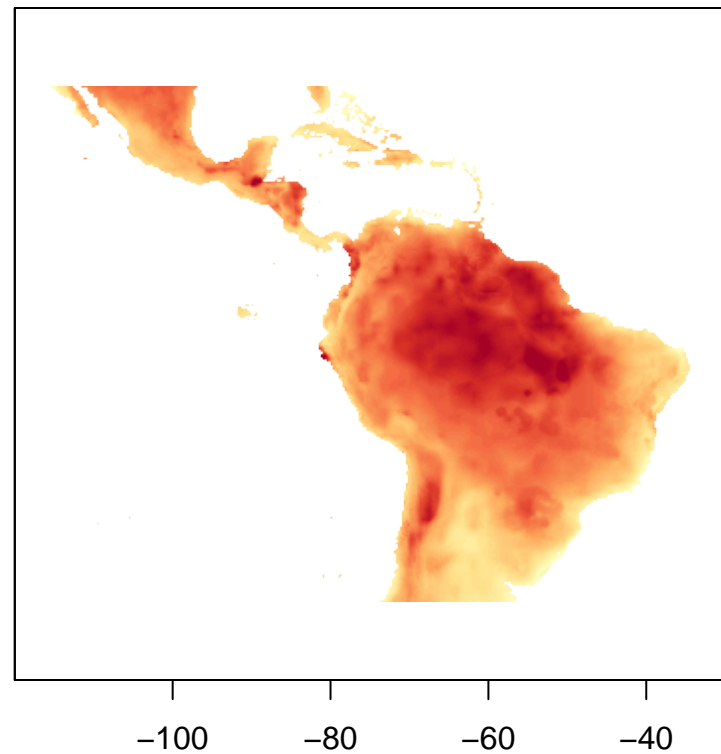
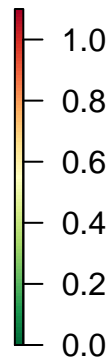
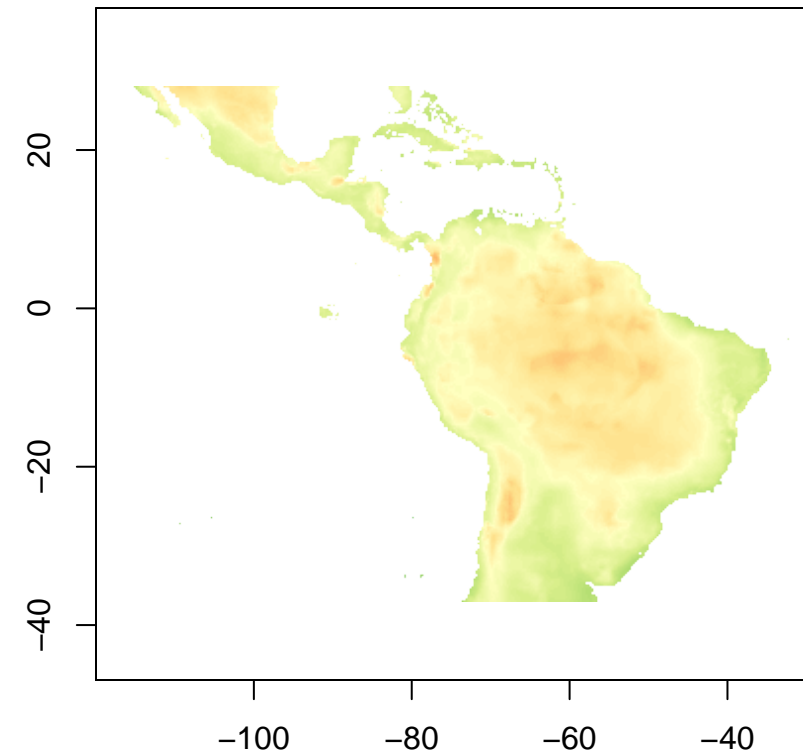


Multivariate baseline-std anomalies
2061–2080

Zero to contrasted max

SSP2.RCP4.5

SSP5.RCP8.5



Multivariate baseline-std anomalies

2061–2080

Zero to max

SSP2.RCP4.5

SSP5.RCP8.5

