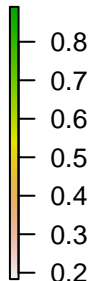
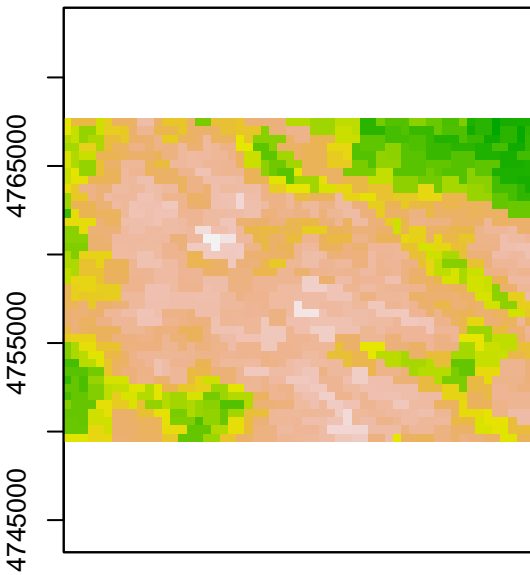
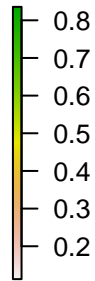
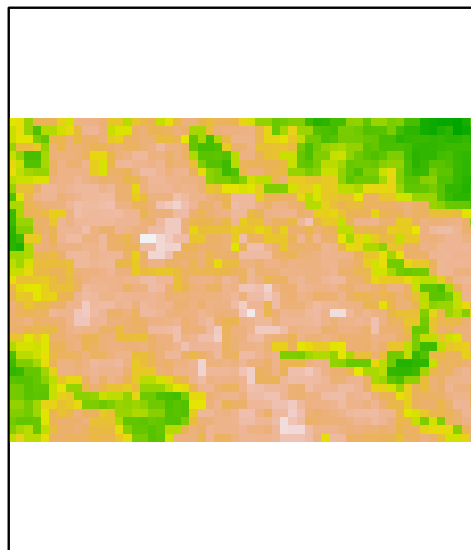


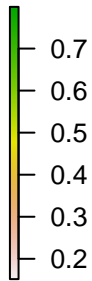
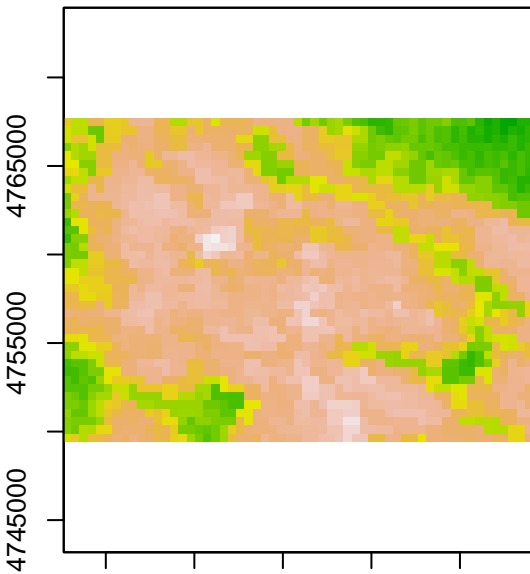
NDVI_2021222



NDVI_2021223

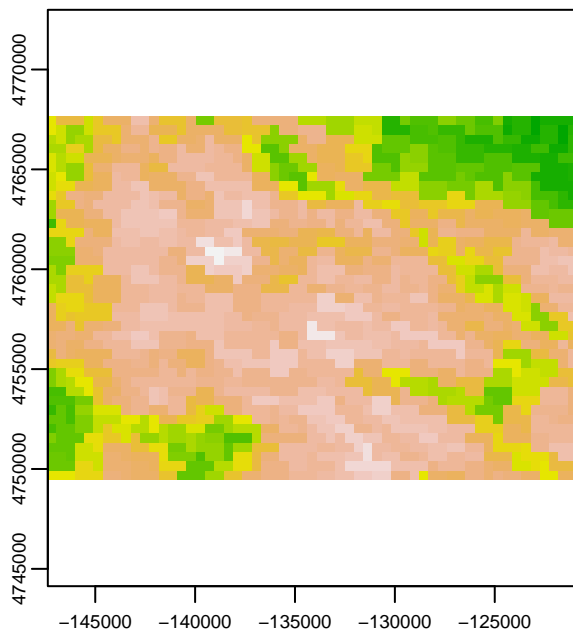


NDVI_2021224

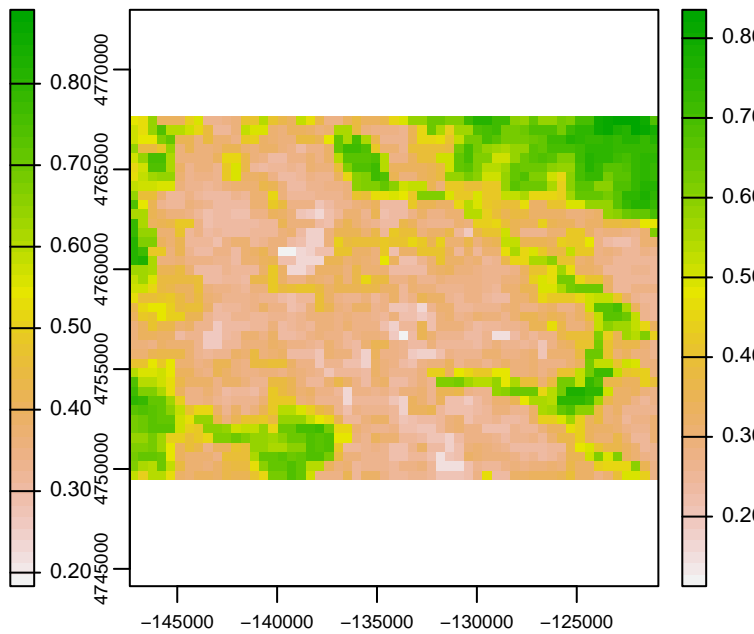


-145000 -135000 -125000

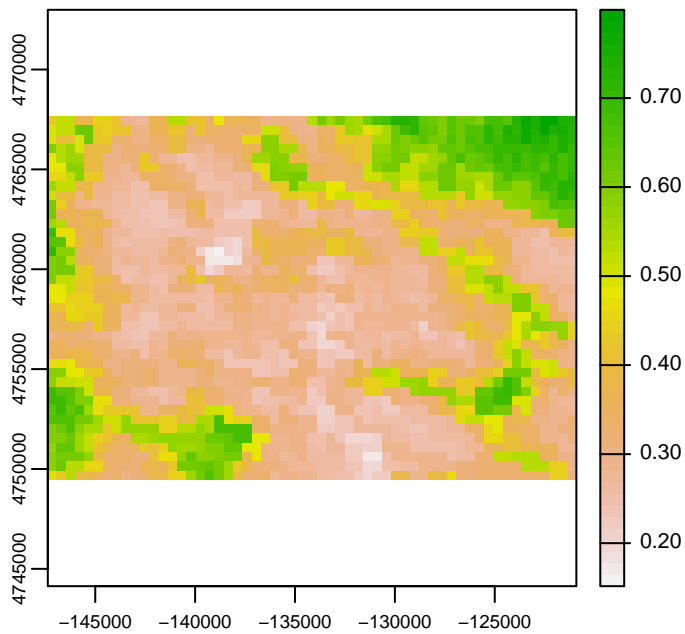
MODIS_Grid_500m_2D_sur_refl_b02_1




MODIS_Grid_500m_2D_sur_refl_b02_1




MODIS_Grid_500m_2D_sur_refl_b02_1



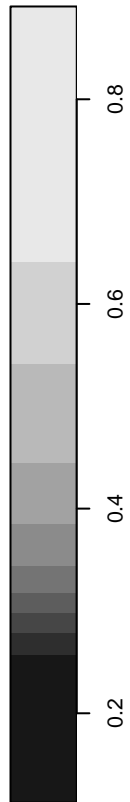

NDVI_2021222



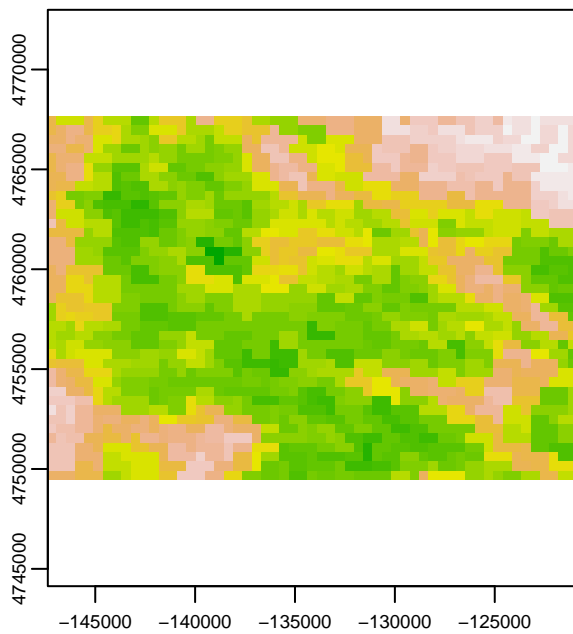
NDVI_2021223



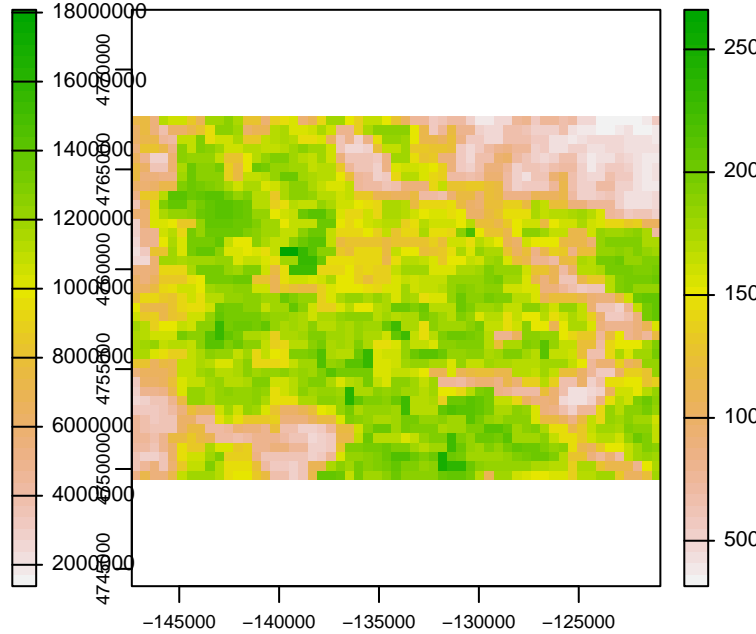
NDVI_2021224



MODIS_Grid_500m_2D_sur_refl_b01_1



MODIS_Grid_500m_2D_sur_refl_b01_1



MODIS_Grid_500m_2D_sur_refl_b01_1

