

Flood Risk Classification

1200

Total Locations

10

Distinct Districts

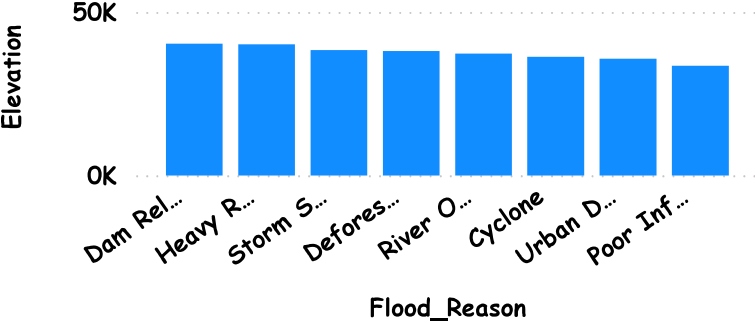
2994

Avg mm rainfall per...

1200

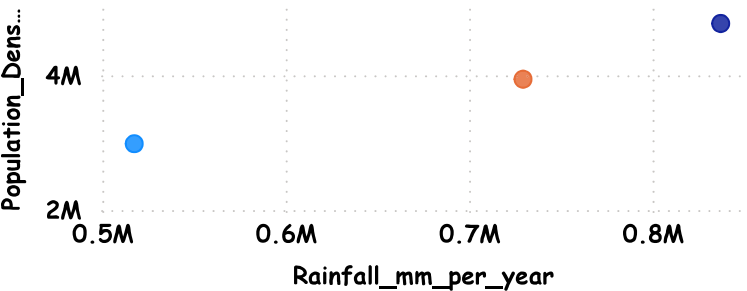
No.of Floods

Elevation by Flood_Reason

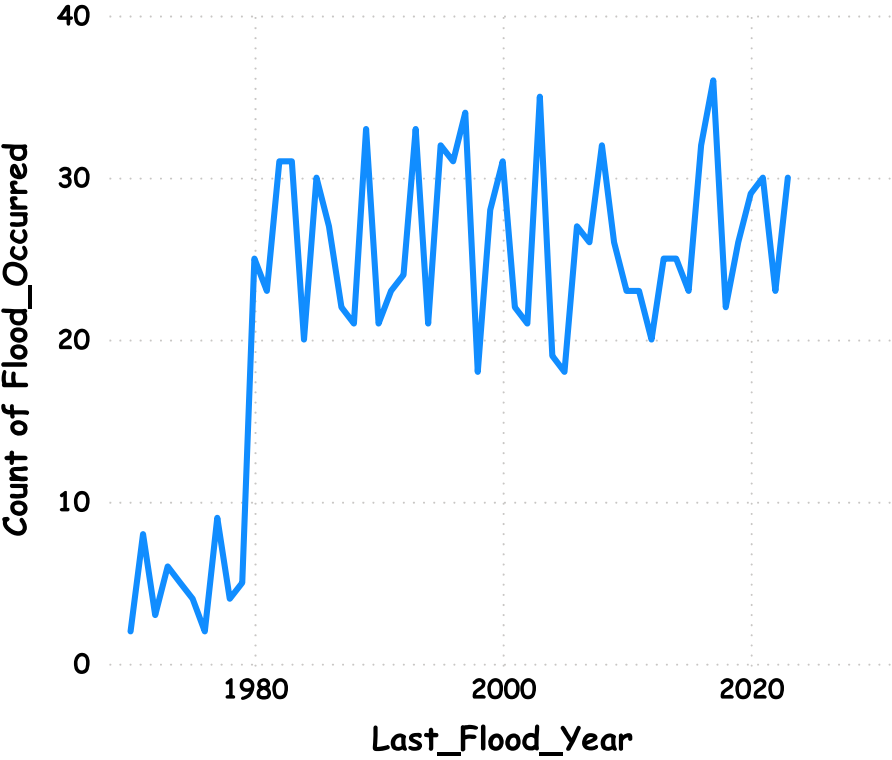


Rainfall vs Flood_Risk

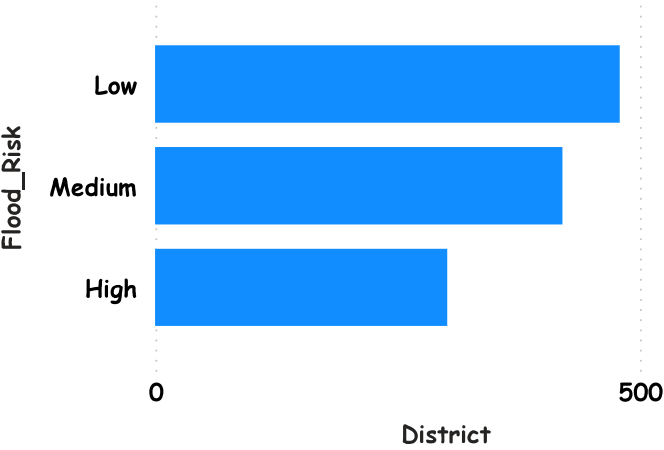
Flood_Risk ● High ● Low ● Medium



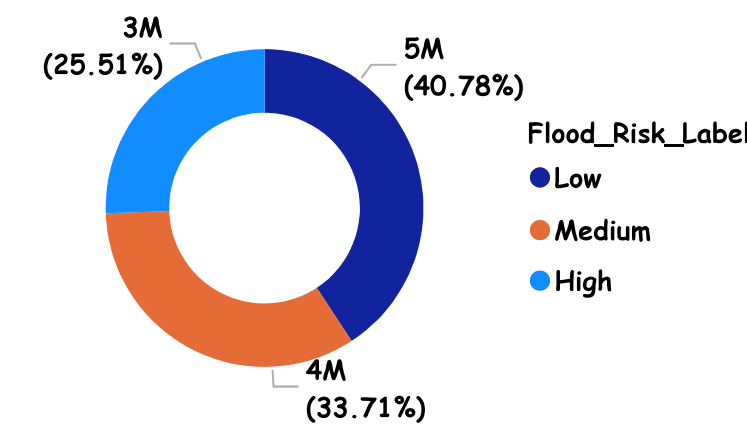
Flood_Occurred in Last_year



Flood_Risk by District



Population_Exposure



NDVI_Classification

