
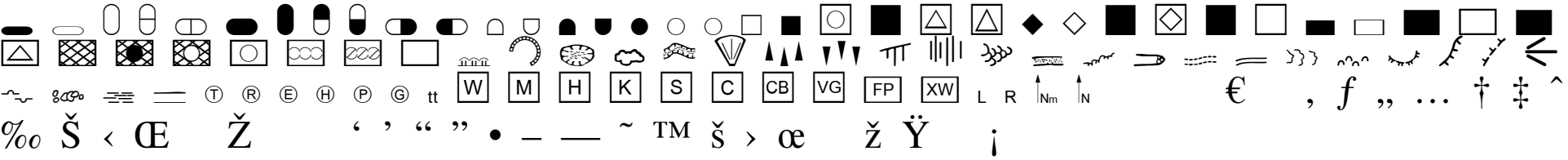


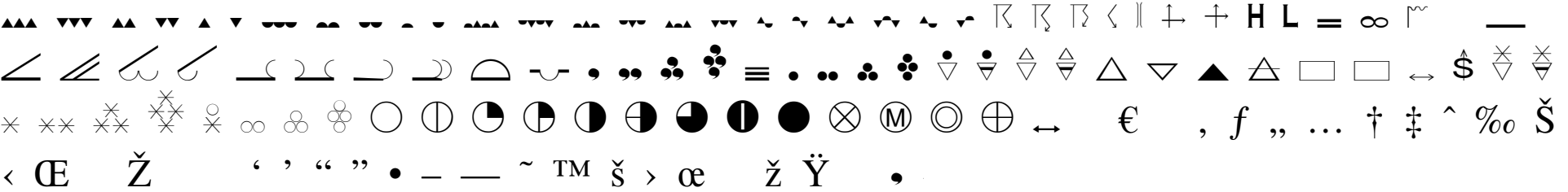
ESRI Caves 2



ESRI Caves 3




ESRI Climate & Precipitation




ESRI Commodities

X x X _ 

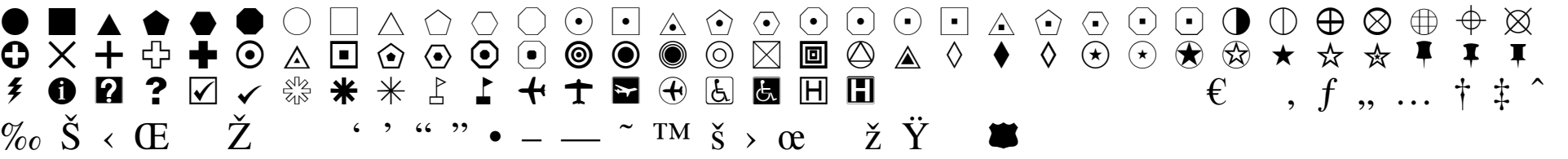
ESRI Conservation



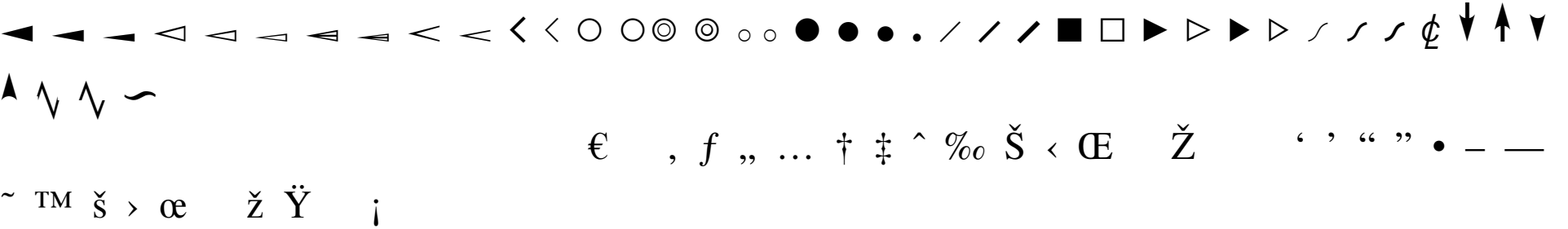
ESRI Crime Analysis



ESRI Default Marker




ESRI Dimensioning



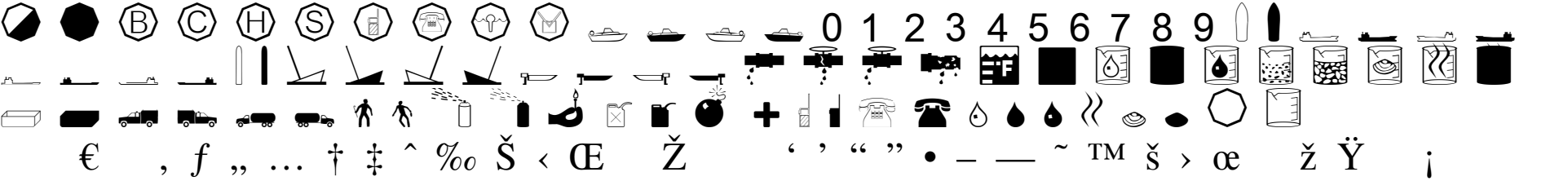
ESRI Elements

Ac Al Am Sb Ar As Ba Bk Be Bi Bh B Br Cd Ca Cf C Ce Cs Cl Cr Co Cu Cm Dy Es Er Eu Fm F Gd Ga Ge Au
Hf Ha Hs He Ho H In I Ir Fe Kr La Lr Pb Li Lu Mg Mn Mt Md Hg Mo Nd Ne Np Ni Nb N No Os O Pd P Pt Pu Po
K Pr Pm Pa Ra Rn Re Rh Rb Ru Rf Sm Sc Sg Se Si Ag Na Sr S Ta Tc € , f „ ... † ‡ ^ % Š < Œ Ž
‘ ’ “ ” • – — ~ ™ š > œ ž Ÿ Te


ESRI Enviro Hazard Analysis




ESRI Enviro Hazard Incident



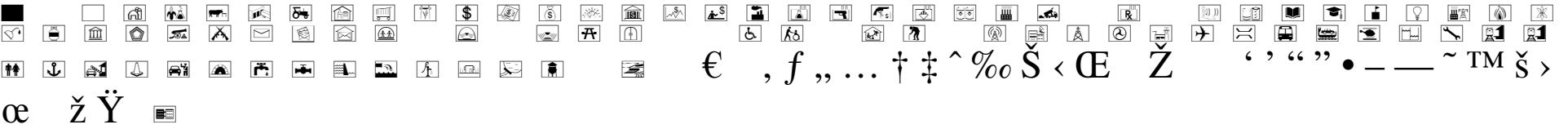
ESRI Enviro Hazard Sites




ESRI Environmental & Icons



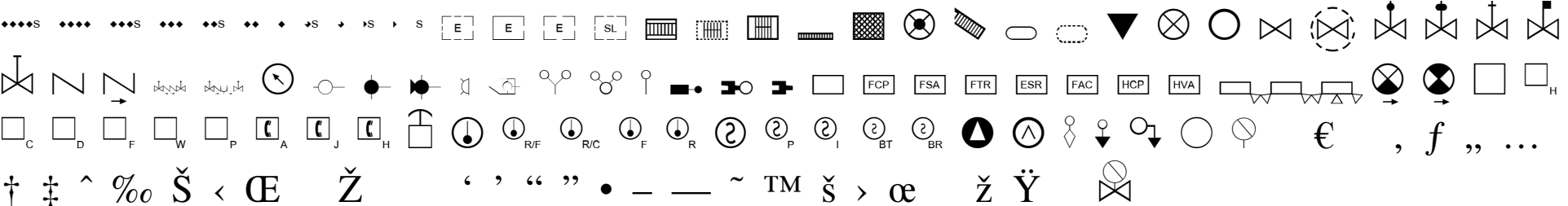
ESRI ERS Infrastructures S1




ESRI ERS Operations S1



ESRI Fire Incident NFPA



ESRI Geology AGSO 1



ESRI Geology USGS 95-525

A large collection of various mathematical symbols, including arrows, geometric shapes, set notation, and special characters.

ESRI Geology



€ , *f* „ … † ‡ ^ ‰ Š ‹ Œ Ž ‘ ’ “ ” • — ~ ™ š › œ ž ÿ ₣

ESRI Geometric Symbols

○ ● ◐ ▲ ■ ▱ ▯ 0 ▣ ▤ ▥ ▦ ▧ ▨ ▩ 1 2 3 4 ▢ ○ ◑ ◒ ◓ ◔ ◕ ◖ ◗ ◘ ◙ ◚ ◛ ◜ ◝ ◞ ◟ ◠ ◡ ◢ ◣ ◤ ◥ ◦ ◧ ◨ ◩ ◪ ◫ ◬ ◭ ◮ ◯ ◰ ◱ ◲ ◳ ◴ ◵ ◶ ◷ ◸ ◹ ◺ ◻ ◼ ◽ ◾ ◿ 5 6 7 8 9 ◐ ◑ ◒ ◓ ◔ ◕ ◖ ◗ ◘ ◙ ◚ ◛ ◜ ◝ ◞ ◟ ◠ ◡ ◢ ◣ ◤ ◥ ◦ ◧ ◨ ◩ ◪ ◫ ◬ ◭ ◮ ◯ ◰ ◱ ◲ ◳ ◴ ◵ ◶ ◷ ◸ ◹ ◺ ◻ ◼ ◽ ◾ ◿
 ◐ ◑ ◒ ◓ ◔ ◕ ◖ ◗ ◘ ◙ ◚ ◛ ◜ ◝ ◞ ◟ ◠ ◡ ◢ ◣ ◤ ◥ ◦ ◧ ◨ ◩ ◪ ◫ ◬ ◭ ◮ ◯ ◰ ◱ ◲ ◳ ◴ ◵ ◶ ◷ ◸ ◹ ◺ ◻ ◼ ◽ ◾ ◿
 ◐ ◑ ◒ ◓ ◔ ◕ ◖ ◗ ◘ ◙ ◚ ◛ ◜ ◝ ◞ ◟ ◠ ◡ ◢ ◣ ◤ ◥ ◦ ◧ ◨ ◩ ◪ ◫ ◬ ◭ ◮ ◯ ◰ ◱ ◲ ◳ ◴ ◵ ◶ ◷ ◸ ◹ ◺ ◻ ◼ ◽ ◾ ◿
 € , f „ … † ‡ ^ ‰ Š ‹
 Œ Ž ‘ ’ “ ” • – — ~ ™ š › œ ž Ÿ ◐

ESRI Hazardous Materials

ESRI Hydrants

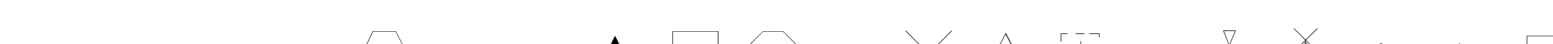




f „ ... † ‡ ^ % ‰ Š ‹ Œ Ž ‘ ’ “ ” • — — ~ ™ š › œ ž Ÿ ; € ,

ESRI IGL Font16

[illegible]

ESRI IGL Font20



ESRI IGL Font21

[illegible]

ESRI IGL Font22

ESRI IGL Font23

ESRI IGL Font24

ESRI IGL Font25

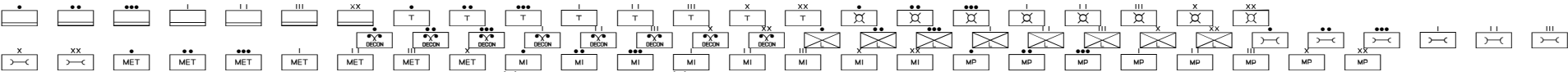
ESRI MilMod 01**ESRI MilMod 02**

ESRI MilRed 01

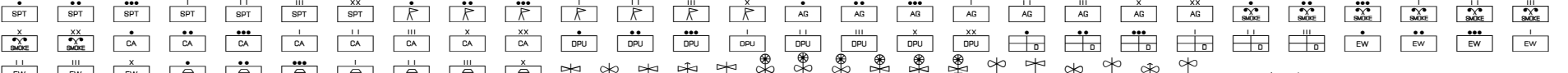
ESRI MilSym 01

ESRI MilSym 02

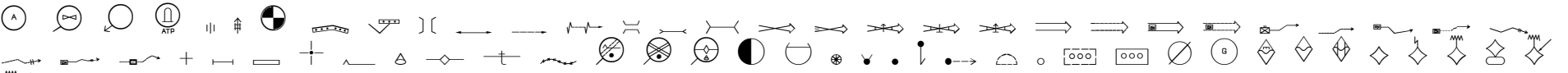
ESRI MilSym 03


 € , f „ ... † ‡ ^ % Š < Œ Ž ‘ ’ “ ” • – — ~ ™ š > œ ž Ÿ ☒

ESRI MilSym 04


 ▼ ⊕ € , f „ ... † ‡ ^ % Š < Œ Ž ‘ ’ “ ” • – — ~ ™ š > œ ž Ÿ ☐

ESRI MilSym 05


 Š < Œ Ž ‘ ’ “ ” • – — ~ ™ š > œ ž Ÿ ;

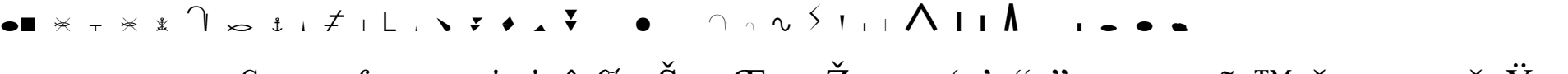
ESRI NIMA City Graphic LN


 € , f „ ... † ‡ ^ % Š < Œ Ž ‘ ’ “ ” • – — ~ ™ š > œ ž Ÿ ;

ESRI NIMA City Graphic PT


 € , f „ ... † ‡ ^ % Š < Œ Ž ‘ ’ “ ” • – — ~ ™ š > œ ž Ÿ ;


ESRI NIMA DNC LN


 € , f „ ... † ‡ ^ % Š < Œ Ž ‘ ’ “ ” • – — ~ ™ š > œ ž Ÿ ;

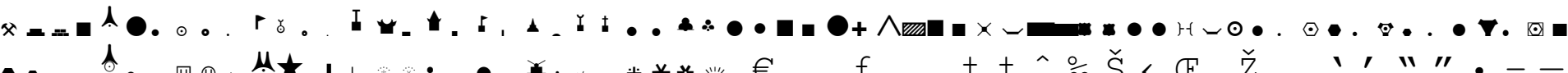
ESRI NIMA DNC PT


 € , f „ ... † ‡ ^ % Š < Œ Ž ‘ ’ “ ” • – — ~ ™ š > œ ž Ÿ △


ESRI NIMA VMAP1&2 LN


 € , f „ ... † ‡ ^ % Š < Œ Ž ‘ ’ “ ” • – — ~ ™ š > œ ž Ÿ ;


ESRI NIMA VMAP1&2 PT


 € , f „ ... † ‡ ^ % Š < Œ Ž ‘ ’ “ ” • – — ~ ™ š > œ ž Ÿ


ESRI North


 € , f „ ... † ‡ ^ % Š < Œ Ž ‘ ’ “ ” • – — ~ ™ š > œ ž Ÿ

ESRI Oil, Gas, & Water


 € , f „ ... † ‡ ^ % Š < Œ Ž ‘ ’ “ ” • – — ~ ™ š > œ ž Ÿ △

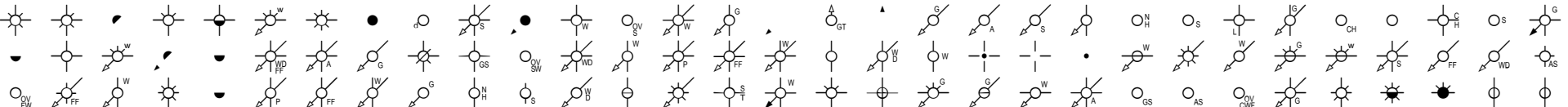
ESRI Ordnance Survey




 € , f „ ... † ‡ ^ % Š ‹ Œ Ž ‘ ’ “ ” • – — ~ ™ š › œ ž Ÿ

 i


ESRI Pipeline US 1




 € φ , f „ ... † ‡ ^ % Š ‹ Œ φ Ž φ φ ‘ ’ “ ” • – — ~ ™ š › œ φ ž Ÿ




ESRI Public1




 € , f „ ... † ‡ ^ % Š ‹ Œ Ž ‘ ’ “ ” • – — ~ ™ š › œ ž Ÿ



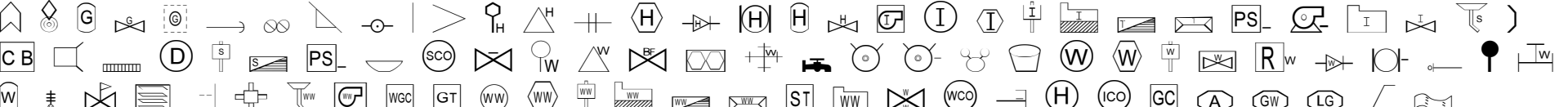
ESRI SDS 1.95 1




 € , f „ ... † ‡ ^ % Š ‹ Œ Ž ‘ ’ “ ” • – — ~ ™ š › œ ž Ÿ




ESRI SDS 1.95 2




 € , f „ ... † ‡ ^ % Š ‹ Œ Ž ‘ ’ “ ” • – — ~ ™ š › œ ž Ÿ




ESRI SDS 2.00 1




 € , f „ ... † ‡ ^ % Š ‹ Œ Ž ‘ ’ “ ” • – — ~ ™ š › œ ž Ÿ




ESRI SDS 2.00 2




 € , f „ ... † ‡ ^ % Š ‹ Œ Ž ‘ ’ “ ” • – — ~ ™ š › œ ž Ÿ




ESRI Shields



 € , f „ ... † ‡ ^ % Š ‹ Œ Ž ‘ ’ “ ” • – — ~ ™ š › œ ž Ÿ



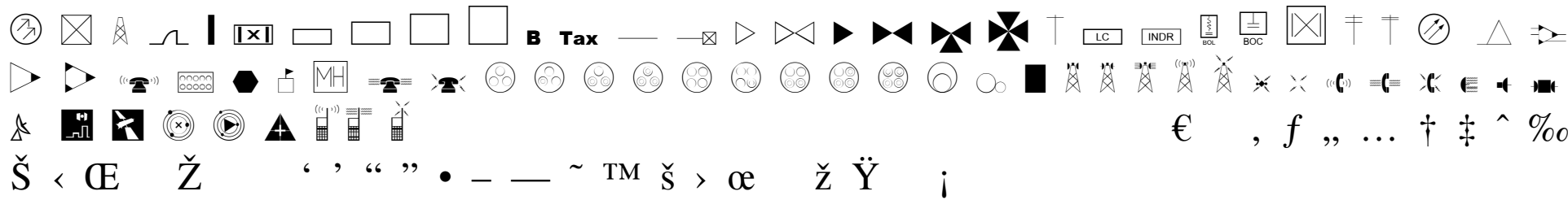
ESRI Surveyor



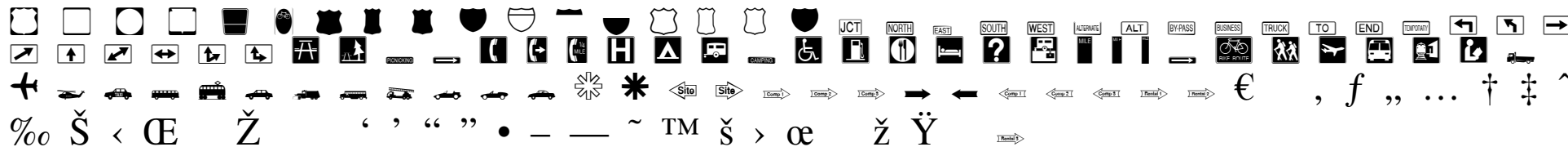

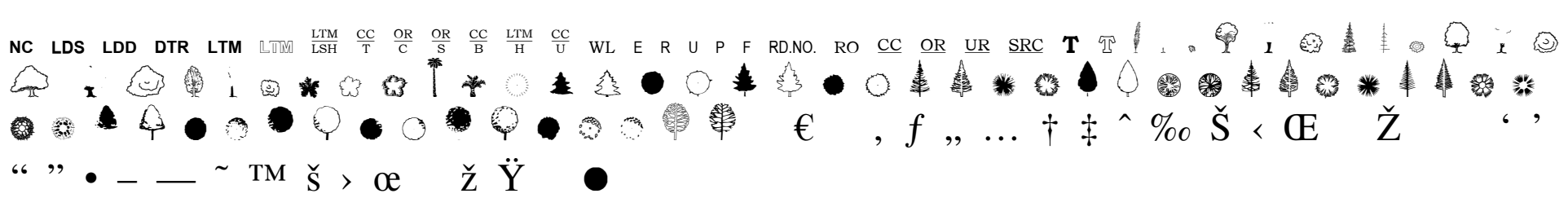
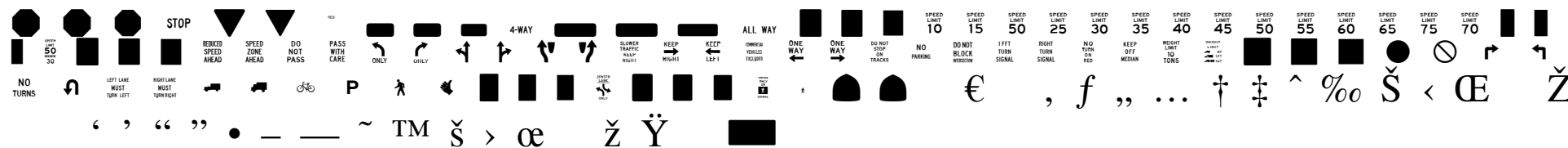
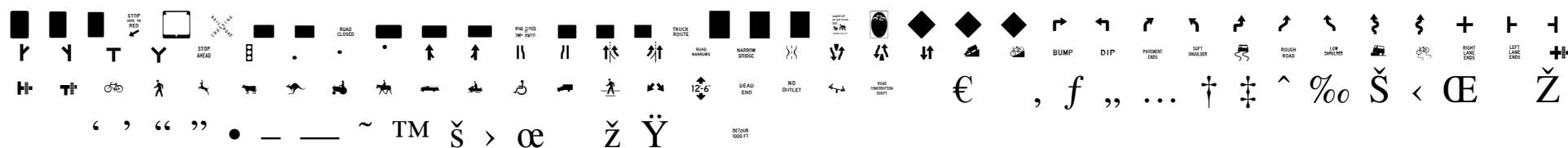

 € , f „ ... † ‡ ^ % Š ‹ Œ Ž ‘ ’ “ ” • – — ~ ™ š › œ ž Ÿ

 i

ESRI Telecom



ESRI Transportation & Civic

**ESRI US Forestry 1****ESRI US Forestry 2****ESRI US MUTCD 1****ESRI US MUTCD 2****ESRI US MUTCD 3****ESRI Weather**