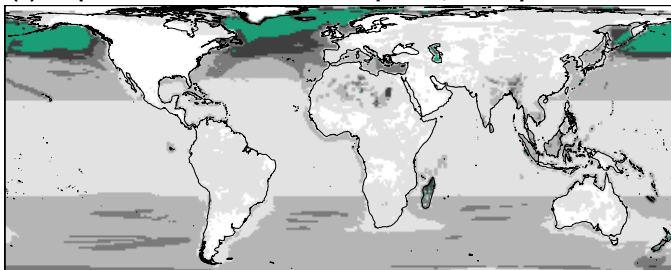
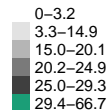


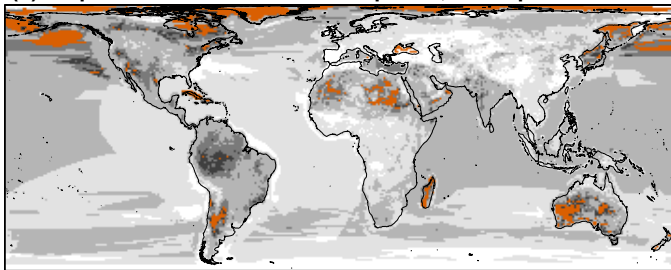
**(a) Proportion of TOP 25% HEDGE species, 1369 species**



No. of TOP 25% HEDGE species/  
No. of species (%)



**(b) Proportion of TOP 25% LEDGE species, 1369 species**



No. of TOP 25% LEDGE specie  
No. of species (%)

