

- Observed trend 1
- Observed trend 2
- Observed trend 3

Age Group	Percentage Vaccinated
18-24	15%
25-34	85%
35-44	65%
45-54	55%
55-64	45%
65-74	35%
75-84	25%
85+	15%

[REDACTED]

Out[14]: 620

In [15]:

```
[REDACTED]
```


Beginning Data Retrieval

Processing Record 1 of Set 1 | longyearbyen
http://api.openweathermap.org/data/2.5/weather?units=Imperial&APPID=924783bda048569443e49dd6a03e5591&q=longyearbyen
Processing Record 2 of Set 1 | asau
http://api.openweathermap.org/data/2.5/weather?units=Imperial&APPID=924783bda048569443e49dd6a03e5591&q=asau
Processing Record 3 of Set 1 | hartselle
http://api.openweathermap.org/data/2.5/weather?units=Imperial&APPID=924783bda048569443e49dd6a03e5591&q=hartselle
Processing Record 4 of Set 1 | komsomolskiy
http://api.openweathermap.org/data/2.5/weather?units=Imperial&APPID=924783bda048569443e49dd6a03e5591&q=komsomolskiy
Processing Record 5 of Set 1 | kapaa
http://api.openweathermap.org/data/2.5/weather?units=Imperial&APPID=924783bda048569443e49dd6a03e5591&q=kapaa
Processing Record 6 of Set 1 | cape town
http://api.openweathermap.org/data/2.5/weather?units=Imperial&APPID=924783bda048569443e49dd6a03e5591&q=cape%20town
Processing Record 7 of Set 1 | damme
http://api.openweathermap.org/data/2.5/weather?units=Imperial&APPID=924783bda048569443e49dd6a03e5591&q=damme
Processing Record 8 of Set 1 | taolanaro
http://api.openweathermap.org/data/2.5/weather?units=Imperial&APPID=924783bda048569443e49dd6a03e5591&q=taolanaro
Processing Record 9 of Set 1 | georgetown
http://api.openweathermap.org/data/2.5/weather?units=Imperial&APPID=924783bda048569443e49dd6a03e5591&q=georgetown
Processing Record 10 of Set 1 | rikitea
http://api.openweathermap.org/data/2.5/weather?units=Imperial&APPID=924783bda048569443e49dd6a03e5591&q=rikitea
Processing Record 11 of Set 1 | karaul
http://api.openweathermap.org/data/2.5/weather?units=Imperial&APPID=924783bda048569443e49dd6a03e5591&q=karaul
Processing Record 12 of Set 1 | punta arenas
http://api.openweathermap.org/data/2.5/weather?units=Imperial&APPID=924783bda048569443e49dd6a03e5591&q=punta%20arenas
Processing Record 13 of Set 1 | kendari
http://api.openweathermap.org/data/2.5/weather?units=Imperial&APPID=924783bda048569443e49dd6a03e5591&q=kendari
Processing Record 14 of Set 1 | aykhal
http://api.openweathermap.org/data/2.5/weather?units=Imperial&APPID=924783bda048569443e49dd6a03e5591&q=aykhal
Processing Record 15 of Set 1 | meyungs
http://api.openweathermap.org/data/2.5/weather?units=Imperial&APPID=924783bda048569443e49dd6a03e5591&q=meyungs
Processing Record 16 of Set 1 | ushuaia
http://api.openweathermap.org/data/2.5/weather?units=Imperial&APPID=924783bda048569443e49dd6a03e5591&q=ushuaia
Processing Record 17 of Set 1 | biak
http://api.openweathermap.org/data/2.5/weather?units=Imperial&APPID=924783bda048569443e49dd6a03e5591&q=biak
Processing Record 18 of Set 1 | bolungarvik
http://api.openweathermap.org/data/2.5/weather?units=Imperial&APPID=924783bda048569443e49dd6a03e5591&q=bolungarvik
Processing Record 19 of Set 1 | temple
http://api.openweathermap.org/data/2.5/weather?units=Imperial&APPID=924783bda048569443e49dd6a03e5591&q=temple
Processing Record 20 of Set 1 | narsaq
http://api.openweathermap.org/data/2.5/weather?units=Imperial&APPID=924783bda048569443e49dd6a03e5591&q=narsaq
Processing Record 21 of Set 1 | tuktoyaktuk
http://api.openweathermap.org/data/2.5/weather?units=Imperial&APPID=924783bda048569443e49dd6a03e5591&q=tuktoyaktuk
Processing Record 22 of Set 1 | sisimiut
http://api.openweathermap.org/data/2.5/weather?units=Imperial&APPID=924783bda048569443e49dd6a03e5591&q=sisimiut
Processing Record 23 of Set 1 | cabedelo
http://api.openweathermap.org/data/2.5/weather?units=Imperial&APPID=924783bda048569443e49dd6a03e5591&q=cabedelo
Processing Record 24 of Set 1 | luderitz
http://api.openweathermap.org/data/2.5/weather?units=Imperial&APPID=924783bda048569443e49dd6a03e5591&q=luderitz
Processing Record 25 of Set 1 | illoqqortoormiut
http://api.openweathermap.org/data/2.5/weather?units=Imperial&APPID=924783bda048569443e49dd6a03e5591&q=illoqqortoormiut
Processing Record 26 of Set 1 | eirunepe
http://api.openweathermap.org/data/2.5/weather?units=Imperial&APPID=924783bda048569443e49dd6a03e5591&q=eirunepe
Processing Record 27 of Set 1 | qaanaaq
http://api.openweathermap.org/data/2.5/weather?units=Imperial&APPID=924783bda048569443e49dd6a03e5591&q=qaanaaq
Processing Record 28 of Set 1 | puerto escondido
http://api.openweathermap.org/data/2.5/weather?units=Imperial&APPID=924783bda048569443e49dd6a03e5591&q=puerto%20escondido
Processing Record 29 of Set 1 | belogradcik
http://api.openweathermap.org/data/2.5/weather?units=Imperial&APPID=924783bda048569443e49dd6a03e5591&q=belogradcik
Processing Record 30 of Set 1 | quatre cocos
http://api.openweathermap.org/data/2.5/weather?units=Imperial&APPID=924783bda048569443e49dd6a03e5591&q=quatre%20cocos
Processing Record 31 of Set 1 | palauig
http://api.openweathermap.org/data/2.5/weather?units=Imperial&APPID=924783bda048569443e49dd6a03e5591&q=palauig
Processing Record 32 of Set 1 | praya
http://api.openweathermap.org/data/2.5/weather?units=Imperial&APPID=924783bda048569443e49dd6a03e5591&q=praya
Processing Record 33 of Set 1 | sechura
http://api.openweathermap.org/data/2.5/weather?units=Imperial&APPID=924783bda048569443e49dd6a03e5591&q=sechura
Processing Record 34 of Set 1 | atuona
http://api.openweathermap.org/data/2.5/weather?units=Imperial&APPID=924783bda048569443e49dd6a03e5591&q=atuona
Processing Record 35 of Set 1 | port hedland
http://api.openweathermap.org/data/2.5/weather?units=Imperial&APPID=924783bda048569443e49dd6a03e5591&q=port%20hedland
Processing Record 36 of Set 1 | mys shmidta
http://api.openweathermap.org/data/2.5/weather?units=Imperial&APPID=924783bda048569443e49dd6a03e5591&q=mys%20shmidta
Processing Record 37 of Set 1 | la cruz
http://api.openweathermap.org/data/2.5/weather?units=Imperial&APPID=924783bda048569443e49dd6a03e5591&q=la%20cruz
Processing Record 38 of Set 1 | bredasdorp
http://api.openweathermap.org/data/2.5/weather?units=Imperial&APPID=924783bda048569443e49dd6a03e5591&q=bredasdorp
Processing Record 39 of Set 1 | vaini
http://api.openweathermap.org/data/2.5/weather?units=Imperial&APPID=924783bda048569443e49dd6a03e5591&q=vaini
Processing Record 40 of Set 1 | bathsheba
http://api.openweathermap.org/data/2.5/weather?units=Imperial&APPID=924783bda048569443e49dd6a03e5591&q=bathsheba
Processing Record 41 of Set 1 | avarua
http://api.openweathermap.org/data/2.5/weather?units=Imperial&APPID=924783bda048569443e49dd6a03e5591&q=avarua
Processing Record 42 of Set 1 | chapais
http://api.openweathermap.org/data/2.5/weather?units=Imperial&APPID=924783bda048569443e49dd6a03e5591&q=chapais
Processing Record 43 of Set 1 | juneau
http://api.openweathermap.org/data/2.5/weather?units=Imperial&APPID=924783bda048569443e49dd6a03e5591&q=juneau
Processing Record 44 of Set 1 | busselton
http://api.openweathermap.org/data/2.5/weather?units=Imperial&APPID=924783bda048569443e49dd6a03e5591&q=busselton
Processing Record 45 of Set 1 | palana
http://api.openweathermap.org/data/2.5/weather?units=Imperial&APPID=924783bda048569443e49dd6a03e5591&q=palana
Processing Record 46 of Set 1 | tromso
http://api.openweathermap.org/data/2.5/weather?units=Imperial&APPID=924783bda048569443e49dd6a03e5591&q=tromso
Processing Record 47 of Set 1 | ponta do sol
http://api.openweathermap.org/data/2.5/weather?units=Imperial&APPID=924783bda048569443e49dd6a03e5591&q=ponta%20do%20sol
Processing Record 48 of Set 1 | hobart
http://api.openweathermap.org/data/2.5/weather?units=Imperial&APPID=924783bda048569443e49dd6a03e5591&q=hobart
Processing Record 49 of Set 1 | prigorodka
http://api.openweathermap.org/data/2.5/weather?units=Imperial&APPID=924783bda048569443e49dd6a03e5591&q=prigorodka
Processing Record 50 of Set 1 | hilo
http://api.openweathermap.org/data/2.5/weather?units=Imperial&APPID=924783bda048569443e49dd6a03e5591&q=hilo
Processing Record 0 of Set 2 | yellowknife
http://api.openweathermap.org/data/2.5/weather?units=Imperial&APPID=924783bda048569443e49dd6a03e5591&q=yellowknife
Processing Record 1 of Set 2 | albany
http://api.openweathermap.org/data/2.5/weather?units=Imperial&APPID=924783bda048569443e49dd6a03e5591&q=albany
Processing Record 2 of Set 2 | chuy
http://api.openweathermap.org/data/2.5/weather?units=Imperial&APPID=924783bda048569443e49dd6a03e5591&q=chuy
Processing Record 3 of Set 2 | songkhla
http://api.openweathermap.org/data/2.5/weather?units=Imperial&APPID=924783bda048569443e49dd6a03e5591&q=songkhla
Processing Record 4 of Set 2 | dikson
http://api.openweathermap.org/data/2.5/weather?units=Imperial&APPID=924783bda048569443e49dd6a03e5591&q=dikson
Processing Record 5 of Set 2 | saint simons
http://api.openweathermap.org/data/2.5/weather?units=Imperial&APPID=924783bda048569443e49dd6a03e5591&q=saint%20simons
Processing Record 6 of Set 2 | port-gentil
http://api.openweathermap.org/data/2.5/weather?units=Imperial&APPID=924783bda048569443e49dd6a03e5591&q=port-gentil
Processing Record 7 of Set 2 | katsuura
http://api.openweathermap.org/data/2.5/weather?units=Imperial&APPID=924783bda048569443e49dd6a03e5591&q=katsuura
Processing Record 8 of Set 2 | sao raimundo das mangabeiras
http://api.openweathermap.org/data/2.5/weather?units=Imperial&APPID=924783bda048569443e49dd6a03e5591&q=sao%20raimundo%20das%20mangabeiras
Processing Record 9 of Set 2 | puerto ayora
http://api.openweathermap.org/data/2.5/weather?units=Imperial&APPID=924783bda048569443e49dd6a03e5591&q=puerto%20ayora
Processing Record 10 of Set 2 | provideniya
http://api.openweathermap.org/data/2.5/weather?units=Imperial&APPID=924783bda048569443e49dd6a03e5591&q=provideniya
Processing Record 11 of Set 2 | saint-philippe
http://api.openweathermap.org/data/2.5/weather?units=Imperial&APPID=924783bda048569443e49dd6a03e5591&q=saint-philippe
Processing Record 12 of Set 2 | palmares do sul

http://api.openweathermap.org/data/2.5/weather?units=Imperial&APPID=924783bda048569443e49dd6a03e5591&q=palmares%20do%20sul
Processing Record 13 of Set 2 | port alfred
http://api.openweathermap.org/data/2.5/weather?units=Imperial&APPID=924783bda048569443e49dd6a03e5591&q=port%20alfred
Processing Record 14 of Set 2 | isangel
http://api.openweathermap.org/data/2.5/weather?units=Imperial&APPID=924783bda048569443e49dd6a03e5591&q=isangel
Processing Record 15 of Set 2 | kousseri
http://api.openweathermap.org/data/2.5/weather?units=Imperial&APPID=924783bda048569443e49dd6a03e5591&q=kousseri
Processing Record 16 of Set 2 | belushya guba
http://api.openweathermap.org/data/2.5/weather?units=Imperial&APPID=924783bda048569443e49dd6a03e5591&q=belushya%20guba
Processing Record 17 of Set 2 | olafsvik
http://api.openweathermap.org/data/2.5/weather?units=Imperial&APPID=924783bda048569443e49dd6a03e5591&q=olafsvik
Processing Record 18 of Set 2 | namibe
http://api.openweathermap.org/data/2.5/weather?units=Imperial&APPID=924783bda048569443e49dd6a03e5591&q=namibe
Processing Record 19 of Set 2 | jamestown
http://api.openweathermap.org/data/2.5/weather?units=Imperial&APPID=924783bda048569443e49dd6a03e5591&q=jamestown
Processing Record 20 of Set 2 | hami
http://api.openweathermap.org/data/2.5/weather?units=Imperial&APPID=924783bda048569443e49dd6a03e5591&q=hami
Processing Record 21 of Set 2 | kihei
http://api.openweathermap.org/data/2.5/weather?units=Imperial&APPID=924783bda048569443e49dd6a03e5591&q=kihei
Processing Record 22 of Set 2 | egvekinot
http://api.openweathermap.org/data/2.5/weather?units=Imperial&APPID=924783bda048569443e49dd6a03e5591&q=egvekinot
Processing Record 23 of Set 2 | kirakira
http://api.openweathermap.org/data/2.5/weather?units=Imperial&APPID=924783bda048569443e49dd6a03e5591&q=kirakira
Processing Record 24 of Set 2 | torbay
http://api.openweathermap.org/data/2.5/weather?units=Imperial&APPID=924783bda048569443e49dd6a03e5591&q=torbay
Processing Record 25 of Set 2 | belaya gora
http://api.openweathermap.org/data/2.5/weather?units=Imperial&APPID=924783bda048569443e49dd6a03e5591&q=belaya%20gora
Processing Record 26 of Set 2 | east london
http://api.openweathermap.org/data/2.5/weather?units=Imperial&APPID=924783bda048569443e49dd6a03e5591&q=east%20london
Processing Record 27 of Set 2 | nome
http://api.openweathermap.org/data/2.5/weather?units=Imperial&APPID=924783bda048569443e49dd6a03e5591&q=nome
Processing Record 28 of Set 2 | goderich
http://api.openweathermap.org/data/2.5/weather?units=Imperial&APPID=924783bda048569443e49dd6a03e5591&q=goderich
Processing Record 29 of Set 2 | palabuhanratu
http://api.openweathermap.org/data/2.5/weather?units=Imperial&APPID=924783bda048569443e49dd6a03e5591&q=palabuhanratu
Processing Record 30 of Set 2 | bluff
http://api.openweathermap.org/data/2.5/weather?units=Imperial&APPID=924783bda048569443e49dd6a03e5591&q=bluff
Processing Record 31 of Set 2 | yukhnov
http://api.openweathermap.org/data/2.5/weather?units=Imperial&APPID=924783bda048569443e49dd6a03e5591&q=yukhnov
Processing Record 32 of Set 2 | uren
http://api.openweathermap.org/data/2.5/weather?units=Imperial&APPID=924783bda048569443e49dd6a03e5591&q=uren
Processing Record 33 of Set 2 | mbandaka
http://api.openweathermap.org/data/2.5/weather?units=Imperial&APPID=924783bda048569443e49dd6a03e5591&q=mbandaka
Processing Record 34 of Set 2 | hithadhoo
http://api.openweathermap.org/data/2.5/weather?units=Imperial&APPID=924783bda048569443e49dd6a03e5591&q=hithadhoo
Processing Record 35 of Set 2 | praia da vitoria
http://api.openweathermap.org/data/2.5/weather?units=Imperial&APPID=924783bda048569443e49dd6a03e5591&q=praia%20da%20vitoria
Processing Record 36 of Set 2 | salalah
http://api.openweathermap.org/data/2.5/weather?units=Imperial&APPID=924783bda048569443e49dd6a03e5591&q=salalah
Processing Record 37 of Set 2 | mataura
http://api.openweathermap.org/data/2.5/weather?units=Imperial&APPID=924783bda048569443e49dd6a03e5591&q=mataura
Processing Record 38 of Set 2 | ketchikan
http://api.openweathermap.org/data/2.5/weather?units=Imperial&APPID=924783bda048569443e49dd6a03e5591&q=ketchikan
Processing Record 39 of Set 2 | cedar city
http://api.openweathermap.org/data/2.5/weather?units=Imperial&APPID=924783bda048569443e49dd6a03e5591&q=cedar%20city
Processing Record 40 of Set 2 | khuzhir
http://api.openweathermap.org/data/2.5/weather?units=Imperial&APPID=924783bda048569443e49dd6a03e5591&q=khuzhir
Processing Record 41 of Set 2 | doctor pedro p. pena
http://api.openweathermap.org/data/2.5/weather?units=Imperial&APPID=924783bda048569443e49dd6a03e5591&q=doctor%20pedro%20p.%20pena
Processing Record 42 of Set 2 | cherskiy
http://api.openweathermap.org/data/2.5/weather?units=Imperial&APPID=924783bda048569443e49dd6a03e5591&q=cherskiy
Processing Record 43 of Set 2 | tautira
http://api.openweathermap.org/data/2.5/weather?units=Imperial&APPID=924783bda048569443e49dd6a03e5591&q=tautira
Processing Record 44 of Set 2 | kodiak
http://api.openweathermap.org/data/2.5/weather?units=Imperial&APPID=924783bda048569443e49dd6a03e5591&q=kodiak
Processing Record 45 of Set 2 | newport
http://api.openweathermap.org/data/2.5/weather?units=Imperial&APPID=924783bda048569443e49dd6a03e5591&q=newport
Processing Record 46 of Set 2 | punta cardon
http://api.openweathermap.org/data/2.5/weather?units=Imperial&APPID=924783bda048569443e49dd6a03e5591&q=punta%20cardon
Processing Record 47 of Set 2 | geraldton
http://api.openweathermap.org/data/2.5/weather?units=Imperial&APPID=924783bda048569443e49dd6a03e5591&q=geraldton
Processing Record 48 of Set 2 | qaqortoq
http://api.openweathermap.org/data/2.5/weather?units=Imperial&APPID=924783bda048569443e49dd6a03e5591&q=qaqortoq
Processing Record 49 of Set 2 | butaritari
http://api.openweathermap.org/data/2.5/weather?units=Imperial&APPID=924783bda048569443e49dd6a03e5591&q=butaritari
Processing Record 0 of Set 3 | mahebourg
http://api.openweathermap.org/data/2.5/weather?units=Imperial&APPID=924783bda048569443e49dd6a03e5591&q=mahebourg
Processing Record 1 of Set 3 | kisangani
http://api.openweathermap.org/data/2.5/weather?units=Imperial&APPID=924783bda048569443e49dd6a03e5591&q=kisangani
Processing Record 2 of Set 3 | shar
http://api.openweathermap.org/data/2.5/weather?units=Imperial&APPID=924783bda048569443e49dd6a03e5591&q=shar
Processing Record 3 of Set 3 | sorvag
http://api.openweathermap.org/data/2.5/weather?units=Imperial&APPID=924783bda048569443e49dd6a03e5591&q=sorvag
Processing Record 4 of Set 3 | san juan
http://api.openweathermap.org/data/2.5/weather?units=Imperial&APPID=924783bda048569443e49dd6a03e5591&q=san%20juan
Processing Record 5 of Set 3 | leningradskiy
http://api.openweathermap.org/data/2.5/weather?units=Imperial&APPID=924783bda048569443e49dd6a03e5591&q=leningradskiy
Processing Record 6 of Set 3 | prescott
http://api.openweathermap.org/data/2.5/weather?units=Imperial&APPID=924783bda048569443e49dd6a03e5591&q=prescott
Processing Record 7 of Set 3 | ewa beach
http://api.openweathermap.org/data/2.5/weather?units=Imperial&APPID=924783bda048569443e49dd6a03e5591&q=ewa%20beach
Processing Record 8 of Set 3 | amapa
http://api.openweathermap.org/data/2.5/weather?units=Imperial&APPID=924783bda048569443e49dd6a03e5591&q=amapa
Processing Record 9 of Set 3 | mar del plata
http://api.openweathermap.org/data/2.5/weather?units=Imperial&APPID=924783bda048569443e49dd6a03e5591&q=mar%20del%20plata
Processing Record 10 of Set 3 | hutang
http://api.openweathermap.org/data/2.5/weather?units=Imperial&APPID=924783bda048569443e49dd6a03e5591&q=hutang
Processing Record 11 of Set 3 | santa cruz del sur
http://api.openweathermap.org/data/2.5/weather?units=Imperial&APPID=924783bda048569443e49dd6a03e5591&q=santa%20cruz%20del%20sur
Processing Record 12 of Set 3 | tuyen quang
http://api.openweathermap.org/data/2.5/weather?units=Imperial&APPID=924783bda048569443e49dd6a03e5591&q=tuyen%20quang
Processing Record 13 of Set 3 | fairbanks
http://api.openweathermap.org/data/2.5/weather?units=Imperial&APPID=924783bda048569443e49dd6a03e5591&q=fairbanks
Processing Record 14 of Set 3 | inhambane
http://api.openweathermap.org/data/2.5/weather?units=Imperial&APPID=924783bda048569443e49dd6a03e5591&q=inhambane
Processing Record 15 of Set 3 | chokurdakh
http://api.openweathermap.org/data/2.5/weather?units=Imperial&APPID=924783bda048569443e49dd6a03e5591&q=chokurdakh
Processing Record 16 of Set 3 | kenitra
http://api.openweathermap.org/data/2.5/weather?units=Imperial&APPID=924783bda048569443e49dd6a03e5591&q=kenitra
Processing Record 17 of Set 3 | lebu
http://api.openweathermap.org/data/2.5/weather?units=Imperial&APPID=924783bda048569443e49dd6a03e5591&q=lebu
Processing Record 18 of Set 3 | cockburn town
http://api.openweathermap.org/data/2.5/weather?units=Imperial&APPID=924783bda048569443e49dd6a03e5591&q=cockburn%20town
Processing Record 19 of Set 3 | lavrentiya
http://api.openweathermap.org/data/2.5/weather?units=Imperial&APPID=924783bda048569443e49dd6a03e5591&q=lavrentiya
Processing Record 20 of Set 3 | tsihombe
http://api.openweathermap.org/data/2.5/weather?units=Imperial&APPID=924783bda048569443e49dd6a03e5591&q=tsihombe
Processing Record 21 of Set 3 | ginda
http://api.openweathermap.org/data/2.5/weather?units=Imperial&APPID=924783bda048569443e49dd6a03e5591&q=ginda
Processing Record 22 of Set 3 | leh
http://api.openweathermap.org/data/2.5/weather?units=Imperial&APPID=924783bda048569443e49dd6a03e5591&q=leh
Processing Record 23 of Set 3 | berezovyy
http://api.openweathermap.org/data/2.5/weather?units=Imperial&APPID=924783bda048569443e49dd6a03e5591&q=berezovyy
Processing Record 24 of Set 3 | xiuyan
http://api.openweathermap.org/data/2.5/weather?units=Imperial&APPID=924783bda048569443e49dd6a03e5591&q=xiuyan
Processing Record 25 of Set 3 | kayfan
http://api.openweathermap.org/data/2.5/weather?units=Imperial&APPID=924783bda048569443e49dd6a03e5591&q=kayfan

Processing Record 39 of Set 4 | el dorado
http://api.openweathermap.org/data/2.5/weather?units=Imperial&APPID=924783bda048569443e49dd6a03e5591&q=el%20dorado
Processing Record 40 of Set 4 | vestmanna
http://api.openweathermap.org/data/2.5/weather?units=Imperial&APPID=924783bda048569443e49dd6a03e5591&q=vestmanna
Processing Record 41 of Set 4 | hermanus
http://api.openweathermap.org/data/2.5/weather?units=Imperial&APPID=924783bda048569443e49dd6a03e5591&q=hermanus
Processing Record 42 of Set 4 | lorengau
http://api.openweathermap.org/data/2.5/weather?units=Imperial&APPID=924783bda048569443e49dd6a03e5591&q=lorengau
Processing Record 43 of Set 4 | portland
http://api.openweathermap.org/data/2.5/weather?units=Imperial&APPID=924783bda048569443e49dd6a03e5591&q=portland
Processing Record 44 of Set 4 | antofagasta
http://api.openweathermap.org/data/2.5/weather?units=Imperial&APPID=924783bda048569443e49dd6a03e5591&q=antofagasta
Processing Record 45 of Set 4 | pitanga
http://api.openweathermap.org/data/2.5/weather?units=Imperial&APPID=924783bda048569443e49dd6a03e5591&q=pitanga
Processing Record 46 of Set 4 | amga
http://api.openweathermap.org/data/2.5/weather?units=Imperial&APPID=924783bda048569443e49dd6a03e5591&q=amga
Processing Record 47 of Set 4 | marcona
http://api.openweathermap.org/data/2.5/weather?units=Imperial&APPID=924783bda048569443e49dd6a03e5591&q=marcona
Processing Record 48 of Set 4 | skjervoy
http://api.openweathermap.org/data/2.5/weather?units=Imperial&APPID=924783bda048569443e49dd6a03e5591&q=skjervoy
Processing Record 49 of Set 4 | viedma
http://api.openweathermap.org/data/2.5/weather?units=Imperial&APPID=924783bda048569443e49dd6a03e5591&q=viedma
Processing Record 0 of Set 5 | samarai
http://api.openweathermap.org/data/2.5/weather?units=Imperial&APPID=924783bda048569443e49dd6a03e5591&q=samarai
Processing Record 1 of Set 5 | ilhabela
http://api.openweathermap.org/data/2.5/weather?units=Imperial&APPID=924783bda048569443e49dd6a03e5591&q=ilhabela
Processing Record 2 of Set 5 | tabou
http://api.openweathermap.org/data/2.5/weather?units=Imperial&APPID=924783bda048569443e49dd6a03e5591&q=tabou
Processing Record 3 of Set 5 | huainan
http://api.openweathermap.org/data/2.5/weather?units=Imperial&APPID=924783bda048569443e49dd6a03e5591&q=huainan
Processing Record 4 of Set 5 | esperance
http://api.openweathermap.org/data/2.5/weather?units=Imperial&APPID=924783bda048569443e49dd6a03e5591&q=esperance
Processing Record 5 of Set 5 | victoria
http://api.openweathermap.org/data/2.5/weather?units=Imperial&APPID=924783bda048569443e49dd6a03e5591&q=victoria
Processing Record 6 of Set 5 | waingapu
http://api.openweathermap.org/data/2.5/weather?units=Imperial&APPID=924783bda048569443e49dd6a03e5591&q=waingapu
Processing Record 7 of Set 5 | tiznit
http://api.openweathermap.org/data/2.5/weather?units=Imperial&APPID=924783bda048569443e49dd6a03e5591&q=tiznit
Processing Record 8 of Set 5 | ilulissat
http://api.openweathermap.org/data/2.5/weather?units=Imperial&APPID=924783bda048569443e49dd6a03e5591&q=ilulissat
Processing Record 9 of Set 5 | oruro
http://api.openweathermap.org/data/2.5/weather?units=Imperial&APPID=924783bda048569443e49dd6a03e5591&q=oruro
Processing Record 10 of Set 5 | san quintin
http://api.openweathermap.org/data/2.5/weather?units=Imperial&APPID=924783bda048569443e49dd6a03e5591&q=san%20quintin
Processing Record 11 of Set 5 | faya
http://api.openweathermap.org/data/2.5/weather?units=Imperial&APPID=924783bda048569443e49dd6a03e5591&q=faya
Processing Record 12 of Set 5 | ambilobe
http://api.openweathermap.org/data/2.5/weather?units=Imperial&APPID=924783bda048569443e49dd6a03e5591&q=ambilobe
Processing Record 13 of Set 5 | suntar
http://api.openweathermap.org/data/2.5/weather?units=Imperial&APPID=924783bda048569443e49dd6a03e5591&q=suntar
Processing Record 14 of Set 5 | dalbandin
http://api.openweathermap.org/data/2.5/weather?units=Imperial&APPID=924783bda048569443e49dd6a03e5591&q=dalbandin
Processing Record 15 of Set 5 | antiguo morelos
http://api.openweathermap.org/data/2.5/weather?units=Imperial&APPID=924783bda048569443e49dd6a03e5591&q=antiguo%20morelos
Processing Record 16 of Set 5 | east bethel
http://api.openweathermap.org/data/2.5/weather?units=Imperial&APPID=924783bda048569443e49dd6a03e5591&q=east%20bethel
Processing Record 17 of Set 5 | taksimo
http://api.openweathermap.org/data/2.5/weather?units=Imperial&APPID=924783bda048569443e49dd6a03e5591&q=taksimo
Processing Record 18 of Set 5 | faanui
http://api.openweathermap.org/data/2.5/weather?units=Imperial&APPID=924783bda048569443e49dd6a03e5591&q=faanui
Processing Record 19 of Set 5 | sur
http://api.openweathermap.org/data/2.5/weather?units=Imperial&APPID=924783bda048569443e49dd6a03e5591&q=sur
Processing Record 20 of Set 5 | mamou
http://api.openweathermap.org/data/2.5/weather?units=Imperial&APPID=924783bda048569443e49dd6a03e5591&q=mamou
Processing Record 21 of Set 5 | axim
http://api.openweathermap.org/data/2.5/weather?units=Imperial&APPID=924783bda048569443e49dd6a03e5591&q=axim
Processing Record 22 of Set 5 | kiama
http://api.openweathermap.org/data/2.5/weather?units=Imperial&APPID=924783bda048569443e49dd6a03e5591&q=kiama
Processing Record 23 of Set 5 | iqaluit
http://api.openweathermap.org/data/2.5/weather?units=Imperial&APPID=924783bda048569443e49dd6a03e5591&q=iqaluit
Processing Record 24 of Set 5 | kavieng
http://api.openweathermap.org/data/2.5/weather?units=Imperial&APPID=924783bda048569443e49dd6a03e5591&q=kavieng
Processing Record 25 of Set 5 | bodden town
http://api.openweathermap.org/data/2.5/weather?units=Imperial&APPID=924783bda048569443e49dd6a03e5591&q=bodden%20town
Processing Record 26 of Set 5 | aporawan
http://api.openweathermap.org/data/2.5/weather?units=Imperial&APPID=924783bda048569443e49dd6a03e5591&q=aporawan
Processing Record 27 of Set 5 | santa isabel do rio negro
http://api.openweathermap.org/data/2.5/weather?units=Imperial&APPID=924783bda048569443e49dd6a03e5591&q=santa%20isabel%20do%20rio%20negro
Processing Record 28 of Set 5 | hualmay
http://api.openweathermap.org/data/2.5/weather?units=Imperial&APPID=924783bda048569443e49dd6a03e5591&q=hualmay
Processing Record 29 of Set 5 | umzimvubu
http://api.openweathermap.org/data/2.5/weather?units=Imperial&APPID=924783bda048569443e49dd6a03e5591&q=umzimvubu
Processing Record 30 of Set 5 | basoko
http://api.openweathermap.org/data/2.5/weather?units=Imperial&APPID=924783bda048569443e49dd6a03e5591&q=basoko
Processing Record 31 of Set 5 | tuggurt
http://api.openweathermap.org/data/2.5/weather?units=Imperial&APPID=924783bda048569443e49dd6a03e5591&q=tuggurt
Processing Record 32 of Set 5 | padang
http://api.openweathermap.org/data/2.5/weather?units=Imperial&APPID=924783bda048569443e49dd6a03e5591&q=padang
Processing Record 33 of Set 5 | kougou
http://api.openweathermap.org/data/2.5/weather?units=Imperial&APPID=924783bda048569443e49dd6a03e5591&q=kougou
Processing Record 34 of Set 5 | kambove
http://api.openweathermap.org/data/2.5/weather?units=Imperial&APPID=924783bda048569443e49dd6a03e5591&q=kambove
Processing Record 35 of Set 5 | general roca
http://api.openweathermap.org/data/2.5/weather?units=Imperial&APPID=924783bda048569443e49dd6a03e5591&q=general%20roca
Processing Record 36 of Set 5 | la ronge
http://api.openweathermap.org/data/2.5/weather?units=Imperial&APPID=924783bda048569443e49dd6a03e5591&q=la%20ronge
Processing Record 37 of Set 5 | flin flon
http://api.openweathermap.org/data/2.5/weather?units=Imperial&APPID=924783bda048569443e49dd6a03e5591&q=flin%20flon
Processing Record 38 of Set 5 | okhotsk
http://api.openweathermap.org/data/2.5/weather?units=Imperial&APPID=924783bda048569443e49dd6a03e5591&q=okhotsk
Processing Record 39 of Set 5 | voh
http://api.openweathermap.org/data/2.5/weather?units=Imperial&APPID=924783bda048569443e49dd6a03e5591&q=voh
Processing Record 40 of Set 5 | labuhan
http://api.openweathermap.org/data/2.5/weather?units=Imperial&APPID=924783bda048569443e49dd6a03e5591&q=labuhan
Processing Record 41 of Set 5 | carnarvon
http://api.openweathermap.org/data/2.5/weather?units=Imperial&APPID=924783bda048569443e49dd6a03e5591&q=carnarvon
Processing Record 42 of Set 5 | smithers
http://api.openweathermap.org/data/2.5/weather?units=Imperial&APPID=924783bda048569443e49dd6a03e5591&q=smithers
Processing Record 43 of Set 5 | jomalig
http://api.openweathermap.org/data/2.5/weather?units=Imperial&APPID=924783bda048569443e49dd6a03e5591&q=jomalig
Processing Record 44 of Set 5 | bokspits
http://api.openweathermap.org/data/2.5/weather?units=Imperial&APPID=924783bda048569443e49dd6a03e5591&q=bokspits
Processing Record 45 of Set 5 | roald
http://api.openweathermap.org/data/2.5/weather?units=Imperial&APPID=924783bda048569443e49dd6a03e5591&q=roald
Processing Record 46 of Set 5 | deep river
http://api.openweathermap.org/data/2.5/weather?units=Imperial&APPID=924783bda048569443e49dd6a03e5591&q=deep%20river
Processing Record 47 of Set 5 | husavik
http://api.openweathermap.org/data/2.5/weather?units=Imperial&APPID=924783bda048569443e49dd6a03e5591&q=husavik
Processing Record 48 of Set 5 | tasiilaq
http://api.openweathermap.org/data/2.5/weather?units=Imperial&APPID=924783bda048569443e49dd6a03e5591&q=tasiilaq
Processing Record 49 of Set 5 | nouadhibou
http://api.openweathermap.org/data/2.5/weather?units=Imperial&APPID=924783bda048569443e49dd6a03e5591&q=nouadhibou
Processing Record 0 of Set 6 | bandundu
http://api.openweathermap.org/data/2.5/weather?units=Imperial&APPID=924783bda048569443e49dd6a03e5591&q=bandundu
Processing Record 1 of Set 6 | nanortalik
http://api.openweathermap.org/data/2.5/weather?units=Imperial&APPID=924783bda048569443e49dd6a03e5591&q=nanortalik
Processing Record 2 of Set 6 | avera

http://api.openweathermap.org/data/2.5/weather?units=Imperial&APPID=924783bda048569443e49dd6a03e5591&q=avera
Processing Record 3 of Set 6 | wuchang
http://api.openweathermap.org/data/2.5/weather?units=Imperial&APPID=924783bda048569443e49dd6a03e5591&q=wuchang
Processing Record 4 of Set 6 | kaeo
http://api.openweathermap.org/data/2.5/weather?units=Imperial&APPID=924783bda048569443e49dd6a03e5591&q=kaeo
Processing Record 5 of Set 6 | sao raimundo nonato
http://api.openweathermap.org/data/2.5/weather?units=Imperial&APPID=924783bda048569443e49dd6a03e5591&q=sao%20raimundo%20nonato
Processing Record 6 of Set 6 | umea
http://api.openweathermap.org/data/2.5/weather?units=Imperial&APPID=924783bda048569443e49dd6a03e5591&q=umea
Processing Record 7 of Set 6 | barrow
http://api.openweathermap.org/data/2.5/weather?units=Imperial&APPID=924783bda048569443e49dd6a03e5591&q=barrow
Processing Record 8 of Set 6 | doha
http://api.openweathermap.org/data/2.5/weather?units=Imperial&APPID=924783bda048569443e49dd6a03e5591&q=doha
Processing Record 9 of Set 6 | hofn
http://api.openweathermap.org/data/2.5/weather?units=Imperial&APPID=924783bda048569443e49dd6a03e5591&q=hofn
Processing Record 10 of Set 6 | alugan
http://api.openweathermap.org/data/2.5/weather?units=Imperial&APPID=924783bda048569443e49dd6a03e5591&q=alugan
Processing Record 11 of Set 6 | touros
http://api.openweathermap.org/data/2.5/weather?units=Imperial&APPID=924783bda048569443e49dd6a03e5591&q=touros
Processing Record 12 of Set 6 | vanimo
http://api.openweathermap.org/data/2.5/weather?units=Imperial&APPID=924783bda048569443e49dd6a03e5591&q=vanimo
Processing Record 13 of Set 6 | naze
http://api.openweathermap.org/data/2.5/weather?units=Imperial&APPID=924783bda048569443e49dd6a03e5591&q=naze
Processing Record 14 of Set 6 | muroto
http://api.openweathermap.org/data/2.5/weather?units=Imperial&APPID=924783bda048569443e49dd6a03e5591&q=muroto
Processing Record 15 of Set 6 | inirida
http://api.openweathermap.org/data/2.5/weather?units=Imperial&APPID=924783bda048569443e49dd6a03e5591&q=inirida
Processing Record 16 of Set 6 | bambous virieux
http://api.openweathermap.org/data/2.5/weather?units=Imperial&APPID=924783bda048569443e49dd6a03e5591&q=bambous%20virieux
Processing Record 17 of Set 6 | la reforma
http://api.openweathermap.org/data/2.5/weather?units=Imperial&APPID=924783bda048569443e49dd6a03e5591&q=la%20reforma
Processing Record 18 of Set 6 | san patricio
http://api.openweathermap.org/data/2.5/weather?units=Imperial&APPID=924783bda048569443e49dd6a03e5591&q=san%20patricio
Processing Record 19 of Set 6 | xai-xai
http://api.openweathermap.org/data/2.5/weather?units=Imperial&APPID=924783bda048569443e49dd6a03e5591&q=xai-xai
Processing Record 20 of Set 6 | brae
http://api.openweathermap.org/data/2.5/weather?units=Imperial&APPID=924783bda048569443e49dd6a03e5591&q=brae
Processing Record 21 of Set 6 | bud
http://api.openweathermap.org/data/2.5/weather?units=Imperial&APPID=924783bda048569443e49dd6a03e5591&q=bud
Processing Record 22 of Set 6 | port macquarie
http://api.openweathermap.org/data/2.5/weather?units=Imperial&APPID=924783bda048569443e49dd6a03e5591&q=port%20macquarie
Processing Record 23 of Set 6 | berlevag
http://api.openweathermap.org/data/2.5/weather?units=Imperial&APPID=924783bda048569443e49dd6a03e5591&q=berlevag
Processing Record 24 of Set 6 | hay river
http://api.openweathermap.org/data/2.5/weather?units=Imperial&APPID=924783bda048569443e49dd6a03e5591&q=hay%20river
Processing Record 25 of Set 6 | cam ranh
http://api.openweathermap.org/data/2.5/weather?units=Imperial&APPID=924783bda048569443e49dd6a03e5591&q=cam%20ranh
Processing Record 26 of Set 6 | sao joao da barra
http://api.openweathermap.org/data/2.5/weather?units=Imperial&APPID=924783bda048569443e49dd6a03e5591&q=sao%20joao%20da%20barra
Processing Record 27 of Set 6 | severo-kurilsk
http://api.openweathermap.org/data/2.5/weather?units=Imperial&APPID=924783bda048569443e49dd6a03e5591&q=severo-kurilsk
Processing Record 28 of Set 6 | new norfolk
http://api.openweathermap.org/data/2.5/weather?units=Imperial&APPID=924783bda048569443e49dd6a03e5591&q=new%20norfolk
Processing Record 29 of Set 6 | bilibino
http://api.openweathermap.org/data/2.5/weather?units=Imperial&APPID=924783bda048569443e49dd6a03e5591&q=bilibino
Processing Record 30 of Set 6 | haines junction
http://api.openweathermap.org/data/2.5/weather?units=Imperial&APPID=924783bda048569443e49dd6a03e5591&q=haines%20junction
Processing Record 31 of Set 6 | lasa
http://api.openweathermap.org/data/2.5/weather?units=Imperial&APPID=924783bda048569443e49dd6a03e5591&q=lasa
Processing Record 32 of Set 6 | bandarbeyla
http://api.openweathermap.org/data/2.5/weather?units=Imperial&APPID=924783bda048569443e49dd6a03e5591&q=bandarbeyla
Processing Record 33 of Set 6 | astana
http://api.openweathermap.org/data/2.5/weather?units=Imperial&APPID=924783bda048569443e49dd6a03e5591&q=astana
Processing Record 34 of Set 6 | huarmey
http://api.openweathermap.org/data/2.5/weather?units=Imperial&APPID=924783bda048569443e49dd6a03e5591&q=huarmey
Processing Record 35 of Set 6 | tiksi
http://api.openweathermap.org/data/2.5/weather?units=Imperial&APPID=924783bda048569443e49dd6a03e5591&q=tiksi
Processing Record 36 of Set 6 | saskylakh
http://api.openweathermap.org/data/2.5/weather?units=Imperial&APPID=924783bda048569443e49dd6a03e5591&q=saskylakh
Processing Record 37 of Set 6 | meulaboh
http://api.openweathermap.org/data/2.5/weather?units=Imperial&APPID=924783bda048569443e49dd6a03e5591&q=meulaboh
Processing Record 38 of Set 6 | bukama
http://api.openweathermap.org/data/2.5/weather?units=Imperial&APPID=924783bda048569443e49dd6a03e5591&q=bukama
Processing Record 39 of Set 6 | nikolskoye
http://api.openweathermap.org/data/2.5/weather?units=Imperial&APPID=924783bda048569443e49dd6a03e5591&q=nikolskoye
Processing Record 40 of Set 6 | congonghas
http://api.openweathermap.org/data/2.5/weather?units=Imperial&APPID=924783bda048569443e49dd6a03e5591&q=congonghas
Processing Record 41 of Set 6 | katha
http://api.openweathermap.org/data/2.5/weather?units=Imperial&APPID=924783bda048569443e49dd6a03e5591&q=katha
Processing Record 42 of Set 6 | sao jose da coroa grande
http://api.openweathermap.org/data/2.5/weather?units=Imperial&APPID=924783bda048569443e49dd6a03e5591&q=sao%20jose%20da%20coroa%20grande
Processing Record 43 of Set 6 | sharanga
http://api.openweathermap.org/data/2.5/weather?units=Imperial&APPID=924783bda048569443e49dd6a03e5591&q=sharanga
Processing Record 44 of Set 6 | bambanglipuro
http://api.openweathermap.org/data/2.5/weather?units=Imperial&APPID=924783bda048569443e49dd6a03e5591&q=bambanglipuro
Processing Record 45 of Set 6 | okha
http://api.openweathermap.org/data/2.5/weather?units=Imperial&APPID=924783bda048569443e49dd6a03e5591&q=okha
Processing Record 46 of Set 6 | kotido
http://api.openweathermap.org/data/2.5/weather?units=Imperial&APPID=924783bda048569443e49dd6a03e5591&q=kotido
Processing Record 47 of Set 6 | oleksandrivka
http://api.openweathermap.org/data/2.5/weather?units=Imperial&APPID=924783bda048569443e49dd6a03e5591&q=oleksandrivka
Processing Record 48 of Set 6 | klaebu
http://api.openweathermap.org/data/2.5/weather?units=Imperial&APPID=924783bda048569443e49dd6a03e5591&q=klaebu
Processing Record 49 of Set 6 | rancho palos verdes
http://api.openweathermap.org/data/2.5/weather?units=Imperial&APPID=924783bda048569443e49dd6a03e5591&q=rancho%20palos%20verdes
Processing Record 0 of Set 7 | richards bay
http://api.openweathermap.org/data/2.5/weather?units=Imperial&APPID=924783bda048569443e49dd6a03e5591&q=richards%20bay
Processing Record 1 of Set 7 | hyvinkaa
http://api.openweathermap.org/data/2.5/weather?units=Imperial&APPID=924783bda048569443e49dd6a03e5591&q=hyvinkaa
Processing Record 2 of Set 7 | gumrak
http://api.openweathermap.org/data/2.5/weather?units=Imperial&APPID=924783bda048569443e49dd6a03e5591&q=gumrak
Processing Record 3 of Set 7 | kruisfontein
http://api.openweathermap.org/data/2.5/weather?units=Imperial&APPID=924783bda048569443e49dd6a03e5591&q=kruisfontein
Processing Record 4 of Set 7 | mecca
http://api.openweathermap.org/data/2.5/weather?units=Imperial&APPID=924783bda048569443e49dd6a03e5591&q=mecca
Processing Record 5 of Set 7 | pangnirtung
http://api.openweathermap.org/data/2.5/weather?units=Imperial&APPID=924783bda048569443e49dd6a03e5591&q=pangnirtung
Processing Record 6 of Set 7 | gornopravdinsk
http://api.openweathermap.org/data/2.5/weather?units=Imperial&APPID=924783bda048569443e49dd6a03e5591&q=gornopravdinsk
Processing Record 7 of Set 7 | ponta delgada
http://api.openweathermap.org/data/2.5/weather?units=Imperial&APPID=924783bda048569443e49dd6a03e5591&q=ponta%20delgada
Processing Record 8 of Set 7 | griffith
http://api.openweathermap.org/data/2.5/weather?units=Imperial&APPID=924783bda048569443e49dd6a03e5591&q=griffith
Processing Record 9 of Set 7 | baykit
http://api.openweathermap.org/data/2.5/weather?units=Imperial&APPID=924783bda048569443e49dd6a03e5591&q=baykit
Processing Record 10 of Set 7 | mitsamiouli
http://api.openweathermap.org/data/2.5/weather?units=Imperial&APPID=924783bda048569443e49dd6a03e5591&q=mitsamiouli
Processing Record 11 of Set 7 | sumedang
http://api.openweathermap.org/data/2.5/weather?units=Imperial&APPID=924783bda048569443e49dd6a03e5591&q=sumedang
Processing Record 12 of Set 7 | vaitupu
http://api.openweathermap.org/data/2.5/weather?units=Imperial&APPID=924783bda048569443e49dd6a03e5591&q=vaitupu
City not found. Skipping...
Processing Record 13 of Set 7 | dunedin
http://api.openweathermap.org/data/2.5/weather?units=Imperial&APPID=924783bda048569443e49dd6a03e5591&q=dunedin
Processing Record 14 of Set 7 | dankov
http://api.openweathermap.org/data/2.5/weather?units=Imperial&APPID=924783bda048569443e49dd6a03e5591&q=dankov
Processing Record 15 of Set 7 | santa maria da vitoria

Processing Record 29 of Set 8 | el balyana
http://api.openweathermap.org/data/2.5/weather?units=Imperial&APPID=924783bda048569443e49dd6a03e5591&q=el%20balyana

Processing Record 30 of Set 8 | ban nahin
http://api.openweathermap.org/data/2.5/weather?units=Imperial&APPID=924783bda048569443e49dd6a03e5591&q=ban%20nahin

Processing Record 31 of Set 8 | ranong
http://api.openweathermap.org/data/2.5/weather?units=Imperial&APPID=924783bda048569443e49dd6a03e5591&q=ranong

Processing Record 32 of Set 8 | udachnyy
http://api.openweathermap.org/data/2.5/weather?units=Imperial&APPID=924783bda048569443e49dd6a03e5591&q=udachnyy

Processing Record 33 of Set 8 | nachingwea
http://api.openweathermap.org/data/2.5/weather?units=Imperial&APPID=924783bda048569443e49dd6a03e5591&q=nachingwea

Processing Record 34 of Set 8 | tianpeng
http://api.openweathermap.org/data/2.5/weather?units=Imperial&APPID=924783bda048569443e49dd6a03e5591&q=tianpeng

Processing Record 35 of Set 8 | bestobe
http://api.openweathermap.org/data/2.5/weather?units=Imperial&APPID=924783bda048569443e49dd6a03e5591&q=bestobe

Processing Record 36 of Set 8 | thinadhoo
http://api.openweathermap.org/data/2.5/weather?units=Imperial&APPID=924783bda048569443e49dd6a03e5591&q=thinadhoo

Processing Record 37 of Set 8 | beira
http://api.openweathermap.org/data/2.5/weather?units=Imperial&APPID=924783bda048569443e49dd6a03e5591&q=beira

Processing Record 38 of Set 8 | ngunguru
http://api.openweathermap.org/data/2.5/weather?units=Imperial&APPID=924783bda048569443e49dd6a03e5591&q=ngunguru

Processing Record 39 of Set 8 | hamilton
http://api.openweathermap.org/data/2.5/weather?units=Imperial&APPID=924783bda048569443e49dd6a03e5591&q=hamilton

Processing Record 40 of Set 8 | los llanos de aridane
http://api.openweathermap.org/data/2.5/weather?units=Imperial&APPID=924783bda048569443e49dd6a03e5591&q=los%20llanos%20de%20aridane

Processing Record 41 of Set 8 | baiyin
http://api.openweathermap.org/data/2.5/weather?units=Imperial&APPID=924783bda048569443e49dd6a03e5591&q=baiyin

Processing Record 42 of Set 8 | esmeraldas
http://api.openweathermap.org/data/2.5/weather?units=Imperial&APPID=924783bda048569443e49dd6a03e5591&q=esmeraldas

Processing Record 43 of Set 8 | cayenne
http://api.openweathermap.org/data/2.5/weather?units=Imperial&APPID=924783bda048569443e49dd6a03e5591&q=cayenne

Processing Record 44 of Set 8 | barranca
http://api.openweathermap.org/data/2.5/weather?units=Imperial&APPID=924783bda048569443e49dd6a03e5591&q=barranca

Processing Record 45 of Set 8 | annaka
http://api.openweathermap.org/data/2.5/weather?units=Imperial&APPID=924783bda048569443e49dd6a03e5591&q=annaka

Processing Record 46 of Set 8 | tarabuco
http://api.openweathermap.org/data/2.5/weather?units=Imperial&APPID=924783bda048569443e49dd6a03e5591&q=tarabuco

Processing Record 47 of Set 8 | bairiki
http://api.openweathermap.org/data/2.5/weather?units=Imperial&APPID=924783bda048569443e49dd6a03e5591&q=bairiki

Processing Record 48 of Set 8 | wanning
http://api.openweathermap.org/data/2.5/weather?units=Imperial&APPID=924783bda048569443e49dd6a03e5591&q=wanning

Processing Record 49 of Set 8 | darhan
http://api.openweathermap.org/data/2.5/weather?units=Imperial&APPID=924783bda048569443e49dd6a03e5591&q=darhan

Processing Record 0 of Set 9 | sentyabrskiy
http://api.openweathermap.org/data/2.5/weather?units=Imperial&APPID=924783bda048569443e49dd6a03e5591&q=sentyabrskiy

Processing Record 1 of Set 9 | dire dawa
http://api.openweathermap.org/data/2.5/weather?units=Imperial&APPID=924783bda048569443e49dd6a03e5591&q=dire%20dawa

Processing Record 2 of Set 9 | boyolangu
http://api.openweathermap.org/data/2.5/weather?units=Imperial&APPID=924783bda048569443e49dd6a03e5591&q=boyolangu

Processing Record 3 of Set 9 | san bartolome de tirajana
http://api.openweathermap.org/data/2.5/weather?units=Imperial&APPID=924783bda048569443e49dd6a03e5591&q=san%20bartolome%20de%20tirajana

Processing Record 4 of Set 9 | lichuan
http://api.openweathermap.org/data/2.5/weather?units=Imperial&APPID=924783bda048569443e49dd6a03e5591&q=lichuan

Processing Record 5 of Set 9 | chiang klang
http://api.openweathermap.org/data/2.5/weather?units=Imperial&APPID=924783bda048569443e49dd6a03e5591&q=chiang%20klang

Processing Record 6 of Set 9 | boralday
http://api.openweathermap.org/data/2.5/weather?units=Imperial&APPID=924783bda048569443e49dd6a03e5591&q=boralday

Processing Record 7 of Set 9 | kahului
http://api.openweathermap.org/data/2.5/weather?units=Imperial&APPID=924783bda048569443e49dd6a03e5591&q=kahului

Processing Record 8 of Set 9 | marsabit
http://api.openweathermap.org/data/2.5/weather?units=Imperial&APPID=924783bda048569443e49dd6a03e5591&q=marsabit

Processing Record 9 of Set 9 | beringovskiy
http://api.openweathermap.org/data/2.5/weather?units=Imperial&APPID=924783bda048569443e49dd6a03e5591&q=beringovskiy

Processing Record 10 of Set 9 | labuan
http://api.openweathermap.org/data/2.5/weather?units=Imperial&APPID=924783bda048569443e49dd6a03e5591&q=labuan

Processing Record 11 of Set 9 | odweyne
http://api.openweathermap.org/data/2.5/weather?units=Imperial&APPID=924783bda048569443e49dd6a03e5591&q=odweyne

Processing Record 12 of Set 9 | ancud
http://api.openweathermap.org/data/2.5/weather?units=Imperial&APPID=924783bda048569443e49dd6a03e5591&q=ancud

Processing Record 13 of Set 9 | saint-augustin
http://api.openweathermap.org/data/2.5/weather?units=Imperial&APPID=924783bda048569443e49dd6a03e5591&q=saint-augustin

Processing Record 14 of Set 9 | nguiu
http://api.openweathermap.org/data/2.5/weather?units=Imperial&APPID=924783bda048569443e49dd6a03e5591&q=nguiu

Processing Record 15 of Set 9 | igarka
http://api.openweathermap.org/data/2.5/weather?units=Imperial&APPID=924783bda048569443e49dd6a03e5591&q=igarka

Processing Record 16 of Set 9 | shimoda
http://api.openweathermap.org/data/2.5/weather?units=Imperial&APPID=924783bda048569443e49dd6a03e5591&q=shimoda

Processing Record 17 of Set 9 | havoysund
http://api.openweathermap.org/data/2.5/weather?units=Imperial&APPID=924783bda048569443e49dd6a03e5591&q=havoysund

Processing Record 18 of Set 9 | monduli
http://api.openweathermap.org/data/2.5/weather?units=Imperial&APPID=924783bda048569443e49dd6a03e5591&q=monduli

Processing Record 19 of Set 9 | anchorage
http://api.openweathermap.org/data/2.5/weather?units=Imperial&APPID=924783bda048569443e49dd6a03e5591&q=anchorage

Processing Record 20 of Set 9 | adrar
http://api.openweathermap.org/data/2.5/weather?units=Imperial&APPID=924783bda048569443e49dd6a03e5591&q=adrar

Processing Record 21 of Set 9 | lompoc
http://api.openweathermap.org/data/2.5/weather?units=Imperial&APPID=924783bda048569443e49dd6a03e5591&q=lompoc

Processing Record 22 of Set 9 | iracoubo
http://api.openweathermap.org/data/2.5/weather?units=Imperial&APPID=924783bda048569443e49dd6a03e5591&q=iracoubo

Processing Record 23 of Set 9 | kavaratti
http://api.openweathermap.org/data/2.5/weather?units=Imperial&APPID=924783bda048569443e49dd6a03e5591&q=kavaratti

Processing Record 24 of Set 9 | cabo san lucas
http://api.openweathermap.org/data/2.5/weather?units=Imperial&APPID=924783bda048569443e49dd6a03e5591&q=cabo%20san%20lucas

Processing Record 25 of Set 9 | batagay
http://api.openweathermap.org/data/2.5/weather?units=Imperial&APPID=924783bda048569443e49dd6a03e5591&q=batagay

Processing Record 26 of Set 9 | naliya
http://api.openweathermap.org/data/2.5/weather?units=Imperial&APPID=924783bda048569443e49dd6a03e5591&q=naliya

Processing Record 27 of Set 9 | karratha
http://api.openweathermap.org/data/2.5/weather?units=Imperial&APPID=924783bda048569443e49dd6a03e5591&q=karratha

Processing Record 28 of Set 9 | laguna
http://api.openweathermap.org/data/2.5/weather?units=Imperial&APPID=924783bda048569443e49dd6a03e5591&q=laguna

Processing Record 29 of Set 9 | port elizabeth
http://api.openweathermap.org/data/2.5/weather?units=Imperial&APPID=924783bda048569443e49dd6a03e5591&q=port%20elizabeth

Processing Record 30 of Set 9 | mehamn
http://api.openweathermap.org/data/2.5/weather?units=Imperial&APPID=924783bda048569443e49dd6a03e5591&q=mehamn

Processing Record 31 of Set 9 | san-pedro
http://api.openweathermap.org/data/2.5/weather?units=Imperial&APPID=924783bda048569443e49dd6a03e5591&q=san-pedro

Processing Record 32 of Set 9 | mayumba
http://api.openweathermap.org/data/2.5/weather?units=Imperial&APPID=924783bda048569443e49dd6a03e5591&q=mayumba

Processing Record 33 of Set 9 | rosarito
http://api.openweathermap.org/data/2.5/weather?units=Imperial&APPID=924783bda048569443e49dd6a03e5591&q=rosarito

Processing Record 34 of Set 9 | turkmenabat
http://api.openweathermap.org/data/2.5/weather?units=Imperial&APPID=924783bda048569443e49dd6a03e5591&q=turkmenabat

Processing Record 35 of Set 9 | kununurra
http://api.openweathermap.org/data/2.5/weather?units=Imperial&APPID=924783bda048569443e49dd6a03e5591&q=kununurra

Processing Record 36 of Set 9 | saleaula
http://api.openweathermap.org/data/2.5/weather?units=Imperial&APPID=924783bda048569443e49dd6a03e5591&q=saleaula

Processing Record 37 of Set 9 | eyl
http://api.openweathermap.org/data/2.5/weather?units=Imperial&APPID=924783bda048569443e49dd6a03e5591&q=eyl

Processing Record 38 of Set 9 | awjilah
http://api.openweathermap.org/data/2.5/weather?units=Imperial&APPID=924783bda048569443e49dd6a03e5591&q=awjilah

Processing Record 39 of Set 9 | ahuimanu
http://api.openweathermap.org/data/2.5/weather?units=Imperial&APPID=924783bda048569443e49dd6a03e5591&q=ahuimanu

Processing Record 40 of Set 9 | sorland
http://api.openweathermap.org/data/2.5/weather?units=Imperial&APPID=924783bda048569443e49dd6a03e5591&q=sorland

Processing Record 41 of Set 9 | adwa
http://api.openweathermap.org/data/2.5/weather?units=Imperial&APPID=924783bda048569443e49dd6a03e5591&q=adwa

Processing Record 42 of Set 9 | itahari

http://api.openweathermap.org/data/2.5/weather?units=Imperial&APPID=924783bda048569443e49dd6a03e5591&q=itahari
Processing Record 43 of Set 9 | muros
http://api.openweathermap.org/data/2.5/weather?units=Imperial&APPID=924783bda048569443e49dd6a03e5591&q=muros
Processing Record 44 of Set 9 | arlit
http://api.openweathermap.org/data/2.5/weather?units=Imperial&APPID=924783bda048569443e49dd6a03e5591&q=arlit
Processing Record 45 of Set 9 | sezze
http://api.openweathermap.org/data/2.5/weather?units=Imperial&APPID=924783bda048569443e49dd6a03e5591&q=sezze
Processing Record 46 of Set 9 | senanga
http://api.openweathermap.org/data/2.5/weather?units=Imperial&APPID=924783bda048569443e49dd6a03e5591&q=senanga
Processing Record 47 of Set 9 | botngard
http://api.openweathermap.org/data/2.5/weather?units=Imperial&APPID=924783bda048569443e49dd6a03e5591&q=botngard
Processing Record 48 of Set 9 | ngukurr
http://api.openweathermap.org/data/2.5/weather?units=Imperial&APPID=924783bda048569443e49dd6a03e5591&q=ngukurr
Processing Record 49 of Set 9 | karkaralinsk
http://api.openweathermap.org/data/2.5/weather?units=Imperial&APPID=924783bda048569443e49dd6a03e5591&q=karkaralinsk
Processing Record 0 of Set 10 | anadyr
http://api.openweathermap.org/data/2.5/weather?units=Imperial&APPID=924783bda048569443e49dd6a03e5591&q=anadyr
Processing Record 1 of Set 10 | kuche
http://api.openweathermap.org/data/2.5/weather?units=Imperial&APPID=924783bda048569443e49dd6a03e5591&q=kuche
Processing Record 2 of Set 10 | chagda
http://api.openweathermap.org/data/2.5/weather?units=Imperial&APPID=924783bda048569443e49dd6a03e5591&q=chagda
Processing Record 3 of Set 10 | altamira
http://api.openweathermap.org/data/2.5/weather?units=Imperial&APPID=924783bda048569443e49dd6a03e5591&q=altamira
Processing Record 4 of Set 10 | nuuk
http://api.openweathermap.org/data/2.5/weather?units=Imperial&APPID=924783bda048569443e49dd6a03e5591&q=nuuk
Processing Record 5 of Set 10 | krasnoselkup
http://api.openweathermap.org/data/2.5/weather?units=Imperial&APPID=924783bda048569443e49dd6a03e5591&q=krasnoselkup
Processing Record 6 of Set 10 | aden
http://api.openweathermap.org/data/2.5/weather?units=Imperial&APPID=924783bda048569443e49dd6a03e5591&q=aden
Processing Record 7 of Set 10 | san rafael
http://api.openweathermap.org/data/2.5/weather?units=Imperial&APPID=924783bda048569443e49dd6a03e5591&q=san%20rafael
Processing Record 8 of Set 10 | morti
http://api.openweathermap.org/data/2.5/weather?units=Imperial&APPID=924783bda048569443e49dd6a03e5591&q=morti
Processing Record 9 of Set 10 | te anau
http://api.openweathermap.org/data/2.5/weather?units=Imperial&APPID=924783bda048569443e49dd6a03e5591&q=te%20anau
Processing Record 10 of Set 10 | nalvo
http://api.openweathermap.org/data/2.5/weather?units=Imperial&APPID=924783bda048569443e49dd6a03e5591&q=nalvo
Processing Record 11 of Set 10 | aflu
http://api.openweathermap.org/data/2.5/weather?units=Imperial&APPID=924783bda048569443e49dd6a03e5591&q=aflu
Processing Record 12 of Set 10 | zachagansk
http://api.openweathermap.org/data/2.5/weather?units=Imperial&APPID=924783bda048569443e49dd6a03e5591&q=zachagansk
Processing Record 13 of Set 10 | pangai
http://api.openweathermap.org/data/2.5/weather?units=Imperial&APPID=924783bda048569443e49dd6a03e5591&q=pangai
Processing Record 14 of Set 10 | krasnyy chikoy
http://api.openweathermap.org/data/2.5/weather?units=Imperial&APPID=924783bda048569443e49dd6a03e5591&q=krasnyy%20chikoy
Processing Record 15 of Set 10 | santa isabel
http://api.openweathermap.org/data/2.5/weather?units=Imperial&APPID=924783bda048569443e49dd6a03e5591&q=santa%20isabel
Processing Record 16 of Set 10 | cabrera
http://api.openweathermap.org/data/2.5/weather?units=Imperial&APPID=924783bda048569443e49dd6a03e5591&q=cabrera
Processing Record 17 of Set 10 | swift current
http://api.openweathermap.org/data/2.5/weather?units=Imperial&APPID=924783bda048569443e49dd6a03e5591&q=swift%20current
Processing Record 18 of Set 10 | buraydah
http://api.openweathermap.org/data/2.5/weather?units=Imperial&APPID=924783bda048569443e49dd6a03e5591&q=buraydah
Processing Record 19 of Set 10 | omsukchan
http://api.openweathermap.org/data/2.5/weather?units=Imperial&APPID=924783bda048569443e49dd6a03e5591&q=omsukchan
Processing Record 20 of Set 10 | jacareacanga
http://api.openweathermap.org/data/2.5/weather?units=Imperial&APPID=924783bda048569443e49dd6a03e5591&q=jacareacanga
Processing Record 21 of Set 10 | rolim de moura
http://api.openweathermap.org/data/2.5/weather?units=Imperial&APPID=924783bda048569443e49dd6a03e5591&q=rolim%20de%20moura
Processing Record 22 of Set 10 | new ulm
http://api.openweathermap.org/data/2.5/weather?units=Imperial&APPID=924783bda048569443e49dd6a03e5591&q=new%20ulm
Processing Record 23 of Set 10 | mackay
http://api.openweathermap.org/data/2.5/weather?units=Imperial&APPID=924783bda048569443e49dd6a03e5591&q=mackay
Processing Record 24 of Set 10 | curup
http://api.openweathermap.org/data/2.5/weather?units=Imperial&APPID=924783bda048569443e49dd6a03e5591&q=curup
Processing Record 25 of Set 10 | dwarka
http://api.openweathermap.org/data/2.5/weather?units=Imperial&APPID=924783bda048569443e49dd6a03e5591&q=dwarka
Processing Record 26 of Set 10 | ila
http://api.openweathermap.org/data/2.5/weather?units=Imperial&APPID=924783bda048569443e49dd6a03e5591&q=ila
Processing Record 27 of Set 10 | alexandria
http://api.openweathermap.org/data/2.5/weather?units=Imperial&APPID=924783bda048569443e49dd6a03e5591&q=alexandria
Processing Record 28 of Set 10 | vostok
http://api.openweathermap.org/data/2.5/weather?units=Imperial&APPID=924783bda048569443e49dd6a03e5591&q=vostok
Processing Record 29 of Set 10 | neepawa
http://api.openweathermap.org/data/2.5/weather?units=Imperial&APPID=924783bda048569443e49dd6a03e5591&q=neepawa
Processing Record 30 of Set 10 | gaya
http://api.openweathermap.org/data/2.5/weather?units=Imperial&APPID=924783bda048569443e49dd6a03e5591&q=gaya
Processing Record 31 of Set 10 | praia
http://api.openweathermap.org/data/2.5/weather?units=Imperial&APPID=924783bda048569443e49dd6a03e5591&q=praia
Processing Record 32 of Set 10 | byron bay
http://api.openweathermap.org/data/2.5/weather?units=Imperial&APPID=924783bda048569443e49dd6a03e5591&q=byron%20bay
Processing Record 33 of Set 10 | saldanha
http://api.openweathermap.org/data/2.5/weather?units=Imperial&APPID=924783bda048569443e49dd6a03e5591&q=saldanha
Processing Record 34 of Set 10 | flinders
http://api.openweathermap.org/data/2.5/weather?units=Imperial&APPID=924783bda048569443e49dd6a03e5591&q=flinders
Processing Record 35 of Set 10 | ishigaki
http://api.openweathermap.org/data/2.5/weather?units=Imperial&APPID=924783bda048569443e49dd6a03e5591&q=ishigaki
Processing Record 36 of Set 10 | talnakh
http://api.openweathermap.org/data/2.5/weather?units=Imperial&APPID=924783bda048569443e49dd6a03e5591&q=talnakh
Processing Record 37 of Set 10 | havre-saint-pierre
http://api.openweathermap.org/data/2.5/weather?units=Imperial&APPID=924783bda048569443e49dd6a03e5591&q=havre-saint-pierre
Processing Record 38 of Set 10 | kindu
http://api.openweathermap.org/data/2.5/weather?units=Imperial&APPID=924783bda048569443e49dd6a03e5591&q=kindu
Processing Record 39 of Set 10 | kabansk
http://api.openweathermap.org/data/2.5/weather?units=Imperial&APPID=924783bda048569443e49dd6a03e5591&q=kabansk
Processing Record 40 of Set 10 | kudahuvadhoo
http://api.openweathermap.org/data/2.5/weather?units=Imperial&APPID=924783bda048569443e49dd6a03e5591&q=kudahuvadhoo
Processing Record 41 of Set 10 | hope
http://api.openweathermap.org/data/2.5/weather?units=Imperial&APPID=924783bda048569443e49dd6a03e5591&q=hope
Processing Record 42 of Set 10 | lolua
http://api.openweathermap.org/data/2.5/weather?units=Imperial&APPID=924783bda048569443e49dd6a03e5591&q=lolua
Processing Record 43 of Set 10 | vila franca do campo
http://api.openweathermap.org/data/2.5/weather?units=Imperial&APPID=924783bda048569443e49dd6a03e5591&q=vila%20franca%20do%20campo
Processing Record 44 of Set 10 | annau
http://api.openweathermap.org/data/2.5/weather?units=Imperial&APPID=924783bda048569443e49dd6a03e5591&q=annau
Processing Record 45 of Set 10 | aybak
http://api.openweathermap.org/data/2.5/weather?units=Imperial&APPID=924783bda048569443e49dd6a03e5591&q=aybak
Processing Record 46 of Set 10 | santa cruz
http://api.openweathermap.org/data/2.5/weather?units=Imperial&APPID=924783bda048569443e49dd6a03e5591&q=santa%20cruz
Processing Record 47 of Set 10 | tucurui
http://api.openweathermap.org/data/2.5/weather?units=Imperial&APPID=924783bda048569443e49dd6a03e5591&q=tucurui
Processing Record 48 of Set 10 | listowel
http://api.openweathermap.org/data/2.5/weather?units=Imperial&APPID=924783bda048569443e49dd6a03e5591&q=listowel
Processing Record 49 of Set 10 | elliot
http://api.openweathermap.org/data/2.5/weather?units=Imperial&APPID=924783bda048569443e49dd6a03e5591&q=elliot
Processing Record 0 of Set 11 | brownsville
http://api.openweathermap.org/data/2.5/weather?units=Imperial&APPID=924783bda048569443e49dd6a03e5591&q=brownsville
Processing Record 1 of Set 11 | nantucket
http://api.openweathermap.org/data/2.5/weather?units=Imperial&APPID=924783bda048569443e49dd6a03e5591&q=nantucket
Processing Record 2 of Set 11 | lvov
http://api.openweathermap.org/data/2.5/weather?units=Imperial&APPID=924783bda048569443e49dd6a03e5591&q=lvov
Processing Record 3 of Set 11 | pochutla
http://api.openweathermap.org/data/2.5/weather?units=Imperial&APPID=924783bda048569443e49dd6a03e5591&q=pochutla
Processing Record 4 of Set 11 | port blair
http://api.openweathermap.org/data/2.5/weather?units=Imperial&APPID=924783bda048569443e49dd6a03e5591&q=port%20blair
Processing Record 5 of Set 11 | tyumentsevo
http://api.openweathermap.org/data/2.5/weather?units=Imperial&APPID=924783bda048569443e49dd6a03e5591&q=tyumentsevo

Processing Record 6 of Set 11 | kamenskoye
http://api.openweathermap.org/data/2.5/weather?units=Imperial&APPID=924783bda048569443e49dd6a03e5591&q=kamenskoye

Processing Record 7 of Set 11 | eydhafushi
http://api.openweathermap.org/data/2.5/weather?units=Imperial&APPID=924783bda048569443e49dd6a03e5591&q=eydhafushi

Processing Record 8 of Set 11 | belmonte
http://api.openweathermap.org/data/2.5/weather?units=Imperial&APPID=924783bda048569443e49dd6a03e5591&q=belmonte

Processing Record 9 of Set 11 | port hawkesbury
http://api.openweathermap.org/data/2.5/weather?units=Imperial&APPID=924783bda048569443e49dd6a03e5591&q=port%20hawkesbury

Processing Record 10 of Set 11 | castrillon
http://api.openweathermap.org/data/2.5/weather?units=Imperial&APPID=924783bda048569443e49dd6a03e5591&q=castrillon

Processing Record 11 of Set 11 | milkovo
http://api.openweathermap.org/data/2.5/weather?units=Imperial&APPID=924783bda048569443e49dd6a03e5591&q=milkovo

Processing Record 12 of Set 11 | santa maria
http://api.openweathermap.org/data/2.5/weather?units=Imperial&APPID=924783bda048569443e49dd6a03e5591&q=santa%20maria

Processing Record 13 of Set 11 | mahanoro
http://api.openweathermap.org/data/2.5/weather?units=Imperial&APPID=924783bda048569443e49dd6a03e5591&q=mahanoro

Processing Record 14 of Set 11 | susehri
http://api.openweathermap.org/data/2.5/weather?units=Imperial&APPID=924783bda048569443e49dd6a03e5591&q=susehri

Processing Record 15 of Set 11 | sao miguel do araguaia
http://api.openweathermap.org/data/2.5/weather?units=Imperial&APPID=924783bda048569443e49dd6a03e5591&q=sao%20miguel%20do%20araguaia

Processing Record 16 of Set 11 | bilma
http://api.openweathermap.org/data/2.5/weather?units=Imperial&APPID=924783bda048569443e49dd6a03e5591&q=bilma

Processing Record 17 of Set 11 | alamor
http://api.openweathermap.org/data/2.5/weather?units=Imperial&APPID=924783bda048569443e49dd6a03e5591&q=alamor

Processing Record 18 of Set 11 | lagoa
http://api.openweathermap.org/data/2.5/weather?units=Imperial&APPID=924783bda048569443e49dd6a03e5591&q=lagoa

Processing Record 19 of Set 11 | nemuro
http://api.openweathermap.org/data/2.5/weather?units=Imperial&APPID=924783bda048569443e49dd6a03e5591&q=nemuro

Processing Record 20 of Set 11 | jinchang
http://api.openweathermap.org/data/2.5/weather?units=Imperial&APPID=924783bda048569443e49dd6a03e5591&q=jinchang

Processing Record 21 of Set 11 | lupiro
http://api.openweathermap.org/data/2.5/weather?units=Imperial&APPID=924783bda048569443e49dd6a03e5591&q=lupiro

Processing Record 22 of Set 11 | elbistan
http://api.openweathermap.org/data/2.5/weather?units=Imperial&APPID=924783bda048569443e49dd6a03e5591&q=elbistan

Processing Record 23 of Set 11 | savonlinna
http://api.openweathermap.org/data/2.5/weather?units=Imperial&APPID=924783bda048569443e49dd6a03e5591&q=savonlinna

Processing Record 24 of Set 11 | lidorikion
http://api.openweathermap.org/data/2.5/weather?units=Imperial&APPID=924783bda048569443e49dd6a03e5591&q=lidorikion

Processing Record 25 of Set 11 | louisbourg
http://api.openweathermap.org/data/2.5/weather?units=Imperial&APPID=924783bda048569443e49dd6a03e5591&q=louisbourg

Processing Record 26 of Set 11 | yeppoon
http://api.openweathermap.org/data/2.5/weather?units=Imperial&APPID=924783bda048569443e49dd6a03e5591&q=yeppoon

Processing Record 27 of Set 11 | pacajus
http://api.openweathermap.org/data/2.5/weather?units=Imperial&APPID=924783bda048569443e49dd6a03e5591&q=pacajus

Processing Record 28 of Set 11 | umm durman
http://api.openweathermap.org/data/2.5/weather?units=Imperial&APPID=924783bda048569443e49dd6a03e5591&q=umm%20durman

Processing Record 29 of Set 11 | aklavik
http://api.openweathermap.org/data/2.5/weather?units=Imperial&APPID=924783bda048569443e49dd6a03e5591&q=aklavik

Processing Record 30 of Set 11 | tongliao
http://api.openweathermap.org/data/2.5/weather?units=Imperial&APPID=924783bda048569443e49dd6a03e5591&q=tongliao

Processing Record 31 of Set 11 | abha
http://api.openweathermap.org/data/2.5/weather?units=Imperial&APPID=924783bda048569443e49dd6a03e5591&q=abha

Processing Record 32 of Set 11 | zhumadian
http://api.openweathermap.org/data/2.5/weather?units=Imperial&APPID=924783bda048569443e49dd6a03e5591&q=zhumadian

Processing Record 33 of Set 11 | kirovskiy
http://api.openweathermap.org/data/2.5/weather?units=Imperial&APPID=924783bda048569443e49dd6a03e5591&q=kirovskiy

Processing Record 34 of Set 11 | prince albert
http://api.openweathermap.org/data/2.5/weather?units=Imperial&APPID=924783bda048569443e49dd6a03e5591&q=prince%20albert

Processing Record 35 of Set 11 | knysna
http://api.openweathermap.org/data/2.5/weather?units=Imperial&APPID=924783bda048569443e49dd6a03e5591&q=knysna

Processing Record 36 of Set 11 | grand forks
http://api.openweathermap.org/data/2.5/weather?units=Imperial&APPID=924783bda048569443e49dd6a03e5591&q=grand%20forks

Processing Record 37 of Set 11 | vyartsilya
http://api.openweathermap.org/data/2.5/weather?units=Imperial&APPID=924783bda048569443e49dd6a03e5591&q=vyartsilya

Processing Record 38 of Set 11 | saint-jerome
http://api.openweathermap.org/data/2.5/weather?units=Imperial&APPID=924783bda048569443e49dd6a03e5591&q=saint-jerome

Processing Record 39 of Set 11 | templin
http://api.openweathermap.org/data/2.5/weather?units=Imperial&APPID=924783bda048569443e49dd6a03e5591&q=templin

Processing Record 40 of Set 11 | cheuskiny
http://api.openweathermap.org/data/2.5/weather?units=Imperial&APPID=924783bda048569443e49dd6a03e5591&q=cheuskiny

Processing Record 41 of Set 11 | buala
http://api.openweathermap.org/data/2.5/weather?units=Imperial&APPID=924783bda048569443e49dd6a03e5591&q=buala

Processing Record 42 of Set 11 | borovskoy
http://api.openweathermap.org/data/2.5/weather?units=Imperial&APPID=924783bda048569443e49dd6a03e5591&q=borovskoy

Processing Record 43 of Set 11 | hobyo
http://api.openweathermap.org/data/2.5/weather?units=Imperial&APPID=924783bda048569443e49dd6a03e5591&q=hobyo

Processing Record 44 of Set 11 | sao felix do xingu
http://api.openweathermap.org/data/2.5/weather?units=Imperial&APPID=924783bda048569443e49dd6a03e5591&q=sao%20felix%20do%20xingu

Processing Record 45 of Set 11 | cumra
http://api.openweathermap.org/data/2.5/weather?units=Imperial&APPID=924783bda048569443e49dd6a03e5591&q=cumra

Processing Record 46 of Set 11 | novobiryusinskiy
http://api.openweathermap.org/data/2.5/weather?units=Imperial&APPID=924783bda048569443e49dd6a03e5591&q=novobiryusinskiy

Processing Record 47 of Set 11 | yulara
http://api.openweathermap.org/data/2.5/weather?units=Imperial&APPID=924783bda048569443e49dd6a03e5591&q=yulara

Processing Record 48 of Set 11 | shakawe
http://api.openweathermap.org/data/2.5/weather?units=Imperial&APPID=924783bda048569443e49dd6a03e5591&q=shakawe

Processing Record 49 of Set 11 | oran
http://api.openweathermap.org/data/2.5/weather?units=Imperial&APPID=924783bda048569443e49dd6a03e5591&q=oran

Processing Record 0 of Set 12 | lukovetskiy
http://api.openweathermap.org/data/2.5/weather?units=Imperial&APPID=924783bda048569443e49dd6a03e5591&q=lukovetskiy

Processing Record 1 of Set 12 | bengkulu
http://api.openweathermap.org/data/2.5/weather?units=Imperial&APPID=924783bda048569443e49dd6a03e5591&q=bengkulu

Processing Record 2 of Set 12 | mataram
http://api.openweathermap.org/data/2.5/weather?units=Imperial&APPID=924783bda048569443e49dd6a03e5591&q=mataram

Processing Record 3 of Set 12 | sangar
http://api.openweathermap.org/data/2.5/weather?units=Imperial&APPID=924783bda048569443e49dd6a03e5591&q=sangar

Processing Record 4 of Set 12 | oxford
http://api.openweathermap.org/data/2.5/weather?units=Imperial&APPID=924783bda048569443e49dd6a03e5591&q=oxford

Processing Record 5 of Set 12 | nanakuli
http://api.openweathermap.org/data/2.5/weather?units=Imperial&APPID=924783bda048569443e49dd6a03e5591&q=nanakuli

Processing Record 6 of Set 12 | taylor
http://api.openweathermap.org/data/2.5/weather?units=Imperial&APPID=924783bda048569443e49dd6a03e5591&q=taylor

Processing Record 7 of Set 12 | saurimo
http://api.openweathermap.org/data/2.5/weather?units=Imperial&APPID=924783bda048569443e49dd6a03e5591&q=saurimo

Processing Record 8 of Set 12 | erenhot
http://api.openweathermap.org/data/2.5/weather?units=Imperial&APPID=924783bda048569443e49dd6a03e5591&q=erenhot

Processing Record 9 of Set 12 | puerto baquerizo moreno
http://api.openweathermap.org/data/2.5/weather?units=Imperial&APPID=924783bda048569443e49dd6a03e5591&q=puerto%20baquerizo%20moreno

Processing Record 10 of Set 12 | karaton
http://api.openweathermap.org/data/2.5/weather?units=Imperial&APPID=924783bda048569443e49dd6a03e5591&q=karaton

Processing Record 11 of Set 12 | champerico
http://api.openweathermap.org/data/2.5/weather?units=Imperial&APPID=924783bda048569443e49dd6a03e5591&q=champerico

Processing Record 12 of Set 12 | luena
http://api.openweathermap.org/data/2.5/weather?units=Imperial&APPID=924783bda048569443e49dd6a03e5591&q=luena

Processing Record 13 of Set 12 | fria
http://api.openweathermap.org/data/2.5/weather?units=Imperial&APPID=924783bda048569443e49dd6a03e5591&q=fria

Processing Record 14 of Set 12 | buchanan
http://api.openweathermap.org/data/2.5/weather?units=Imperial&APPID=924783bda048569443e49dd6a03e5591&q=buchanan

Processing Record 15 of Set 12 | ust-ishim
http://api.openweathermap.org/data/2.5/weather?units=Imperial&APPID=924783bda048569443e49dd6a03e5591&q=ust-ishim

Processing Record 16 of Set 12 | calcutta
http://api.openweathermap.org/data/2.5/weather?units=Imperial&APPID=924783bda048569443e49dd6a03e5591&q=calcutta

Processing Record 17 of Set 12 | andros town
http://api.openweathermap.org/data/2.5/weather?units=Imperial&APPID=924783bda048569443e49dd6a03e5591&q=andros%20town

Processing Record 18 of Set 12 | hovd
http://api.openweathermap.org/data/2.5/weather?units=Imperial&APPID=924783bda048569443e49dd6a03e5591&q=hovd

Processing Record 19 of Set 12 | farafangana

http://api.openweathermap.org/data/2.5/weather?units=Imperial&APPID=924783bda048569443e49dd6a03e5591&q=farafangana
Processing Record 20 of Set 12 | santiago
http://api.openweathermap.org/data/2.5/weather?units=Imperial&APPID=924783bda048569443e49dd6a03e5591&q=santiago
Processing Record 21 of Set 12 | satitoa
http://api.openweathermap.org/data/2.5/weather?units=Imperial&APPID=924783bda048569443e49dd6a03e5591&q=satitoa
City not found. Skipping...
Processing Record 22 of Set 12 | tabulbah
http://api.openweathermap.org/data/2.5/weather?units=Imperial&APPID=924783bda048569443e49dd6a03e5591&q=tabulbah
City not found. Skipping...
Processing Record 23 of Set 12 | kabare
http://api.openweathermap.org/data/2.5/weather?units=Imperial&APPID=924783bda048569443e49dd6a03e5591&q=kabare
Processing Record 24 of Set 12 | cabatuan
http://api.openweathermap.org/data/2.5/weather?units=Imperial&APPID=924783bda048569443e49dd6a03e5591&q=cabatuan
Processing Record 25 of Set 12 | verkhniye sergi
http://api.openweathermap.org/data/2.5/weather?units=Imperial&APPID=924783bda048569443e49dd6a03e5591&q=verkhniye%20sergi
Processing Record 26 of Set 12 | kuandian
http://api.openweathermap.org/data/2.5/weather?units=Imperial&APPID=924783bda048569443e49dd6a03e5591&q=kuandian
Processing Record 27 of Set 12 | pacific grove
http://api.openweathermap.org/data/2.5/weather?units=Imperial&APPID=924783bda048569443e49dd6a03e5591&q=pacific%20grove
Processing Record 28 of Set 12 | taoudenni
http://api.openweathermap.org/data/2.5/weather?units=Imperial&APPID=924783bda048569443e49dd6a03e5591&q=taoudenni
Processing Record 29 of Set 12 | rio gallegos
http://api.openweathermap.org/data/2.5/weather?units=Imperial&APPID=924783bda048569443e49dd6a03e5591&q=rio%20gallegos
Processing Record 30 of Set 12 | oshikango
http://api.openweathermap.org/data/2.5/weather?units=Imperial&APPID=924783bda048569443e49dd6a03e5591&q=oshikango
Processing Record 31 of Set 12 | porbandar
http://api.openweathermap.org/data/2.5/weather?units=Imperial&APPID=924783bda048569443e49dd6a03e5591&q=porbandar
Processing Record 32 of Set 12 | aruppukkottai
http://api.openweathermap.org/data/2.5/weather?units=Imperial&APPID=924783bda048569443e49dd6a03e5591&q=aruppukkottai
Processing Record 33 of Set 12 | malwan
http://api.openweathermap.org/data/2.5/weather?units=Imperial&APPID=924783bda048569443e49dd6a03e5591&q=malwan
Processing Record 34 of Set 12 | konstantinovka
http://api.openweathermap.org/data/2.5/weather?units=Imperial&APPID=924783bda048569443e49dd6a03e5591&q=konstantinovka
Processing Record 35 of Set 12 | juegang
http://api.openweathermap.org/data/2.5/weather?units=Imperial&APPID=924783bda048569443e49dd6a03e5591&q=juegang
Processing Record 36 of Set 12 | gizo
http://api.openweathermap.org/data/2.5/weather?units=Imperial&APPID=924783bda048569443e49dd6a03e5591&q=gizo
Processing Record 37 of Set 12 | bargal
http://api.openweathermap.org/data/2.5/weather?units=Imperial&APPID=924783bda048569443e49dd6a03e5591&q=bargal
Processing Record 38 of Set 12 | angoram
http://api.openweathermap.org/data/2.5/weather?units=Imperial&APPID=924783bda048569443e49dd6a03e5591&q=angoram
Processing Record 39 of Set 12 | skalistyy
http://api.openweathermap.org/data/2.5/weather?units=Imperial&APPID=924783bda048569443e49dd6a03e5591&q=skalistyy
Processing Record 40 of Set 12 | birjand
http://api.openweathermap.org/data/2.5/weather?units=Imperial&APPID=924783bda048569443e49dd6a03e5591&q=birjand
Processing Record 41 of Set 12 | aguimes
http://api.openweathermap.org/data/2.5/weather?units=Imperial&APPID=924783bda048569443e49dd6a03e5591&q=aguimes
Processing Record 42 of Set 12 | petropavlovsk-kamchatskiy
http://api.openweathermap.org/data/2.5/weather?units=Imperial&APPID=924783bda048569443e49dd6a03e5591&q=petropavlovsk-kamchatskiy
Processing Record 43 of Set 12 | birsk
http://api.openweathermap.org/data/2.5/weather?units=Imperial&APPID=924783bda048569443e49dd6a03e5591&q=birsk
Processing Record 44 of Set 12 | dzaoudzi
http://api.openweathermap.org/data/2.5/weather?units=Imperial&APPID=924783bda048569443e49dd6a03e5591&q=dzaoudzi
Processing Record 45 of Set 12 | melton
http://api.openweathermap.org/data/2.5/weather?units=Imperial&APPID=924783bda048569443e49dd6a03e5591&q=melton
Processing Record 46 of Set 12 | klaksvik
http://api.openweathermap.org/data/2.5/weather?units=Imperial&APPID=924783bda048569443e49dd6a03e5591&q=klaksvik
Processing Record 47 of Set 12 | northam
http://api.openweathermap.org/data/2.5/weather?units=Imperial&APPID=924783bda048569443e49dd6a03e5591&q=northam
Processing Record 48 of Set 12 | crab hill
http://api.openweathermap.org/data/2.5/weather?units=Imperial&APPID=924783bda048569443e49dd6a03e5591&q=crab%20hill
Processing Record 49 of Set 12 | alekseyevsk
http://api.openweathermap.org/data/2.5/weather?units=Imperial&APPID=924783bda048569443e49dd6a03e5591&q=alekseyevsk
Processing Record 0 of Set 13 | rumoi
http://api.openweathermap.org/data/2.5/weather?units=Imperial&APPID=924783bda048569443e49dd6a03e5591&q=rumoi
Processing Record 1 of Set 13 | shebunino
http://api.openweathermap.org/data/2.5/weather?units=Imperial&APPID=924783bda048569443e49dd6a03e5591&q=shebunino
Processing Record 2 of Set 13 | prabumulih
http://api.openweathermap.org/data/2.5/weather?units=Imperial&APPID=924783bda048569443e49dd6a03e5591&q=prabumulih
Processing Record 3 of Set 13 | karpogory
http://api.openweathermap.org/data/2.5/weather?units=Imperial&APPID=924783bda048569443e49dd6a03e5591&q=karpogory
Processing Record 4 of Set 13 | strelka
http://api.openweathermap.org/data/2.5/weather?units=Imperial&APPID=924783bda048569443e49dd6a03e5591&q=strelka
Processing Record 5 of Set 13 | turan
http://api.openweathermap.org/data/2.5/weather?units=Imperial&APPID=924783bda048569443e49dd6a03e5591&q=turan
Processing Record 6 of Set 13 | chiredzi
http://api.openweathermap.org/data/2.5/weather?units=Imperial&APPID=924783bda048569443e49dd6a03e5591&q=chiredzi
Processing Record 7 of Set 13 | torbat-e jam
http://api.openweathermap.org/data/2.5/weather?units=Imperial&APPID=924783bda048569443e49dd6a03e5591&q=torbat-e%20jam
Processing Record 8 of Set 13 | khormuj
http://api.openweathermap.org/data/2.5/weather?units=Imperial&APPID=924783bda048569443e49dd6a03e5591&q=khormuj
Processing Record 9 of Set 13 | uncia
http://api.openweathermap.org/data/2.5/weather?units=Imperial&APPID=924783bda048569443e49dd6a03e5591&q=uncia
Processing Record 10 of Set 13 | morehead
http://api.openweathermap.org/data/2.5/weather?units=Imperial&APPID=924783bda048569443e49dd6a03e5591&q=morehead
Processing Record 11 of Set 13 | manuel doblado
http://api.openweathermap.org/data/2.5/weather?units=Imperial&APPID=924783bda048569443e49dd6a03e5591&q=manuel%20doblado
Processing Record 12 of Set 13 | sabancuy
http://api.openweathermap.org/data/2.5/weather?units=Imperial&APPID=924783bda048569443e49dd6a03e5591&q=sabancuy
Processing Record 13 of Set 13 | lampazos de naranjo
http://api.openweathermap.org/data/2.5/weather?units=Imperial&APPID=924783bda048569443e49dd6a03e5591&q=lampazos%20de%20naranjo
Processing Record 14 of Set 13 | pokrovsk
http://api.openweathermap.org/data/2.5/weather?units=Imperial&APPID=924783bda048569443e49dd6a03e5591&q=pokrovsk
Processing Record 15 of Set 13 | mrirt
http://api.openweathermap.org/data/2.5/weather?units=Imperial&APPID=924783bda048569443e49dd6a03e5591&q=mrirt
Processing Record 16 of Set 13 | wailuku
http://api.openweathermap.org/data/2.5/weather?units=Imperial&APPID=924783bda048569443e49dd6a03e5591&q=wailuku
Processing Record 17 of Set 13 | brignoles
http://api.openweathermap.org/data/2.5/weather?units=Imperial&APPID=924783bda048569443e49dd6a03e5591&q=brignoles
Processing Record 18 of Set 13 | beloha
http://api.openweathermap.org/data/2.5/weather?units=Imperial&APPID=924783bda048569443e49dd6a03e5591&q=beloha
Processing Record 19 of Set 13 | debre tabor
http://api.openweathermap.org/data/2.5/weather?units=Imperial&APPID=924783bda048569443e49dd6a03e5591&q=debre%20tabor

Data Retrieval Complete

In [16]:

```
[REDACTED]
```

Out[16]: City 616
Cloudiness 616
Country 616
Date 616
Humidity 616
Lat 616
Lng 616
Max Temp 616
Wind Speed 616
dtype: int64

In [17]: # Display the City Data Frame
city_data_pd.head()

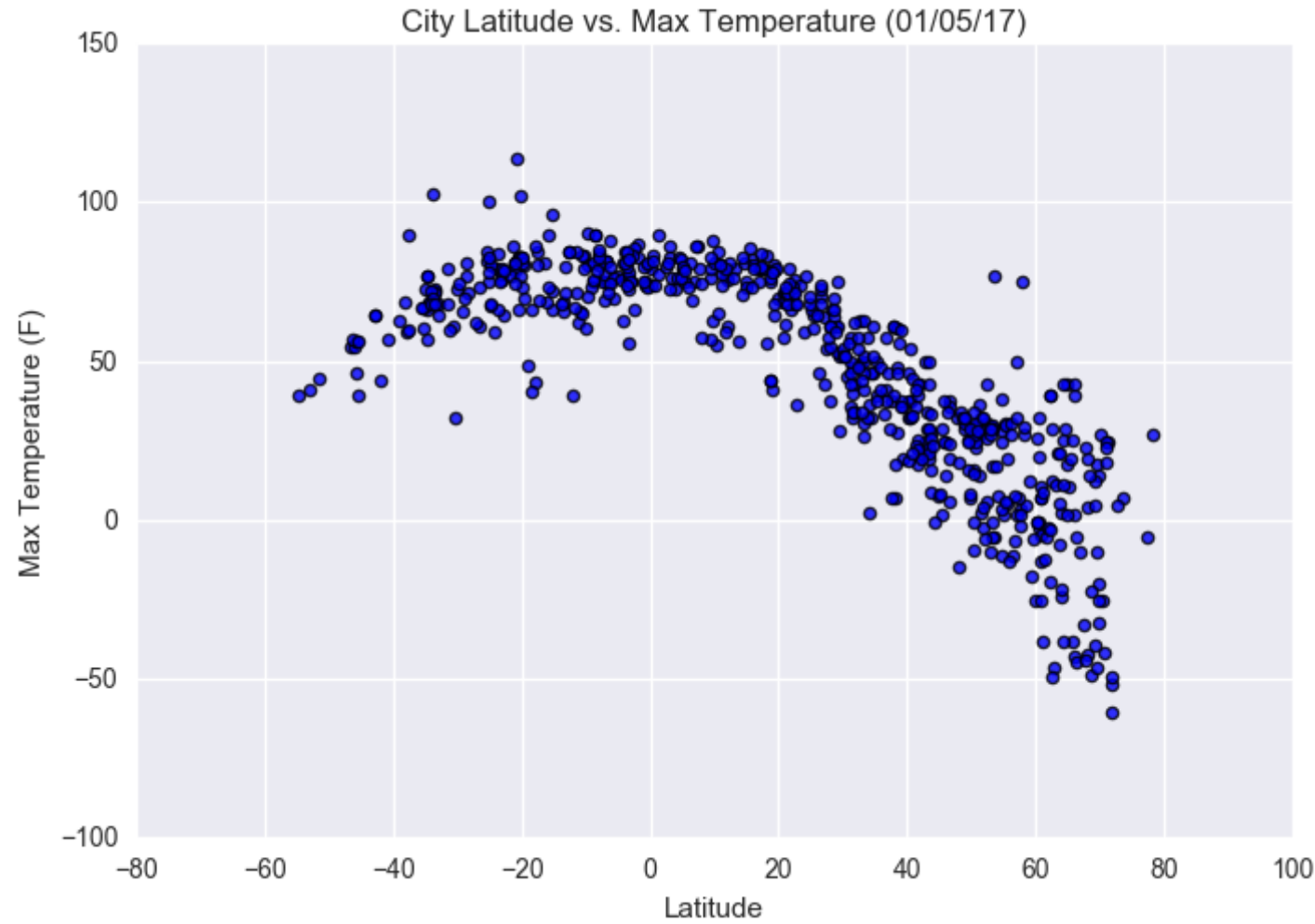
Out[17]:

	City	Cloudiness	Country	Date	Humidity	Lat	Lng	Max Temp	Wind Speed
0	longyearbyen	75	SJ	1483588200	73	78.22	15.64	26.6	19.46
1	asau	0	RO	1483592400	59	46.43	26.40	37.4	14.99
2	hartselle	1	US	1483592280	86	34.44	-86.94	32.0	3.36
3	komsomolskiy	40	UZ	1483592400	80	40.43	71.72	37.4	3.36
4	kapaa	90	US	1483592160	88	22.08	-159.32	71.6	17.22

Latitude vs Temperature Plot

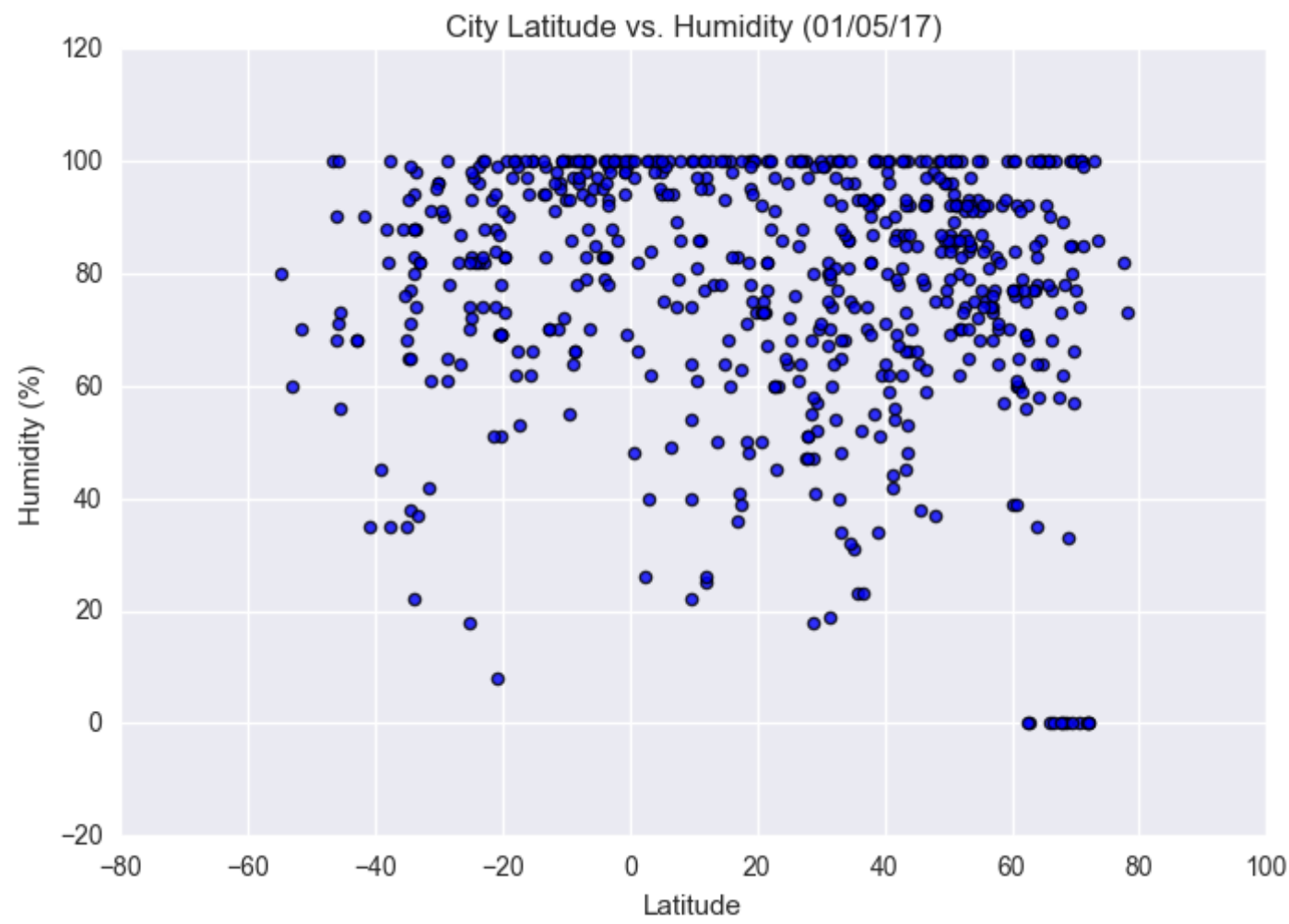
In [18]:

```
[REDACTED]
```



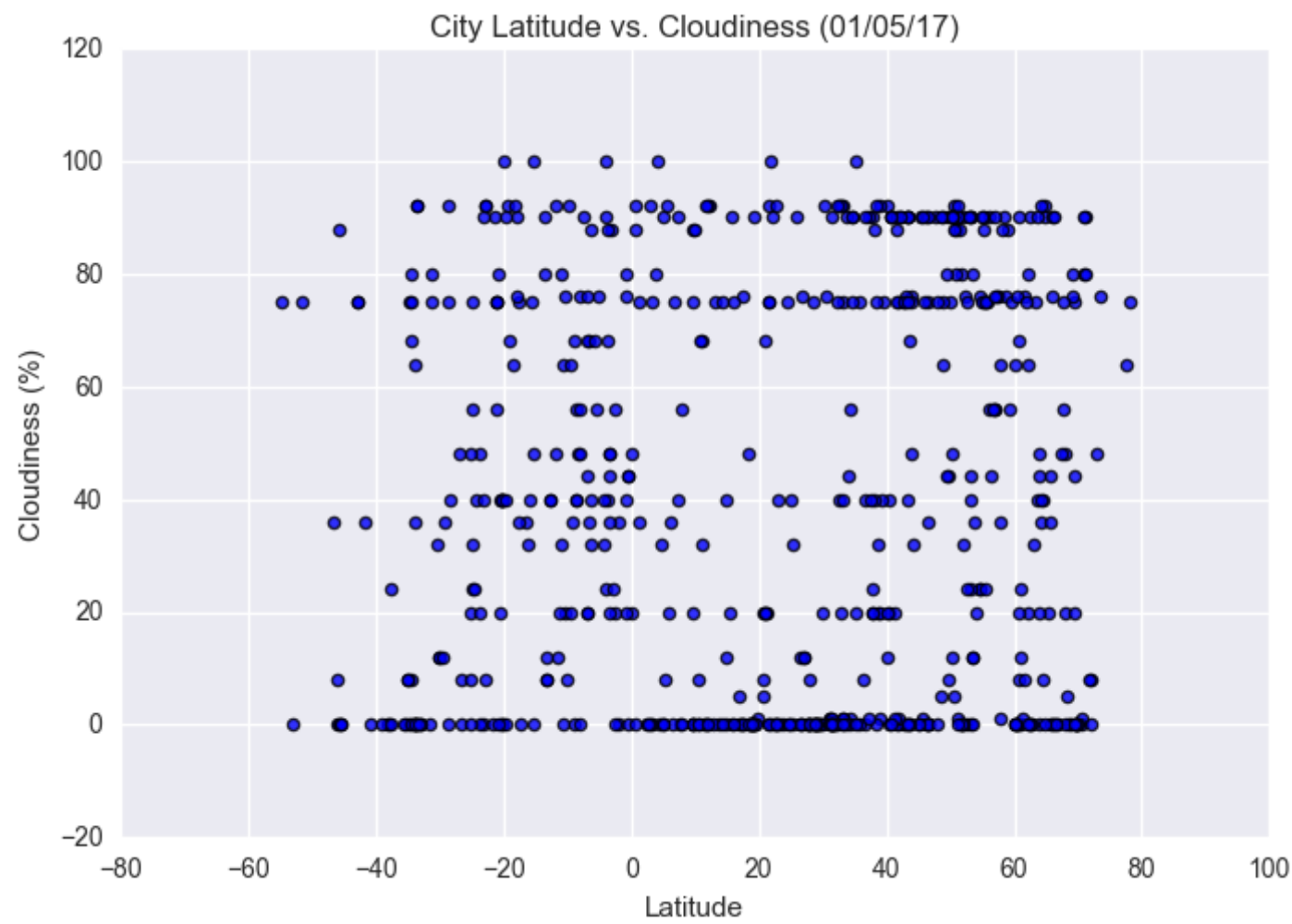

Latitude vs. Humidity Plot

In [19]:



Latitude vs. Cloudiness Plot

In [20]:



Latitude vs. Wind Speed Plot

In [21]:

```

# Create a scatter plot of Wind Speed vs. Latitude
fig = plt.figure(figsize=(10, 8))
ax = fig.gca()
ax.scatter(Latitude, WindSpeed)
ax.set_xlabel('Latitude')
ax.set_ylabel('Wind Speed (mph)')
ax.set_title('City Latitude vs. Wind Speed (01/05/17)')
plt.show()
```

