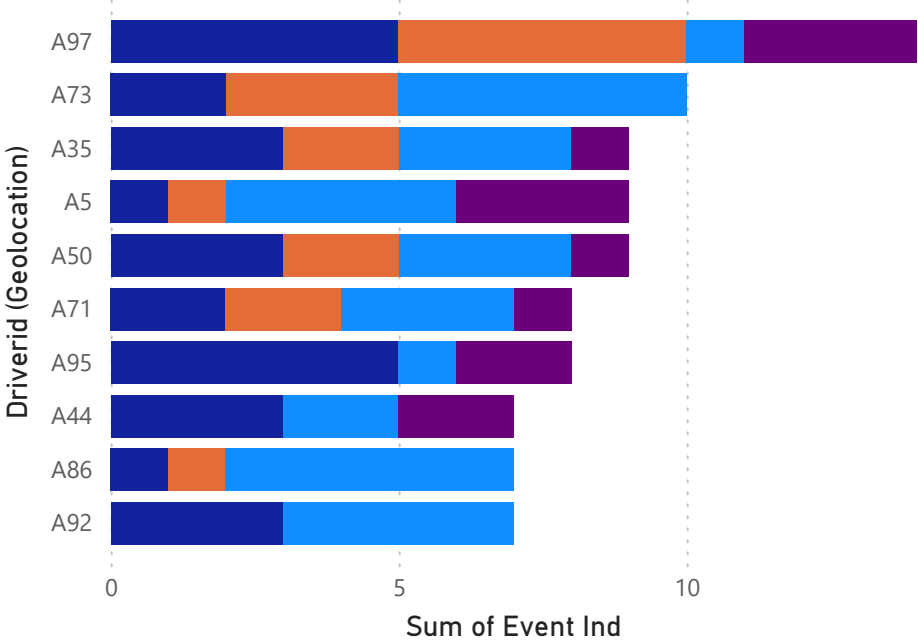
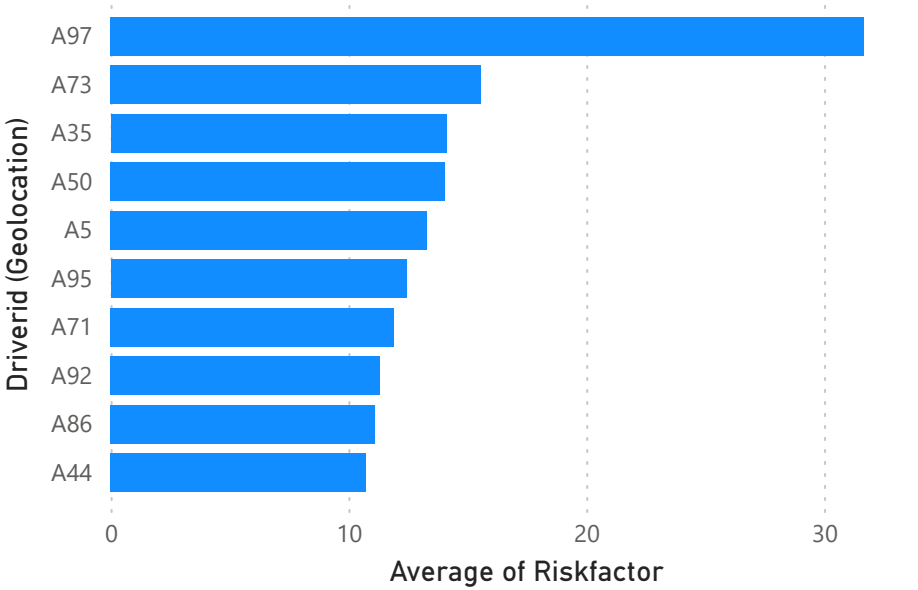


Sum of Event Ind by Driverid (Geolocation) and Event

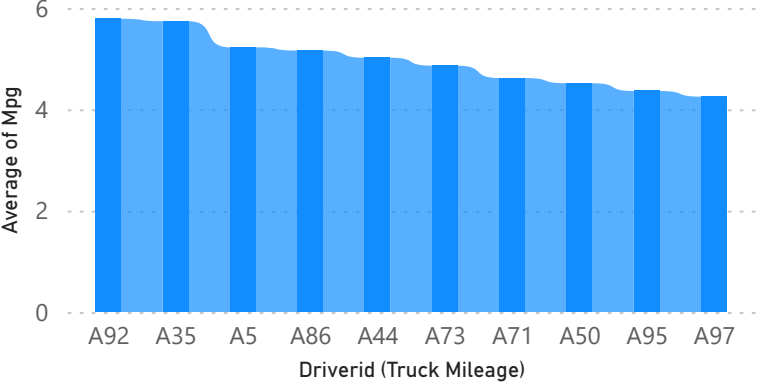
Event lane departure overspeed unsafe following ... unsafe tail dis...



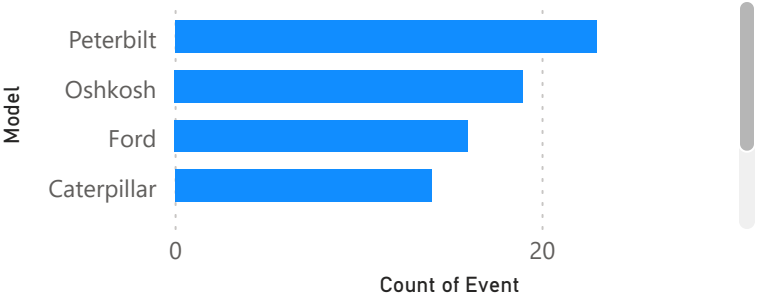
Average of Riskfactor by Driverid (Geolocation)



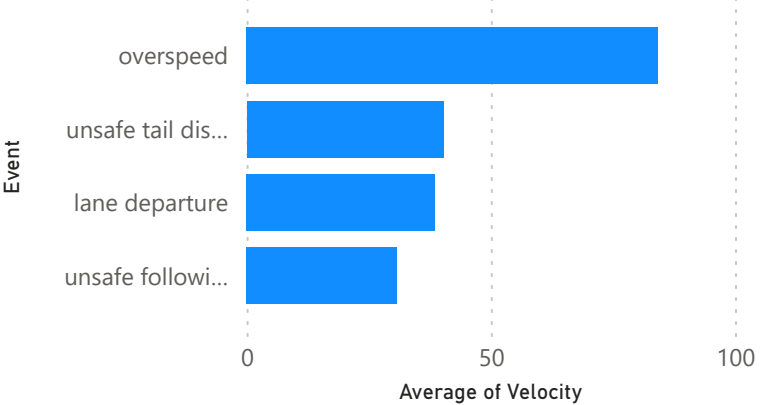
Average of Mpg by Driverid (Truck Mileage)



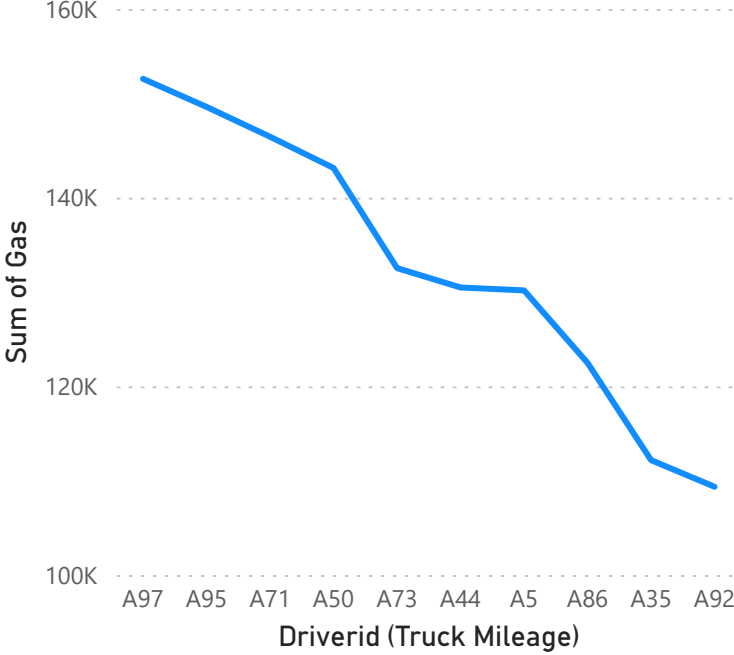
Count of Event by Model



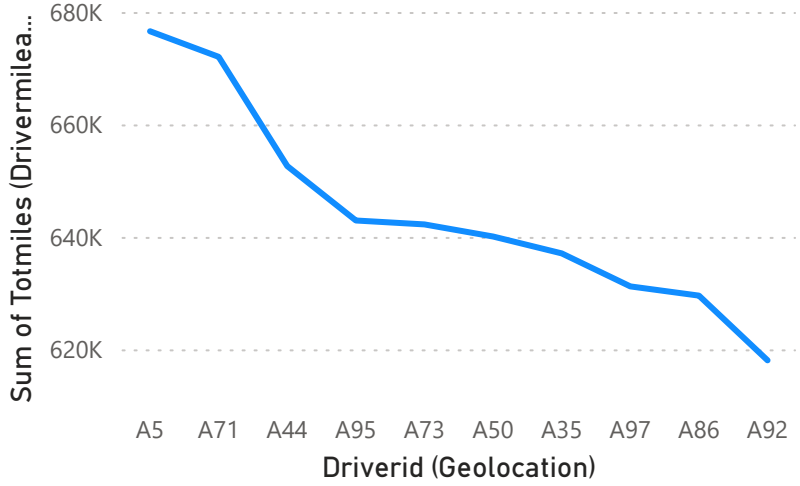
Average of Velocity by Event



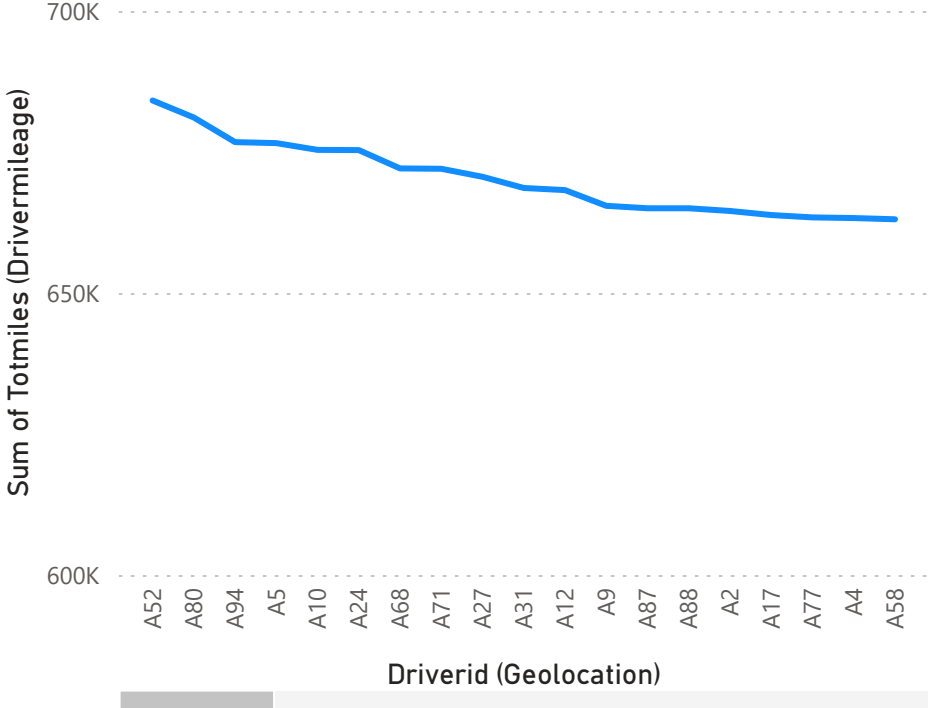
Sum of Gas by Driverid (Truck Mileage)



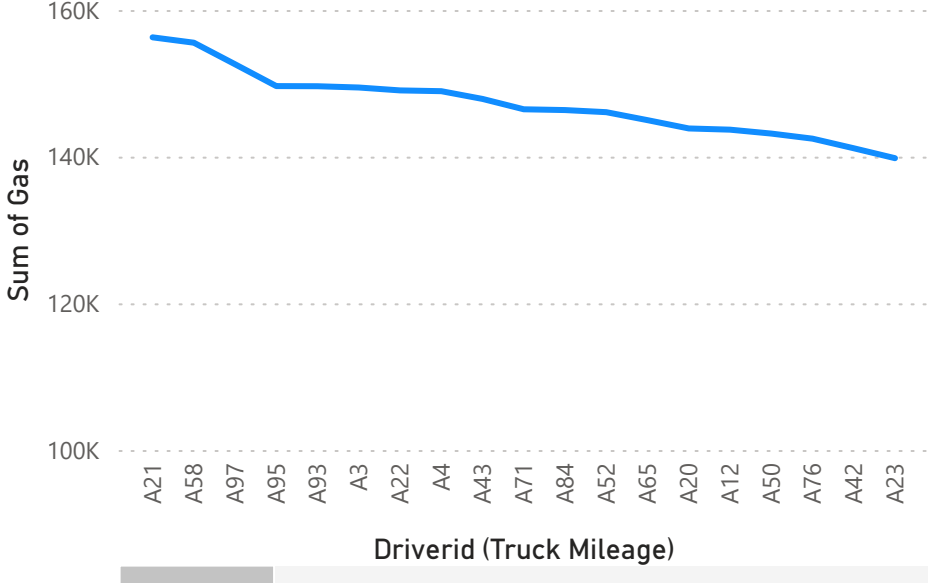
Sum of Totmiles (Drivermileage) by Driverid (Geolocation)



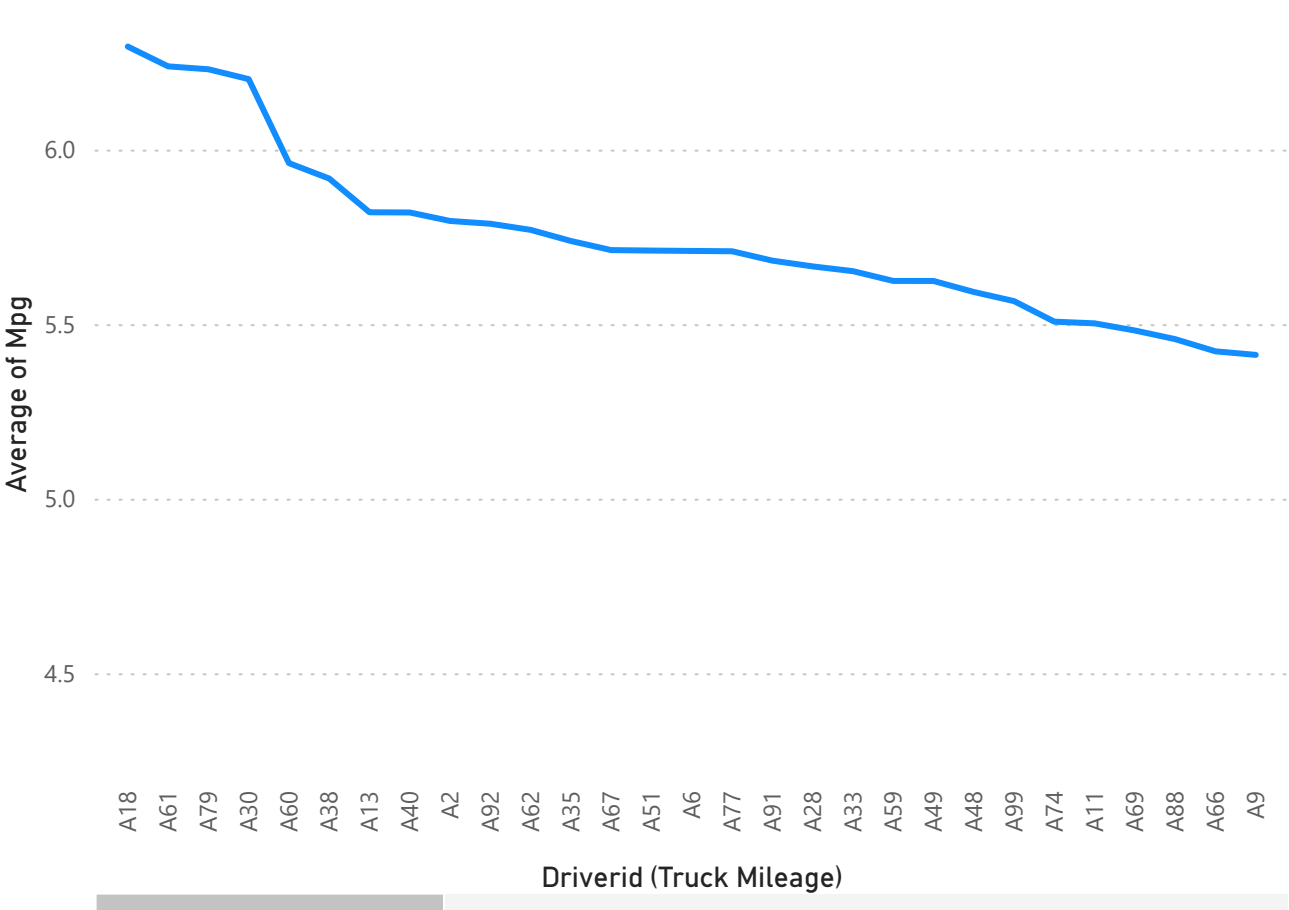
Sum of Totmiles (Drivermileage) by Driverid (Geolocation)



Sum of Gas by Driverid (Truck Mileage)




Average of Mpg by Driverid (Truck Mileage)

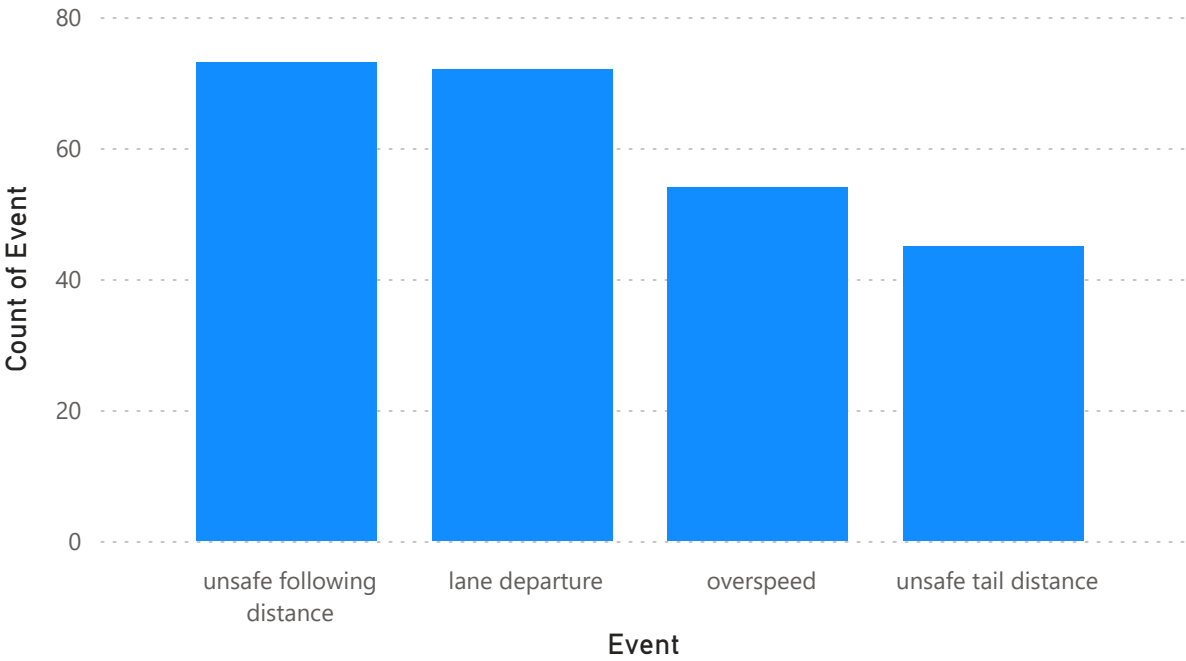


Count of Event by City

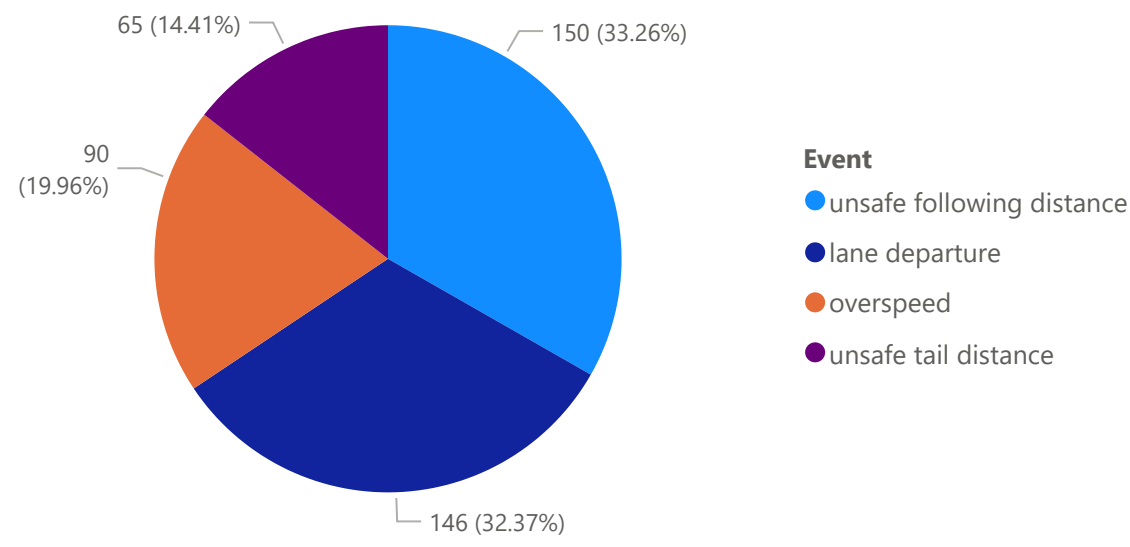
Count of Event by City



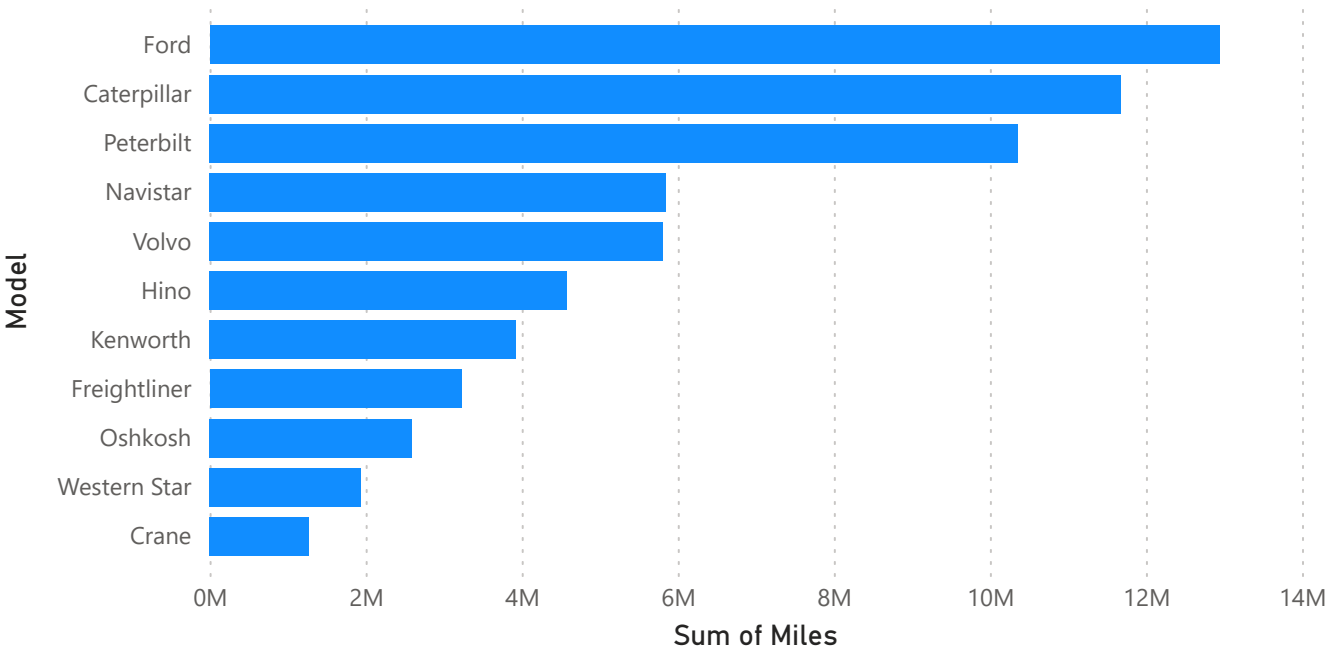
Count of Event by Event



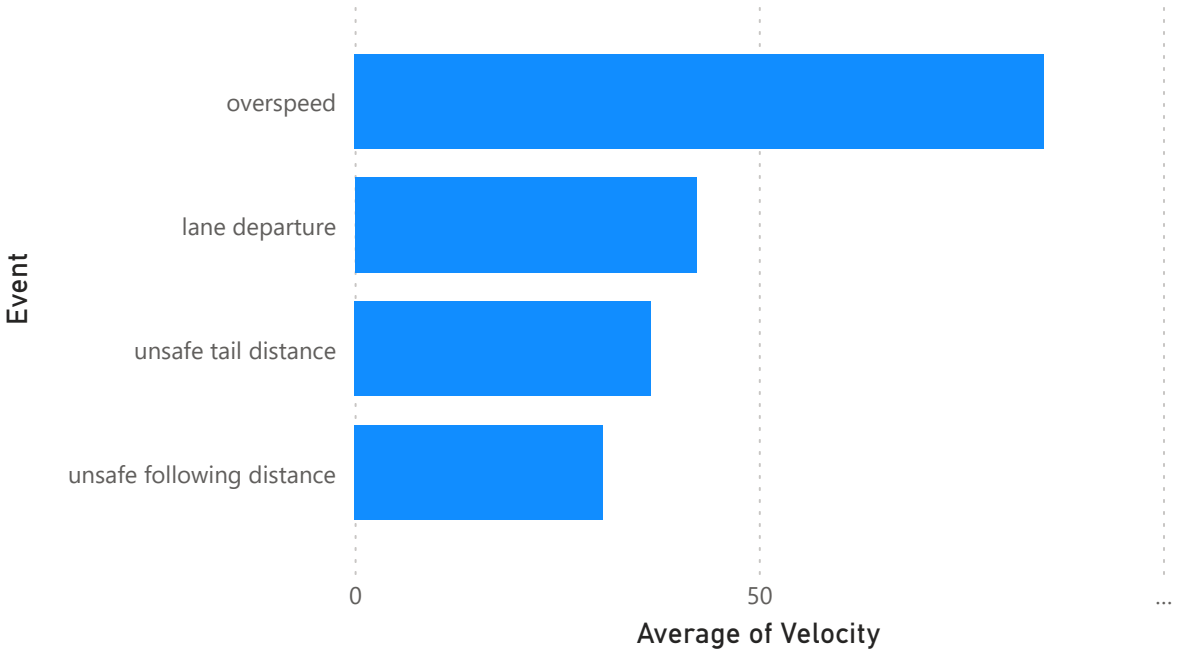
Count of Event by Event



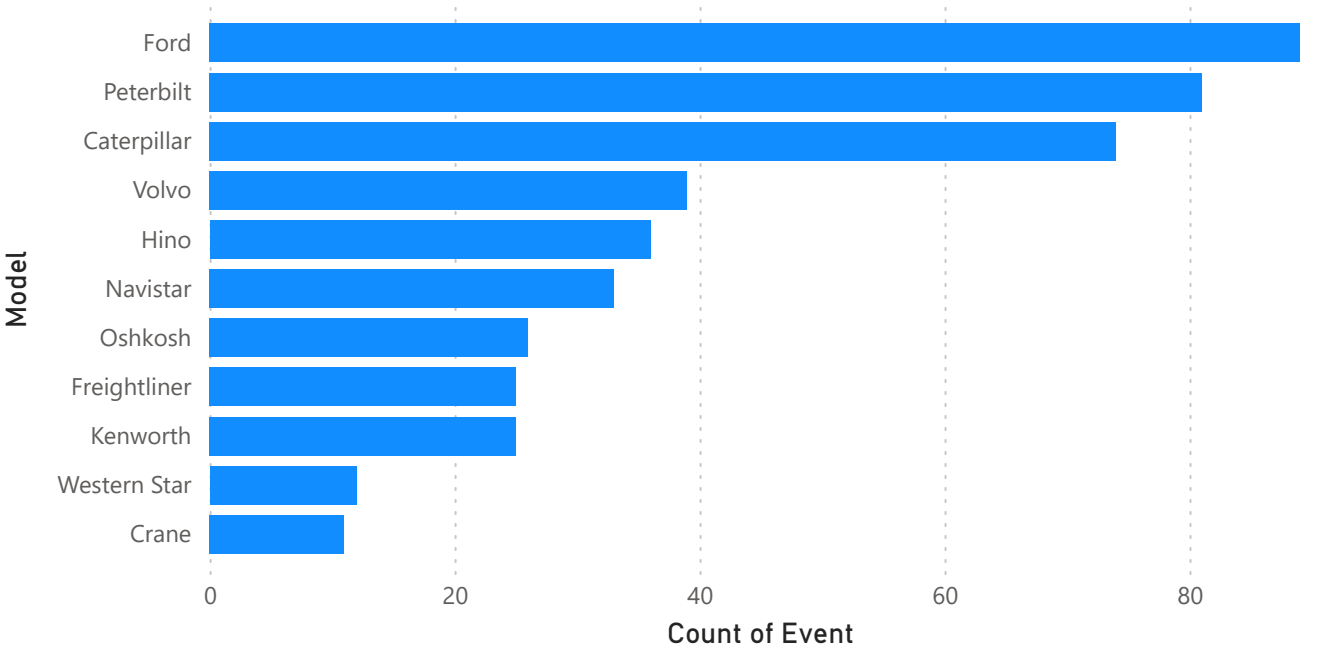
Sum of Miles by Model



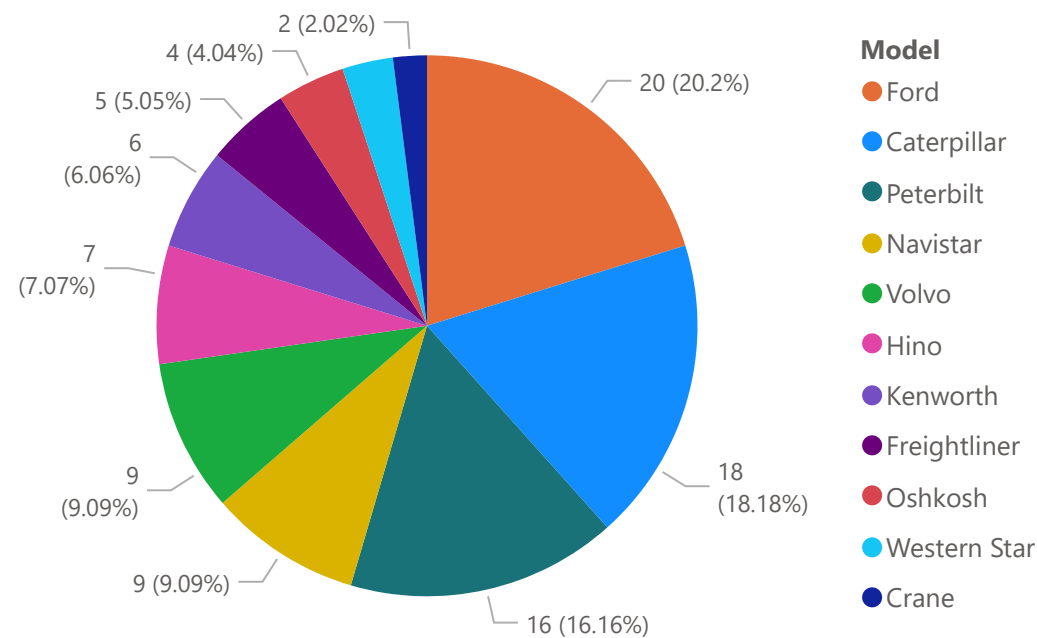
Average of Velocity by Event



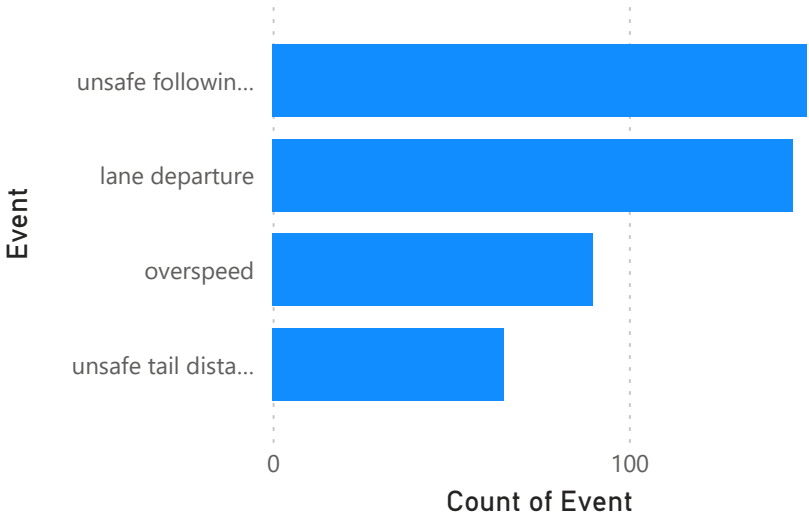
Count of Event by Model



Count of Driverid by Model



Count of Event by Event



Count of Driverid by Group

