

# Forest Cover Analysis

2,959.37

Average\_elevation

3858

Maximum\_elevation

1859

Minimum\_elevation

279.98

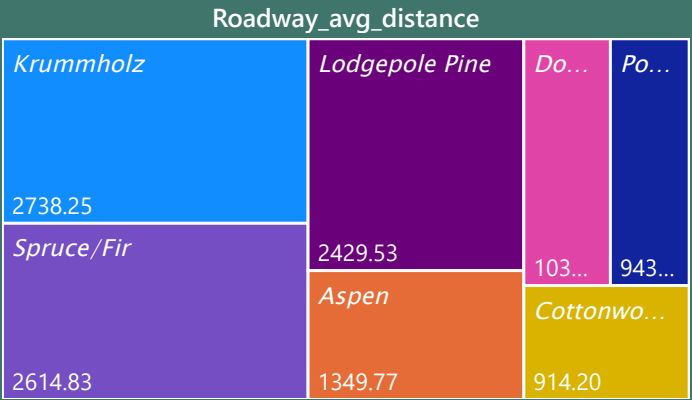


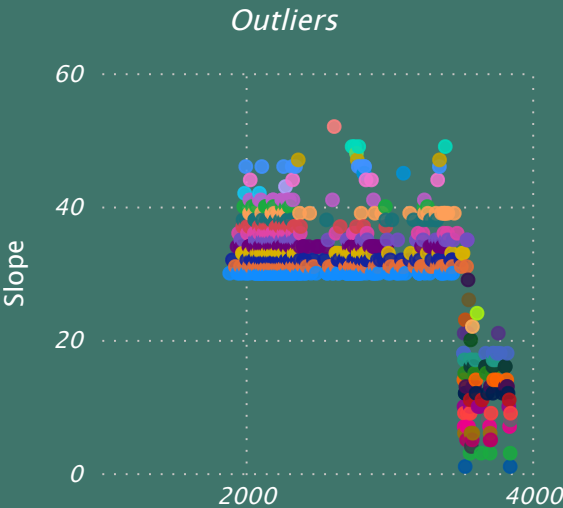
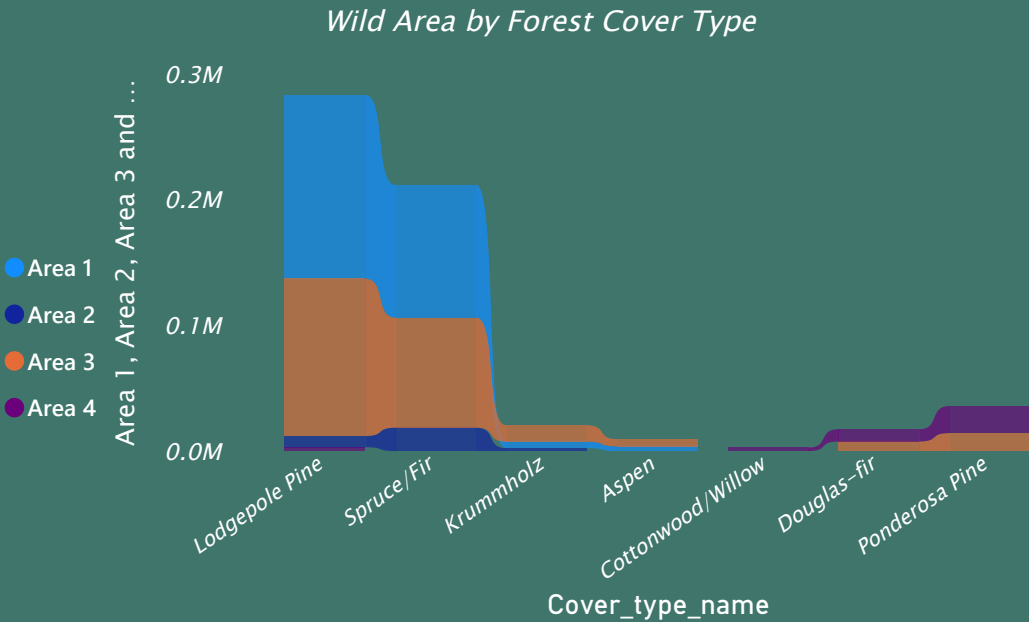
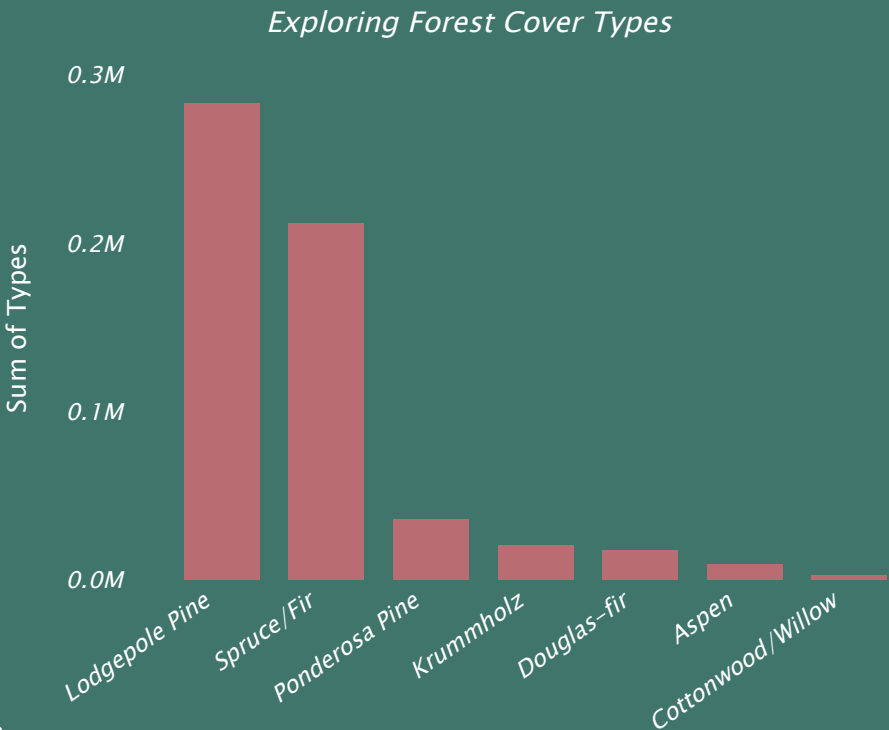
Std\_Deviation\_elevation

19.66

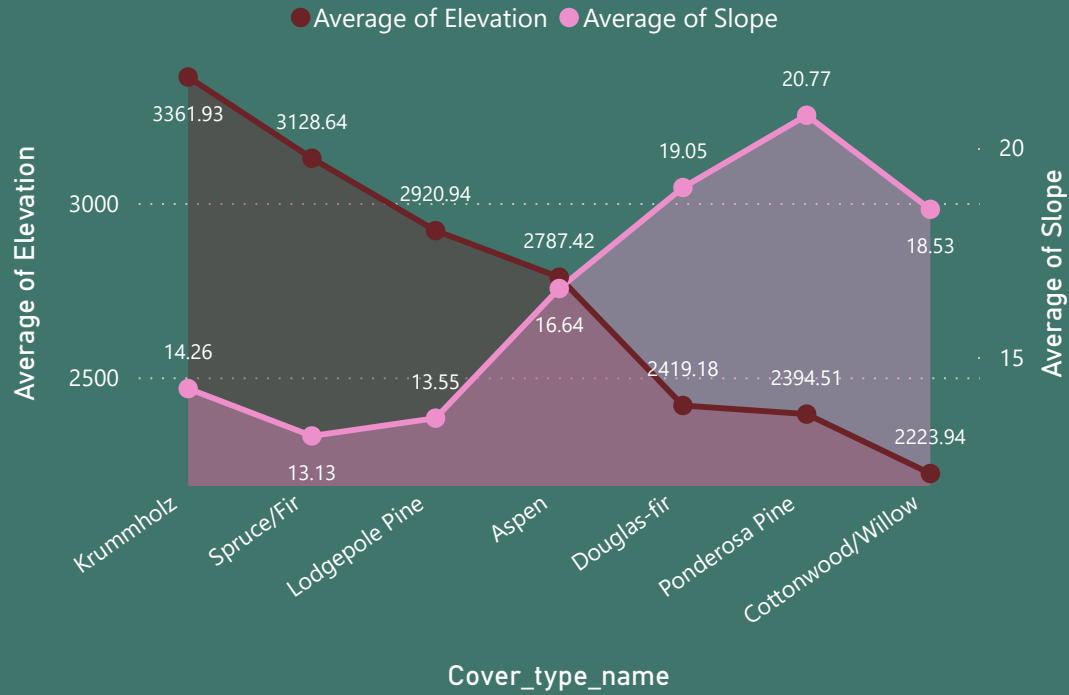
correlation\_elevation\_slope

1.62

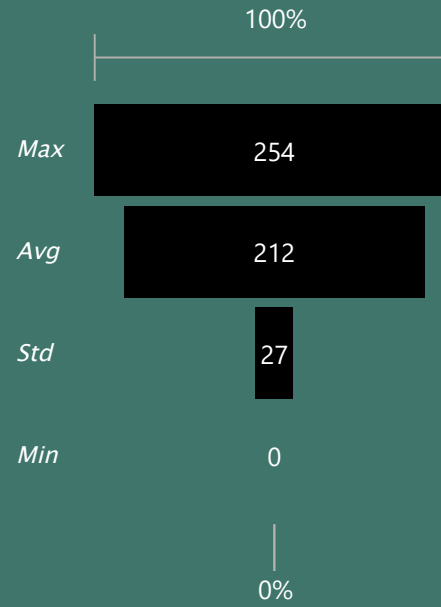
correlation\_hydrology



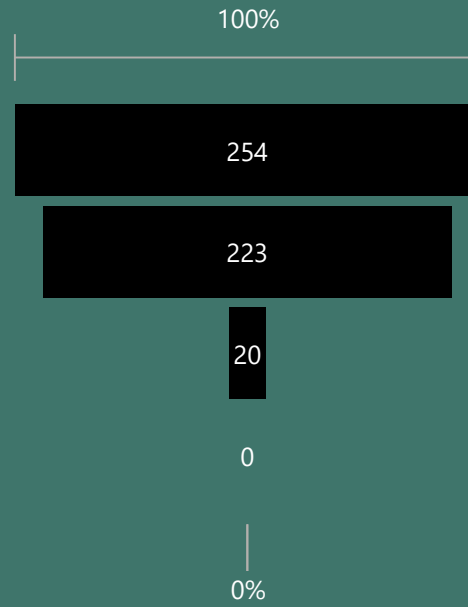
Avg Elevation and Slope per Cover Type



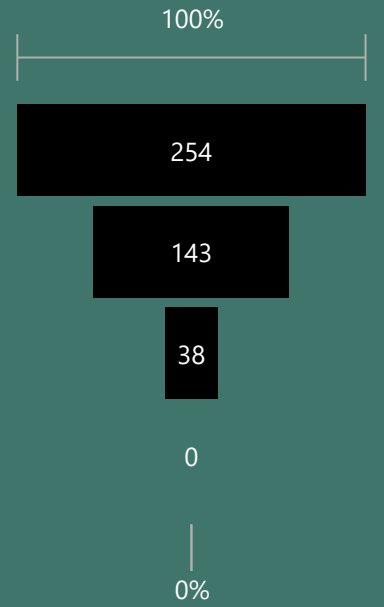
9 A.M Hillshade Summary



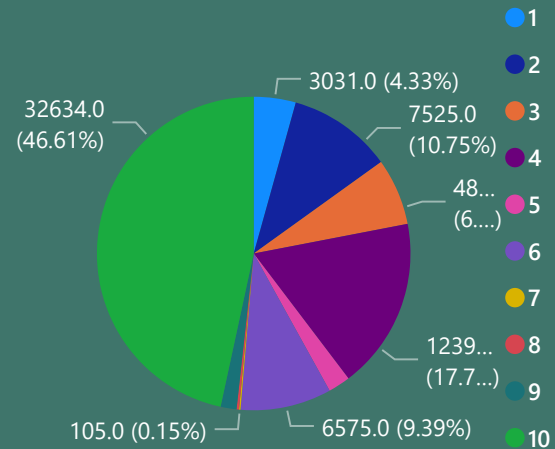
Noon Hillshade Summary



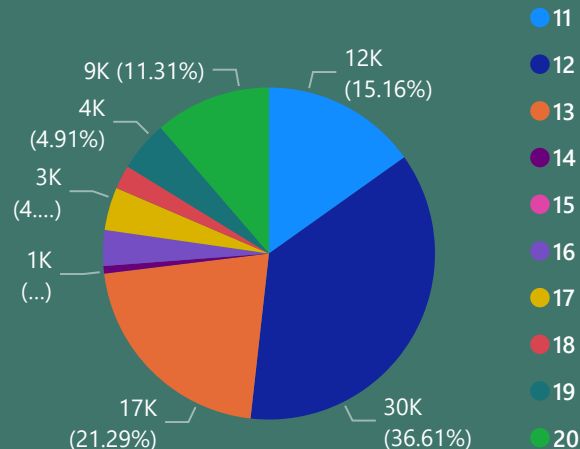
3 P.M Hillshade Summary



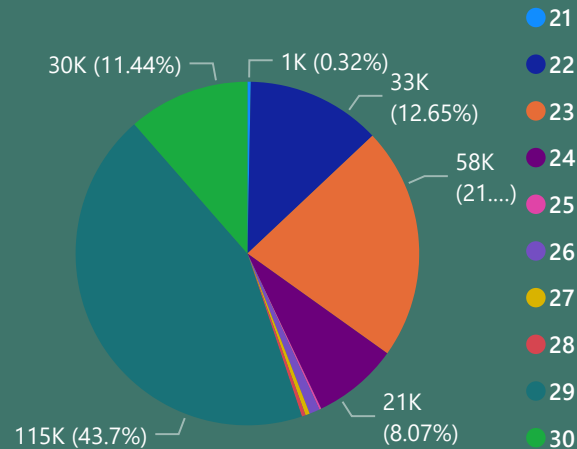
Soil Types



Soil Types



Soil Types



Soil Types

