

Work Experience

EDUCATION

Master degree in Geology (Remote Sensing & GIS Apps)

2-2020
4-2017

- Characterizing Land Surface Sediments and Shallow Geological Structures Using the Full-Polarimetric SAR Data at Some Localities of Egypt



Port Said University



Excellent degree(A)

Bachelor Of Science

Geology of Petroleum & Natural gas

6-2016
9-2012



Port Said University

Very good with honor degree(B) &



Graduation Project(A)

PUBLICATION

- Gaber, A., Amarah, B. A., Abdelfattah, M. and Ali, S., 2017, Investigating the use of the dual-polarized and large incident angle of SAR data for mapping the fluvial and aeolian deposits, NRIAG Journal of Astronomy and Geophysics, vol.6 no.2, pp.349- 360.
- Ali, S., 2019, Using Landsat 8 images to characterize the surface sediments in El-Marashda area, west of Qena, Upper Egypt, IOSR Journal of Applied Geology and Geophysics, vol.7 no.6, pp.29-32.

2017

2019

INTERNSHIPS



3-months intensive Code Camp "Geoinformatics track" ITI

7-2022
4-2022

TRAINING

- GASCO Company
- Egyptian Petroleum Research Institute

8-2015

7-2014

COURSES

- Database Fundamentals Mahara-Tech
- HTML&CSS Mahara-Tech
- JAVA Script Mahara-Tech

7-2022

6-2022

6-2022



Sarah Abd Elsamea

GIS Engineer

Summary

Well organized, enthusiastic & self-motivated person, who seeking for a good opportunity.

CONTACT



Port-Said, Egypt



02-01281828722
02-01097974257



eng.sarah.abdelsamea@gmail.com

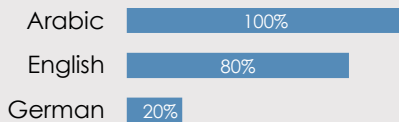


<https://www.linkedin.com/in/sarahabdelsamea/>






SOFT SKILLS

1. Communication
2. Self-Learning
3. Management
4. Creativity
5. Leadership
6. Team working

LANGUAGE



AWARDS&CONTRIBUTIONS

1. Ambassador of Map Creator at HERE Company  6-2022
2. Secretary of the Committee for Environmental Affairs in Port Fuad  1-2018
3. PR at EAGE Port Said University Chapter  2-2016
4. 1st level in writing short stories in Port Said Un  2014-2016
5. 5th level in writing short stories in Egypt  2012

- | | | | |
|---|----------------------|---|---------|
| 4. UX Design Fundamentals | Mahara-Tech |  | 6-2022 |
| 5. Getting Started with Mapping and Visualization | |  | 5-2022 |
| 6. Digital Transformation | Port Said University |  | 2-2022 |
| 7. TOEFL | Port Said University |  | 12-2021 |
| 8. Soft skills & Project management | NTI |  | 12-2020 |
| 9. Communication & interpersonal-skills | Future learn |  | 3-2020 |
| 10. successful career development | Coursera |  | 3-2020 |
| 11. Creative leadership Skills | Udemy |  | 7-2018 |
| 12. personal development | Udemy |  | 3-2018 |
| 13. Psychology of persuasion | Udemy |  | 2-2018 |
| 14. German for beginners | Udemy |  | 12-2017 |
| 15. ICDL | NEN |  | 4-2017 |
| 16. TOEFL | Port Said University |  | 12-2016 |

TECHNICAL SKILLS

SOFTWARE SKILLS

1. ArcGIS Pro
2. ArcGIS Map
3. ERDAS
4. Q GIS
5. Envi
6. PolSar Pro
7. SNAP
8. Google Earth
9. ArcGIS Enterprise
10. PostgreSQL
11. Geoserver

DATA SKILLS

1. Full Polarimetric SAR Data (RADAR)
2. Dual Polarimetric SAR Data (RADAR)
3. Optical Data
4. LAS Data (LIDAR)

WEB DEVELOPMENT TECHNOLOGY

1. HTML
2. CSS
3. JAVA Script