

# Bus Route Numbers

**865** **Casula - Liverpool**  
via Lurnea (Jedda Rd)  
*Services operate seven days a week*

**866** **Casula - Liverpool**  
via Lurnea (Amalfi St)  
*Services operate seven days a week*

Look for bus  
number

**865**

**866**



## Casula - Liverpool

Buses serving  
**Casula**  
**Lurnea**  
**Liverpool**

See back cover for  
detailed route descriptions

Effective 18 August 2008

# Further Information

**Transport  
Infoline**  
**131500**  
[www.131500.com.au](http://www.131500.com.au)

The Transport Infoline provides  
up-to-the-minute transport  
information about bus, train  
and ferry services operating  
right across Sydney.

# This service is operated by










**BUSABOUT**  
*your local bus company*







PO Box 158 Hoxton Park NSW 2171  
185 Fifteenth Avenue  
West Hoxton NSW 2171  
Ph: 02 9607 0004  
[www.busabout.com.au](http://www.busabout.com.au)

Your Region 2 bus operator

**BUSABOUT**  
*your local bus company*



Monday to Friday																			
map ref	Route Number	865 am	866 am	865 am	866 am	865 am	866 am	865 am	866 am	865 am	866 am	865 am	866 am	865 am	866 am	865 am	866 am	865 am	866 am
<b>H</b>	Old Kurrajong Rd & Hume Hwy	5.07	5.18	5.33	5.46	6.02	6.16	6.28	6.43	6.57	7.11	7.25	7.41	....	....				
<b>G</b>	<b>Casula Mall</b> Kurrajong Rd	5.08	5.19	5.34	5.48	6.04	6.18	6.30	6.45	6.59	7.13	7.27	7.43	8.03	8.04				
<b>F</b>	Hillview Pde & Wonga Rd	5.11	5.23	5.37	5.52	6.07	6.22	6.34	6.50	7.03	7.18	7.31	7.48	8.08	8.08				
<b>E</b>	Hill Rd & Reilly St	5.14	....	5.40	....	6.10	....	6.37	....	7.06	....	7.34	....	....	8.11				
<b>D</b>	Amalfi St & Boundary Rd	....	5.26	....	5.55	....	6.25	....	6.53	....	7.21	....	7.51	8.11	....				
<b>C</b>	Rose St & Thorn St	5.17	5.29	5.43	5.58	6.13	6.28	6.40	6.56	7.09	7.24	7.37	7.54	8.14	8.14				
<b>A</b>	<b>Liverpool Westfield</b>	....	....	....	....	....	....	....	....	....	....	....	....	....	....				
<b>B</b>	<b>Liverpool Station</b>	5.24	5.36	5.51	6.06	6.21	6.36	6.49	7.06	7.19	7.34	7.48	8.05	8.25	8.25				
	Train to City departs	5.31	5.43	5.58	6.13	6.28	6.42	6.56	7.13	7.26	7.42	7.55	8.12	8.34	8.34				

Monday to Friday continued															
 Route Number	865	866	865	866	865	866	865	866	865	866	865	866	865	866	865
	am	am	am	am	am	am	am	am	am	am	am	am	am	am	am
<b>H</b> Old Kurrajong Rd & Hume Hwy	8.23	8.29	8.42	8.49	9.04	9.19	9.34	9.49	10.04	10.19	10.34	10.49	11.04	11.19	11.34
<b>G</b> <b>Casula Mall</b> Kurrajong Rd	8.25	8.31	8.44	8.51	9.06	9.21	9.36	9.51	10.06	10.21	10.36	10.51	11.06	11.21	11.36
<b>F</b> Hillview Pde & Wonga Rd	8.29	8.36	8.48 <b>P</b>	8.56	9.11	9.26	9.41	9.56	10.11	10.26	10.41	10.56	11.11	11.26	11.41
<b>E</b> Hill Rd & Reilly St	8.32	....	8.53	....	9.14	....	9.44	....	10.14	....	10.44	....	11.14	....	11.44
<b>D</b> Amalfi St & Boundary Rd	....	8.39	....	8.59	....	9.29	....	9.59	....	10.29	....	10.59	....	11.29	....
<b>C</b> Rose St & Thorn St	8.35	8.42	8.56	9.02	9.17	9.32	9.47	10.02	10.17	10.32	10.47	11.02	11.17	11.32	11.47
<b>A</b> <b>Liverpool Westfield</b>	....	8.51	9.05	9.11	9.26	9.41	9.56	10.11	10.26	10.41	10.56	11.11	11.26	11.41	11.56
<b>B</b> <b>Liverpool Station</b>	8.45	8.55	9.09	9.15	9.30	9.45	10.00	10.15	10.30	10.45	11.00	11.15	11.30	11.45	12.00
 Train to City departs	8.53	9.01	9.13	9.23	9.53	9.58	10.09	10.28	10.39	10.58	11.09	11.28	11.39	11.57	12.09

## How to use this timetable

1. Using the route map provided, find the two timing points you are located between.
2. Locate these two timing points on the timetables.
3. Your bus is scheduled to arrive between the times shown for these points For example, if your bus stop is situated between timing points **A** and **B** on the map, then the bus is scheduled to arrive between the time listed for **A** and the time listed for **B**.

## Fares

Passes must be produced for concession discounts or free travel each time a ticket is purchased. Unreadable passes are invalid. Passengers 16 years and over are required to pay full fare unless travelling to and from school, or upon presenting a valid school pass or other valid ID.

## Lost Property

Please take all items with you before you leave the bus. If you find an item left on the bus, please notify the driver.

Lost property enquiries for this service can be made by contacting Busabout on 02 9607 0004.

## A Pleasant Environment For All

In the interests of our passengers, please refrain from smoking, eating, drinking or playing loud music on our buses.



Monday to Friday continued														
map ref	Route Number	866 am	865 pm	866 pm	865 pm	866 pm	865 pm	866 pm	865 pm	866 pm	865 pm	866 pm	865 pm	866 pm
H	Old Kurrajong Rd & Hume Hwy	11.49	12.04	12.19	12.34	12.49	1.04	1.19	1.34	1.49	2.04	2.19	2.34	2.58
G	Casula Mall Kurrajong Rd	11.51	12.06	12.21	12.36	12.51	1.06	1.21	1.36	1.51	2.06	2.21	2.36	3.00
F	Hillview Pde & Wonga Rd	11.56	12.11	12.26	12.41	12.56	1.11	1.26	1.41	1.56	2.11	2.26	2.41	3.05L
E	Hill Rd & Reilly St	....	12.14	....	12.44	....	1.14	....	1.44	....	2.14	....	2.44	3.15H
D	Amalfi St & Boundary Rd	11.59	....	12.29	....	12.59	....	1.29	....	1.59	....	2.29	....	3.12
C	Rose St & Thorn St	12.02	12.17	12.32	12.47	1.02	1.17	1.32	1.47	2.02	2.17	2.32	2.47	3.18
A	Liverpool Westfield	12.11	12.26	12.41	12.56	1.11	1.26	1.41	1.56	2.11	2.26	2.41	2.56	....
B	Liverpool Station	12.15	12.30	12.45	1.00	1.15	1.30	1.45	2.00	2.15	2.30	2.45	3.00	3.27
	Train to City departs	12.28	12.39	12.58	1.09	1.28	1.39	1.58	2.13	2.22	2.42	2.58	3.12	3.32

Monday to Friday continued														
map ref	Route Number	866 pm	865 pm	866 pm	865 pm	866 pm	865 pm	866 pm	865 pm	866 pm	865 pm	866 pm	865 pm	866 pm
H	Old Kurrajong Rd & Hume Hwy	....	4.02	4.17	4.40	5.12	5.28	5.44	5.59	6.27	6.55	7.21	7.48	9.03
G	Casula Mall Kurrajong Rd	....	4.04	4.19	4.42	5.14	5.30	5.46	6.01	6.29	6.57	7.23	7.50	9.05
F	Hillview Pde & Wonga Rd	3.30	4.09	4.24	4.47	5.19	5.35	5.51	6.06	6.34	7.01	7.28	7.54	9.09
E	Hill Rd & Reilly St	....	4.12	....	4.50	....	5.38	....	6.09	....	7.04	....	7.57	9.12
D	Amalfi St & Boundary Rd	3.33	....	4.27	....	5.22	....	5.54	....	6.37	....	7.31	....	8.28
C	Rose St & Thorn St	3.36	4.15	4.30	4.53	5.25	5.41	5.57	6.12	6.40	7.07	7.34	8.00	9.15
A	Liverpool Westfield	....	....	4.39	5.02	....	....	....	....	....	....	....	....	....
B	Liverpool Station	3.45	4.24	4.43	5.06	5.34	5.50	6.06	6.21	6.48	7.15	7.42	8.08	9.23
	Train to City departs	3.55	4.28	4.48	5.12	5.43	5.57	6.13	6.28	6.58	7.24	7.53	8.13	9.28

## Additional Information

Busabout reserves the right to amend this timetable without prior notice.

If you have not used our services for a long period of time you can check if this timetable is still current by visiting our website [www.busabout.com.au](http://www.busabout.com.au) or phoning us on 02 9607 0004.


Busabout endeavours to ensure services depart at the specified times. Timetables may change and buses may be delayed or cancelled due to circumstances beyond Busabout's control.























Wheelchair-accessible buses operate on selected timetabled services. While Busabout will endeavour to operate an accessible bus at the time(s) nominated, due to circumstances beyond Busabout's control, this service may be replaced by an ordinary bus.














## A Timing Points

























For your assistance, the symbols located in the timetables refer to corresponding locations on the route map.

## Explanations

- D - Journey operates via Hillview Pde and Hill Rd direct to Reilly St.
- H - Journey commences from corner Hillview Pde and Hill Rd and operates direct via Hill Rd to Reilly St.
- L - On school days journey diverts via Lurnea High School.
- P - On school days journey operates via Wonga Rd and West St to Reilly St.
- .... - Journey does not operate past this timing point.
-  - This service is usually operated by a wheelchair accessible bus.

Saturday continued																
 <small>map ref</small>	Route Number	866 am	865 am	866 am	865 am	866 am	865 am	866 am	865 am	866 am	865 am	866 am	865 pm	866 pm	866 pm	
	Old Kurrajong Rd & Hume Hwy	6.56	7.11	7.40	7.54	8.23	8.49	9.19	9.49	10.19	10.49	11.19	11.49	12.19	12.49	1.19
	<b>Casula Mall</b> Kurrajong Rd	6.57	7.12	7.41	7.56	8.25	8.51	9.21	9.51	10.21	10.51	11.21	11.51	12.21	12.51	1.21
	Hillview Pde & Wonga Rd	7.01	7.16	7.46	8.01	8.30	8.56	9.26	9.56	10.26	10.56	11.26	11.56	12.26	12.56	1.26
	Hill Rd & Reilly St	....	7.19	....	8.04	....	8.59	....	9.59	....	10.59	....	11.59	....	12.59	....
	Amalfi St & Boundary Rd	7.04	....	7.49	....	8.33	....	9.29	....	10.29	....	11.29	....	12.29	....	1.29
	Rose St & Thorn St	7.07	7.22	7.52	8.07	8.36	9.02	9.32	10.02	10.32	11.02	11.32	12.02	12.32	1.02	1.32
	<b>Liverpool Westfield</b>	....	....	....	....	....	9.11	9.41	10.11	10.41	11.11	11.41	12.11	12.41	1.11	1.41
	<b>Liverpool Station</b>	7.15	7.30	8.00	8.15	8.45	9.15	9.45	10.15	10.45	11.15	11.45	12.15	12.45	1.15	1.45
	Train to City departs	7.27	7.35	8.05	8.27	8.57	9.27	9.57	10.27	10.57	11.27	11.57	12.27	12.57	1.27	1.57

Saturday continued																		
 map ref	Route Number	865	866	865	866	865	866	865	866	865	866	865	866	865	866	865	866	
		pm	pm	pm	pm	pm	pm	pm	pm	pm	pm	pm	pm	pm	pm	pm	pm	
<b>H</b>	Old Kurrajong Rd & Hume Hwy	1.49	2.19	2.49	3.19	3.49	4.19	4.49	5.19	5.49	6.19	6.48	7.03	7.33	8.18	9.03		
<b>G</b>	<b>Casula Mall</b> Kurrajong Rd	1.51	2.21	2.51	3.21	3.51	4.21	4.51	5.21	5.51	6.21	6.50	7.05	7.35	8.20	9.05		
<b>F</b>	Hillview Pde & Wonga Rd	1.56	2.26	2.56	3.26	3.56	4.26	4.56	5.26	5.56	6.26	6.54	7.10	7.39	8.25	9.09		
<b>E</b>	Hill Rd & Reilly St	1.59	....	2.59	....	3.59	....	4.59	....	5.59	....	6.57	....	7.42	....	9.12		
<b>D</b>	Amalfi St & Boundary Rd	....	2.29	....	3.29	....	4.29	....	5.29	....	6.29	....	7.13	....	8.28	....		
<b>C</b>	Rose St & Thorn St	2.02	2.32	3.02	3.32	4.02	4.32	5.02	5.32	6.02	6.32	7.00	7.16	7.45	8.31	9.15		
<b>A</b>	<b>Liverpool Westfield</b>	2.11	2.41	3.11	3.41	4.11	4.41	5.11	....	....	....	....	....	....	....	....		
<b>B</b>	<b>Liverpool Station</b>	2.15	2.45	3.15	3.45	4.15	4.45	5.15	5.41	6.11	6.40	7.08	7.24	7.53	8.39	9.23		
	Train to City departs	2.27	2.57	3.27	3.57	4.27	4.57	5.27	5.57	6.27	6.57	7.27	7.35	7.57	8.57	9.27		

Sunday & Public Holidays*															
 Route Number		865 am	866 am	865 am	866 am	865 am	866 am	865 pm	866 pm	865 pm	866 pm	865 pm	866 pm	865 pm	866 pm
 Old Kurrajong Rd & Hume Hwy	....	8.08	8.56	9.51	10.51	11.51	12.51	1.51	2.51	3.51	4.51	5.51	6.51	7.31	8.16
 <b>Casula Mall</b> Kurrajong Rd	....	8.10	8.58	9.53	10.53	11.53	12.53	1.53	2.53	3.53	4.53	5.53	6.53	7.34	8.19
 Hillview Pde & Wonga Rd	7.36	8.15	9.02	9.57	10.57	11.57	12.57	1.57	2.57	3.57	4.57	5.57	6.57	7.38	8.23
 Hill Rd & Reilly St	7.38	....	9.04	....	11.00	....	1.00	....	3.00	....	5.00	....	6.59	....	8.25
 Amalfi St & Boundary Rd	....	8.18	....	10.00	....	12.00	....	2.00	....	4.00	....	6.00	....	7.41	....
 Rose St & Thorn St	7.41	8.20	9.07	10.03	11.03	12.03	1.03	2.03	3.03	4.03	5.03	6.02	7.02	7.43	8.28
 <b>Liverpool Westfield</b>	....	....	....	10.11	11.11	12.11	1.11	2.11	3.11	4.11	5.11	....	....	....	....
 <b>Liverpool Station</b>	7.48	8.28	9.15	10.15	11.15	12.15	1.15	2.15	3.15	4.15	5.15	6.09	7.09	7.50	8.35
 Train to City departs	7.57	8.35	9.27	10.27	11.27	12.27	1.27	2.27	3.27	4.27	5.27	6.27	7.27	7.57	8.57


**A Timing Points**







For your assistance, the symbols located in the timetables refer to corresponding locations on the route map.









**\*Sundays and Public Holidays**





The Sunday timetable operates on all public holidays except Easter Saturday when the Saturday timetable operates.

### Explanations

- .... - Journey does not operate past this timing point.
-  - This service is usually operated by a wheelchair accessible bus.

Monday to Friday															
 Route Number		866 am	865 am	866 am	865 am	866 am	865 am	866 am	865 am	866 am	865 am	866 am	865 am	866 am	
<b>A</b>	<b>Liverpool Westfield</b>	....	....	....	....	....	....	....	....	....	....	....	....	....	
	Train from City arrives	5.21	5.41	5.54	6.06	6.11	6.31	6.40	7.00	7.10	7.30	7.45	7.55	8.12	8.25
<b>B</b>	<b>Liverpool Station</b>	5.29	5.46	5.59	6.12	6.25	6.40	6.53	7.07	7.23	7.36	7.55 <b>M</b>	8.00	8.20 <b>M</b>	8.30
<b>C</b>	Rose St & Thorn St	5.35	5.52	6.05	6.18	6.32	6.47	7.00	7.14	7.30	7.43	8.03	8.08	8.28	8.38
<b>D</b>	Amalfi St & Boundary Rd	5.37	....	6.07	....	6.34	....	7.02	....	7.32	....	8.05 <b>L</b>	....	8.30 <b>L</b>	8.40
<b>E</b>	Hill Rd & Reilly St	....	5.55	....	6.21	....	6.50	....	7.17	....	7.46	....	8.11 <b>R</b>	....	....
<b>F</b>	Hillview Pde & Wonga Rd	5.40	5.57	6.10	6.23	6.37	6.52	7.05	7.19	7.35	7.48 <b>B</b>	8.09	8.16	8.34	8.43
<b>G</b>	<b>Casula Mall</b> Kurrajong Rd	5.44	6.00	6.14	6.26	6.41	6.55	7.09	7.23	7.39	7.53	....	8.20	8.39	8.47
<b>H</b>	Old Kurrajong Rd & Hume Hwy	5.46	6.02	6.16	6.28	6.43	6.57	7.11	7.25	7.41	....	....	8.22	8.41	8.49

Monday to Friday continued															
map ref	Route Number	865 am	866 am	865 am	866 am	865 am	866 am	865 am	866 am	865 am	866 am	865 am	866 am	865 am	866 am
<b>A</b>	<b>Liverpool Westfield</b>	....	....	....	....	....	9.43	10.06	10.13	10.36	10.43	11.06	11.13	11.36	11.43
	Train from City arrives	8.41	8.53	9.04	9.23	9.34	9.53	10.09	10.12	10.40	10.40	11.10	11.22	11.40	11.52
<b>B</b>	<b>Liverpool Station</b>	8.45	9.00	9.15	9.30	9.45	10.00	10.15	10.30	10.45	11.00	11.15	11.30	11.45	12.00
<b>C</b>	Rose St & Thorn St	8.53	9.08	9.23	9.38	9.53	10.08	10.23	10.38	10.53	11.08	11.23	11.38	11.53	12.08
<b>D</b>	Amalfi St & Boundary Rd	....	9.10	....	9.40	....	10.10	....	10.40	....	11.10	....	11.40	....	12.10
<b>E</b>	Hill Rd & Reilly St	8.56	....	9.26	....	9.56	....	10.26	....	10.56	....	11.26	....	11.56	....
<b>F</b>	Hillview Pde & Wonga Rd	8.58	9.13	9.28	9.43	9.58	10.13	10.28	10.43	10.58	11.13	11.28	11.43	11.58	12.13
<b>G</b>	<b>Casula Mall</b> Kurrajong Rd	9.02	9.17	9.32	9.47	10.02	10.17	10.32	10.47	11.02	11.17	11.32	11.47	12.02	12.17
<b>H</b>	Old Kurrajong Rd & Hume Hwy	9.04	9.19	9.34	9.49	10.04	10.19	10.34	10.49	11.04	11.19	11.34	11.49	12.04	12.19

Monday to Friday continued															
map ref	Route Number	865 pm	866 pm	865 pm	866 pm	865 pm	866 pm	865 pm	866 pm	865 pm	866 pm	865 pm	866 pm	865 pm	866 pm
<b>A</b>	<b>Liverpool Westfield</b>	12.06	12.13	12.36	12.43	1.06	1.21	1.36	1.43	1.58	2.21	2.30	2.41	....	....
	Train from City arrives	12.10	12.22	12.39	12.52	1.10	1.22	1.40	1.52	2.10	2.22	2.22	2.41	3.10	3.31
<b>B</b>	<b>Liverpool Station</b>	12.15	12.30	12.45	1.00	1.15	1.30	1.45	2.00	2.15	2.30	2.40	2.55	3.20	3.40
<b>C</b>	Rose St & Thorn St	12.23	12.38	12.53	1.08	1.23	1.38	1.53	2.08	2.23	2.38	2.48	3.03	3.29	3.49
<b>D</b>	Amalfi St & Boundary Rd	....	12.40	....	1.10	....	1.40	....	2.10	....	2.40	....	3.05	....	3.51
<b>E</b>	Hill Rd & Reilly St	12.26	....	12.56	....	1.26	....	1.56	....	2.26	....	2.51	....	3.32	....
<b>F</b>	Hillview Pde & Wonga Rd	12.28	12.43	12.58	1.13	1.28	1.43	1.58	2.13	2.28	2.43	2.53	3.08	3.34	3.54
<b>G</b>	<b>Casula Mall</b> Kurrajong Rd	12.32	12.47	1.02	1.17	1.32	1.47	2.02	2.17	2.32	2.47	2.57	....	3.39	3.59
<b>H</b>	Old Kurrajong Rd & Hume Hwy	12.34	12.49	1.04	1.19	1.34	1.49	2.04	2.19	2.34	....	....	....	3.41	4.02

### Explanations








- B** - Journey operates via Bligh Ave between Wonga Rd & Kurrajong Rd.
- L** - On school days journey diverts via Lurnea High School.
- M** - Journey operates via Moore St, George St, Scott St and Memorial Ave to Hume Highway





### Explanations

- R** - On school days journey operates via Hill Rd direct to Hillview Pde and diverts via Lurnea High School.

### A Timing Points

For your assistance, the symbols located in the timetables refer to corresponding locations on the route map.


Monday to Friday																
map ref	Route Number	865 pm	866 pm	865 pm	866 pm	865 pm	866 pm	865 pm	866 pm	865 pm	866 pm	865 pm	866 pm	865 pm	866 pm	
<b>A</b>	<b>Liverpool Westfield</b>	....	....	4.26	4.39	4.55	5.11	....	....	....	....	....	....	....	....	
	Train from City arrives	3.40	4.10	4.23	4.40	4.56	5.10	5.30	5.43	5.59	6.13	6.26	6.41	6.55	7.11	
<b>B</b>	<b>Liverpool Station</b>	3.55	4.17	4.35	4.48	5.04	5.20	5.35	5.50	6.04	6.20	6.34	6.48	7.02	7.16	
<b>C</b>	Rose St & Thorn St	4.05	4.28	4.47	5.00	5.16	5.32	5.47	6.02	6.16	6.31	6.44	6.57	7.10	7.24	
<b>D</b>	Amalfi St & Boundary Rd	....	4.30	....	5.02	....	5.34	....	6.04	....	6.33	....	6.59	....	7.26	
<b>E</b>	Hill Rd & Reilly St	4.08	....	4.50	....	5.19	....	5.50	....	6.19	....	6.47	....	7.13	....	
<b>F</b>	Hillview Pde & Wonga Rd	4.10	4.33	4.52	5.05	5.21	5.37	5.52	6.07	6.21	6.36	6.49	7.02	7.15	7.29	
<b>G</b>	<b>Casula Mall</b> Kurrajong Rd	4.15	4.38	4.57	5.10	5.26	5.42	5.57	6.11	6.25	6.40	6.53	7.06	7.19	7.33	
<b>H</b>	Old Kurrajong Rd & Hume Hwy	4.17	4.40	4.59	5.12	5.28	5.44	5.59	....	6.27	....	6.55	....	7.21	....	

Monday to Friday					
map ref	Route Number	865 pm	866 pm	865 pm	866 pm
<b>A</b>	<b>Liverpool Westfield</b>	....	....	....	....
	Train from City arrives	7.25	7.53	8.38	9.23
<b>B</b>	<b>Liverpool Station</b>	7.30	8.00	8.45	9.30
<b>C</b>	Rose St & Thorn St	7.37	8.07	8.52	9.37
<b>D</b>	Amalfi St & Boundary Rd	....	8.09	....	9.39
<b>E</b>	Hill Rd & Reilly St	7.40	....	8.55	....
<b>F</b>	Hillview Pde & Wonga Rd	7.42	8.12	8.57	9.42
<b>G</b>	<b>Casula Mall</b> Kurrajong Rd	7.46	8.16	9.01	9.45
<b>H</b>	Old Kurrajong Rd & Hume Hwy	7.48	8.18	9.03	....

## A Timing Points

For your assistance, the symbols located in the timetables refer to corresponding locations on the route map.

## Explanations

- .... - Journey does not operate past this timing point.
-  - This service is usually operated by a wheelchair accessible bus.

Saturday														
map ref	Route Number	866	865	866	865	866	865	866	865	866	865	866	865	865
		am	am	am	am	am	am	am	am	am	am	am	pm	pm
<b>A</b>	<b>Liverpool Westfield</b>	....	....	....	....	....	9.21	9.43	10.23	10.43	11.23	11.43	12.21	12.43
<b>B</b>	Train from City arrives	7.11	7.22	7.53	8.23	8.53	9.23	9.53	10.23	10.53	11.23	11.53	12.23	12.53
<b>B</b>	<b>Liverpool Station</b>	7.22	7.36	8.05	8.30	9.00	9.30	10.00	10.30	11.00	11.30	12.00	12.30	1.00
<b>C</b>	Rose St & Thorn St	7.29	7.43	8.12	8.38	9.08	9.38	10.08	10.38	11.08	11.38	12.08	12.38	1.08
<b>D</b>	Amalfi St & Boundary Rd	7.31	....	8.14	....	9.10	....	10.10	....	11.10	....	12.10	....	....
<b>E</b>	Hill Rd & Reilly St	....	7.46	....	8.41	....	9.41	....	10.41	....	11.41	....	12.41	....
<b>F</b>	Hillview Pde & Wonga Rd	7.34	7.48	8.17	8.43	9.13	9.43	10.13	10.43	11.13	11.43	12.13	12.43	1.13
<b>G</b>	<b>Casula Mall</b> Kurrajong Rd	7.38	7.52	8.22	8.47	9.17	9.47	10.17	10.47	11.17	11.47	12.17	12.47	1.17
<b>H</b>	Old Kurrajong Rd & Hume Hwy	7.40	7.54	8.23	8.49	9.19	9.49	10.19	10.49	11.19	11.49	12.19	12.49	1.19

Saturday continued													
map ref	Route Number	866	865	866	865	866	865	866	865	866	865	866	865
		pm	pm	pm	pm	pm	pm	pm	pm	pm	pm	pm	pm
<b>A</b>	<b>Liverpool Westfield</b>	1.43	2.23	2.43	3.23	3.43	4.23	4.53	5.23	....	....	....	....
<b>B</b>	Train from City arrives	1.53	2.23	2.53	3.23	3.53	4.23	4.53	5.23	5.54	6.11	6.41	7.11
<b>B</b>	<b>Liverpool Station</b>	2.00	2.30	3.00	3.30	4.00	4.30	5.00	5.30	6.00	6.30	6.45	7.15
<b>C</b>	Rose St & Thorn St	2.08	2.38	3.08	3.38	4.08	4.38	5.08	5.38	6.08	6.37	6.52	7.22
<b>D</b>	Amalfi St & Boundary Rd	2.10	....	3.10	....	4.10	....	5.10	....	6.10	....	6.54	....
<b>E</b>	Hill Rd & Reilly St	....	2.41	....	3.41	....	4.41	....	5.41	....	6.40	....	7.25
<b>F</b>	Hillview Pde & Wonga Rd	2.13	2.43	3.13	3.43	4.13	4.43	5.13	5.43	6.13	6.42	6.57	7.27
<b>G</b>	<b>Casula Mall</b> Kurrajong Rd	2.17	2.47	3.17	3.47	4.17	4.47	5.17	5.47	6.17	6.46	7.01	7.31
<b>H</b>	Old Kurrajong Rd & Hume Hwy	2.19	2.49	3.19	3.49	4.19	4.49	5.19	5.49	6.19	6.48	7.03	7.33

Saturday continued			
map ref	Route Number	866	865
		pm	pm
<b>A</b>	<b>Liverpool Westfield</b>	....	....
<b>B</b>	Train from City arrives	7.53	8.41
<b>B</b>	<b>Liverpool Station</b>	8.00	8.45
<b>C</b>	Rose St & Thorn St	8.07	8.52
<b>D</b>	Amalfi St & Boundary Rd	8.09	....
<b>E</b>	Hill Rd & Reilly St	....	8.55
<b>F</b>	Hillview Pde & Wonga Rd	8.12	8.57
<b>G</b>	<b>Casula Mall</b> Kurrajong Rd	8.16	9.01
<b>H</b>	Old Kurrajong Rd & Hume Hwy	8.18	9.03

**\*Sundays and Public Holidays**

The Sunday timetable operates on all public holidays except Easter Saturday when the Saturday timetable operates.

**A Timing Points**

For your assistance, the symbols located in the timetables refer to corresponding locations on the route map.



Routes

**865, 866****865 Liverpool - Casula** via Lurnea (Jedda Rd)**866 Liverpool - Casula** via Lurnea (Amalfi St)**Sunday & Public Holidays\***

map ref	Route Number	866 am	865 am	866 am	865 am	866 am	865 pm	866 pm	865 pm	866 pm	865 pm	866 pm	865 pm	866 pm	865 pm	866 pm
<b>A</b>	<b>Liverpool Westfield</b>	....	....	....	10.27	11.28	12.27	1.27	2.28	3.27	4.27	5.28	....	....	....	....
<b>B</b>	<b>Train from City arrives</b>	7.44	8.23	9.23	10.23	11.23	12.23	1.23	2.23	3.23	4.23	5.23	6.23	7.11	7.53	8.41
<b>B</b>	<b>Liverpool Station</b>	7.52	8.40	9.35	10.35	11.35	12.35	1.35	2.35	3.35	4.35	5.35	6.35	7.15	8.00	8.45
<b>C</b>	<b>Rose St &amp; Thorn St</b>	7.58	8.46	9.41	10.41	11.41	12.41	1.41	2.41	3.41	4.41	5.41	6.41	7.21	8.06	8.51
<b>D</b>	<b>Amalfi St &amp; Boundary Rd</b>	8.00	....	9.43	....	11.43	....	1.43	....	3.43	....	5.43	....	7.23	....	8.53
<b>E</b>	<b>Hill Rd &amp; Reilly St</b>	....	8.49	....	10.44	....	12.44	....	2.44	....	4.44	....	6.44	....	8.09	....
<b>F</b>	<b>Hillview Pde &amp; Wonga Rd</b>	8.03	8.51	9.46	10.46	11.46	12.46	1.46	2.46	3.46	4.46	5.46	6.46	7.26	8.11	8.55
<b>G</b>	<b>Casula Mall Kurrajong Rd</b>	8.06	8.54	9.49	10.49	11.49	12.49	1.49	2.49	3.49	4.49	5.49	6.49	7.29	8.14	8.58
<b>H</b>	<b>Old Kurrajong Rd &amp; Hume Hwy</b>	8.08	8.56	9.51	10.51	11.51	12.51	1.51	2.51	3.51	4.51	5.51	6.51	7.31	8.16	....

**Explanations**

.... - Journey does not operate past this timing point.

♿ - This service is usually operated by a wheelchair accessible bus.

