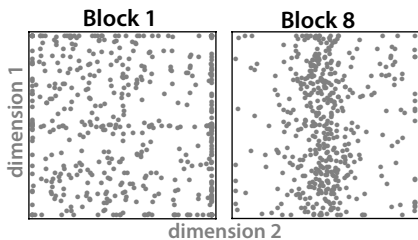
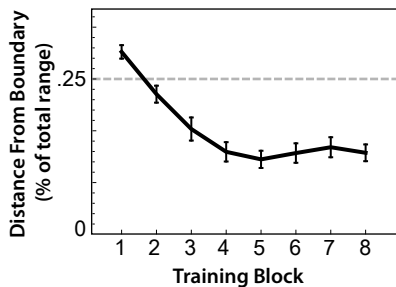


Rule-based

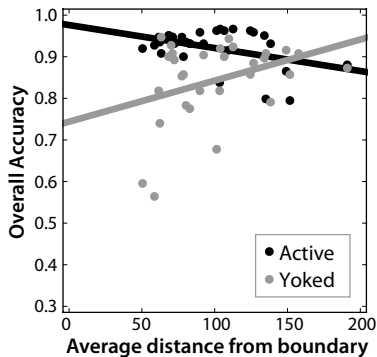
A



B

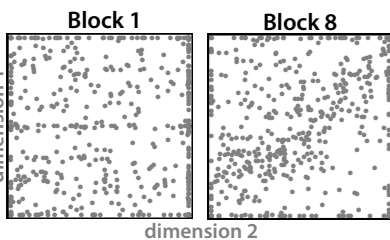


C

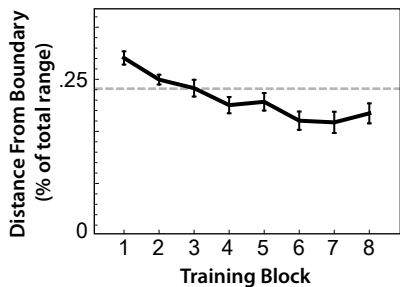


Information Integration

dimension 1



Distance From Boundary
(% of total range)



Overall Accuracy

