

Date:31/10/2023

Project ID: Proj_223336_Team_4

Project Title: Flood Monitoring & Early Warning

PHASE -5

The documentation addressed by the Flood Monitoring & Early Warning project is the need to mitigate the devastating effects of floods on communities, infrastructure, and the environment.

Objectives

It's aim to reduce the impact of floods, save lives, and minimize property damage through proactive monitoring and early warning systems.

- The objectives for a Flood Monitoring and Early Warning project typically include :-
 1. Early Detection
 2. Risk Assessment
 3. Data Collection
 4. Modelling and prediction
 5. Alert Systems
 6. Community Engagement
 7. Response Planning
 8. Infrastructure Resilience
 9. Communication Network
 10. Training and Capacity Building Etc.

IOT Device setup

- **Hardware setup:** Install the flood sensors in the areas prone to flooding. Connect the sensors to a microcontroller or IOT gateway. Ensure the sensors are powered properly, either through batteries or a reliable power source.
- **Network Connectivity:** Connect the IOT gateway device to a stable internet connection, either via Wi-Fi, cellular network, or Ethernet.
- **Data Transmission:** Program the microcontroller to gather data from the sensors. Transmit this data securely to a cloud server using protocols like MQTT or HTTP.
- **Cloud Storage and Processing:** Store the received data in a cloudbased database for further analysis. Implement data processing algorithms to detect flood patterns and anomalies.
- **Early Warning System:** Set up algorithms to Analysis the collected data and trigger warnings if flooding is detected. Integrate with notification systems like email, SMS, or mobile apps to alert authorities and residents.
- **Visualization and Monitoring:** Create a user interface (web or mobile app) to visualize real-time and historical data .Provide interactive maps and graphs for easy interpretation of flood data.
- **Maintenance and Monitoring:** Regularly monitor the system for any issues or sensor failures. Perform maintenance tasks such as battery replacement or sensor calibration as needed.
- **Community Engagement:** Involve the local community by providing access to the flood data and early warnings. Educate residents on how to interpret warnings and take necessary precautions.

Platform Development

i)Data Collection:

- **Sensor Networks:** Deploy water level sensors, rainfall gauges, and weather stations in flood-prone areas to collect real-time data.
- **Satellite Imagery:** Utilize satellite data to monitor changes in water bodies and weather patterns.
- **Crowdsourced Data:** Encourage citizens to report flood-related incidents through a mobile app or website.

ii)Data Processing and Analysis:

- **Data Integration:** Aggregate data from different sources into a centralized database for analysis.
- **Predictive Analytics:** Use historical data and predictive modelling to anticipate potential flood events.
- **Machine Learning:** Implement machine learning algorithms to recognize patterns and predict flood occurrences based on various parameters.

iii)Early Warning System:

- **Thresholds and Alerts:** Set thresholds for water levels and rainfall. When these thresholds are crossed, send out automated alerts via SMS, email, or mobile apps.
- **Localized Warnings:** Provide specific warnings for different areas based on their vulnerability and historical flood.

iv)User Interface and Accessibility:

- **Interactive Maps:** Develop a user-friendly map interface displaying real-time data, historical trends, and flood-prone areas.
 - **Mobile Apps:** Create mobile applications for both Android and iOS platforms, enabling users to receive alerts and report incidents easily. **V)Community Engagement:**
 - **Education and Awareness:** Educate communities about flood risks, safety measures, and how to interpret warnings.
 - **Feedback Mechanism:** Establish a system for users to provide
- V)Continuous Monitoring and Improvement:**
- Implement a system for continuous monitoring of the platform's effectiveness. Gather feedback from users and stakeholders to make necessary improvements. **vi)Government and Emergency Response Integration:**
 - **Collaboration:** Collaborate with local government agencies and emergency response teams to ensure seamless coordination during flood events.
 - **Data Sharing:** Share relevant data with government authorities to aid in decision-making and disaster response efforts. **vii)Scalability and Reliability:**
 - Design the platform to handle a large volume of data and users, ensuring scalability. Implement backup and redundancy measures to ensure the platform's reliability during emergencies.

The composition of the flood warning system:

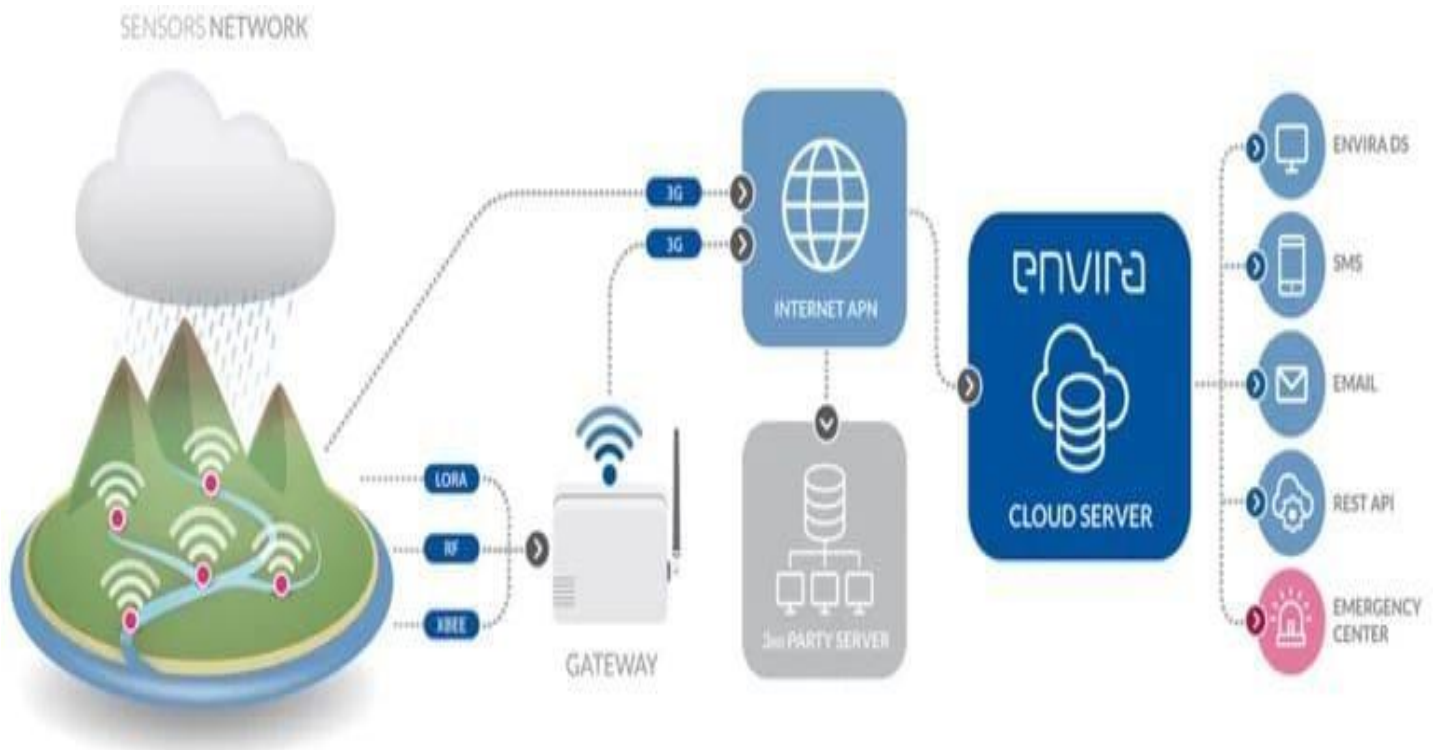
1.Wireless sensor network capturing relevant variables about the flow of rivers and streams (level, flow, speed, water temperature, etc.).

2.A smart computer system for the exploitation of hydro meteorological and weather data captured to generate warnings and notifications for events that may involve a flood risk situation.

Warning systems:

1.Acquisition and communication electronics continuously control the level of water and the delivery of data to the control centre at planned intervals.

2.If a present level or flow is surpassed, it generates data communication through SMS or e-mails to the authorized users.



3.The solution can be integrated with the early warning systems (EFWS) of public Administration



Coding:

Developing a flood monitoring and early warning system involves complex coding and integration of various technologies. Below is a simplified example using Python and hypothetical libraries. This example demonstrates how to check water levels from a sensor and send an alert if the levels rise above a certain threshold. Please note that this is a basic representation and a real-world application would require more advanced programming and integration with external services.

```
Import random
```

```
Import time
```

```
Import smtplib
```

```
From email. Message import Email Message
```

```
# Simulated data generation
```

```
Def generate_random_data():  
    Rainfall = random. Uniform(0, 50) # Simulated rainfall data in mm  
    Water level = random. Uniform(0, 5) # Simulated water level data in meters  
    Return rainfall, water level
```

```
# Thresholds for alerts
```

```
Rainfall threshold = 30 # mm
```

```
Water_level_threshold = 3 # meters
```

```
# Email configuration
```

```
Email sender = your\_email@example.com
```

```
Email_password = "your_email_password"
```

```
Email recipient = recipient@example.com
```

```
While True:
```

```
    Rainfall, water_level = generate_random_data()
```

```
    Print(f"Rainfall: {rainfall} mm, Water Level: {water_level} meters")
```

```
# Check if data surpasses thresholds and send alert
```

```
If rainfall > rainfall_threshold or water_level > Water_level_threshold:
```

```
    Msg = Email Message()
```

```
    Msg.set_content("Flood Alert! Rainfall or water level exceeds threshold.")
```

```
    Msg["Subject"] = "Flood Warning"
```

```
Msg["From"] = email_sender
```

```
Msg["To"] = email_recipient
```

```
# Send email alert
```

```
Try:
```

```
    Server = smtplib.SMTP("smtp.example.com", 587)
```

```
    Server.starttls()
```

```
    Server.Login(email_sender, email_password)
```

```
    Server.send_message(msg)
```

```
    Server.Quit()
```

```
    Print("Alert sent!")
```

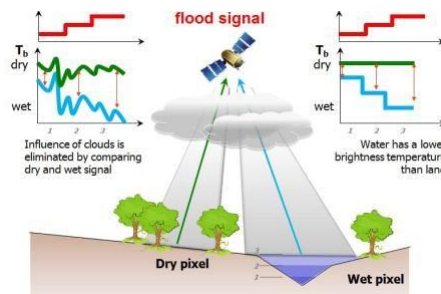
```
Except Exception as e:
```

```
    Print(f"Failed to send email: {e}")
```

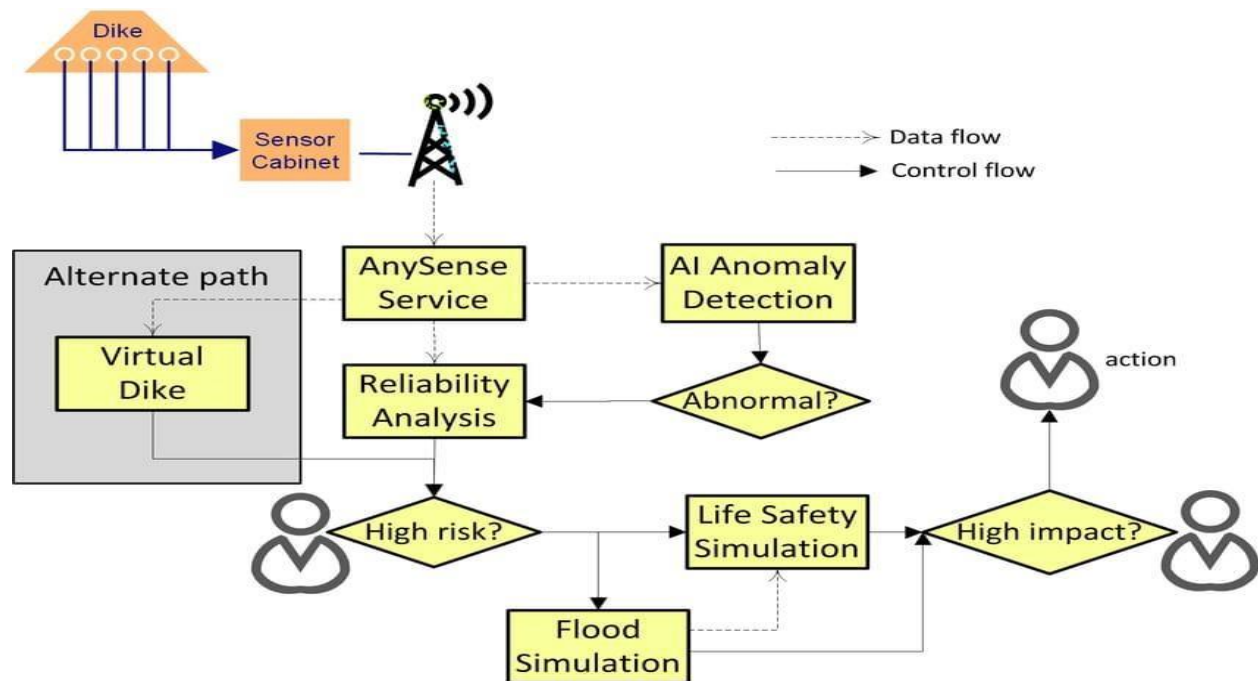
```
Time.Sleep(3600) # Sleep for 1 hour before checking data again
```

Schematics

The specifics of the components and their connections depend on the scale and requirements of the monitoring system you're designing. Always consult with experts in relevant fields for the most accurate and effective system design.



High level work flow on flood monitoring



Conclusion :

In summary, a robust flood monitoring and early warning system is essential for timely alerts and effective disaster management. By integrating sensors, communication modules, and data processing units, this system enables quick response, minimizes damage, and saves lives during floods. Collaborative efforts among experts are key to creating simple yet powerful solutions for vulnerable communities.