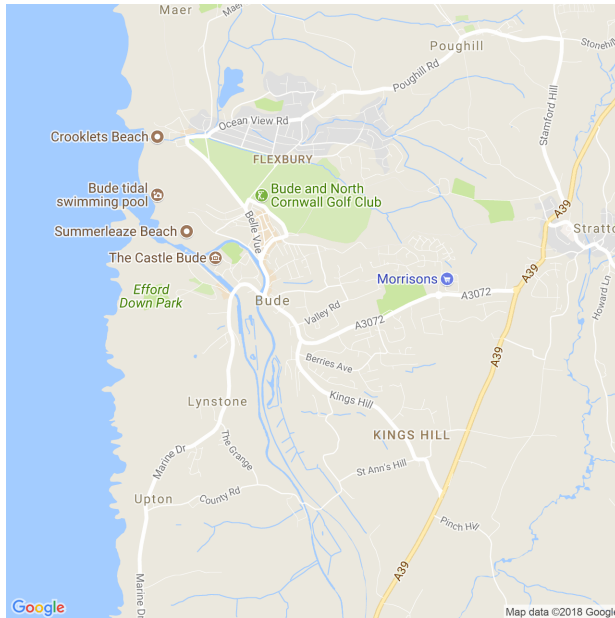


# Assignment-6

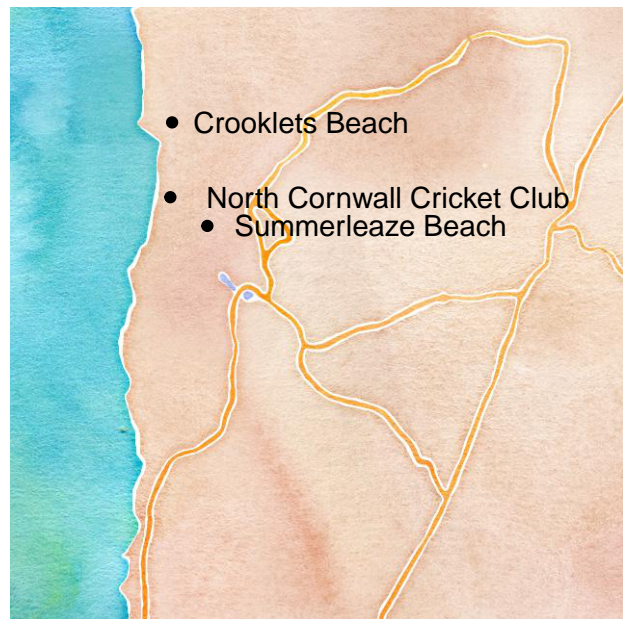
Nanfang Hong

3/23/2018

## Bude Roadmap and Watercolor map



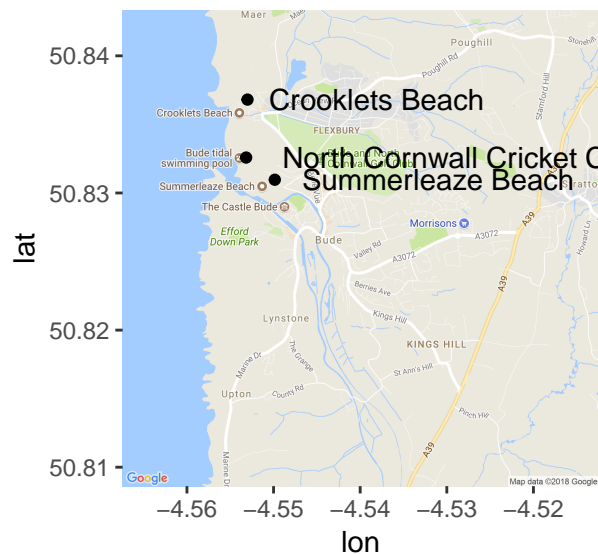
## Cricket ground and surfing beaches



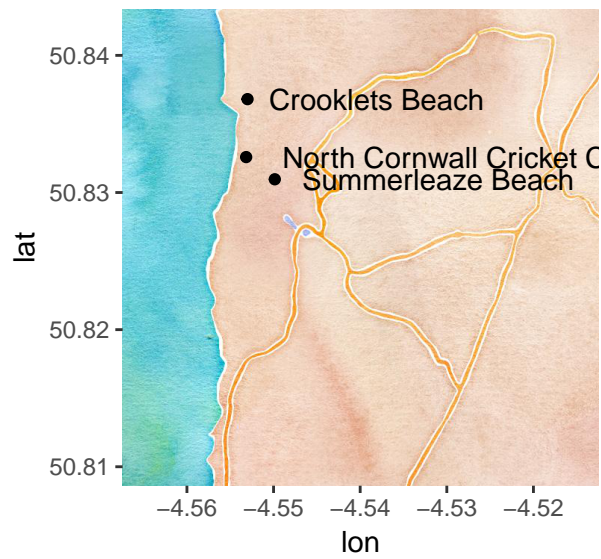
To a nearby pub



Merged by briannakincaid



```
## mapping: x = as.numeric(tommyjacks$lon), y = as.numeric(tommyjacks$lat), label = Tommy Jacks Beach H
## geom_text: parse = FALSE, check_overlap = FALSE, na.rm = FALSE
## stat_identity: na.rm = FALSE
## position_identity
```



```
## mapping: x = as.numeric(tommyjacks$lon), y = as.numeric(tommyjacks$lat), label = Tommy Jacks Beach H
## geom_text: parse = FALSE, check_overlap = FALSE, na.rm = FALSE
## stat_identity: na.rm = FALSE
## position_identity
```