







tmdl_actions		
action_id 	text	
TMDL_name	text	
TMDL_issue_year	text	
issue_agency	text	
in_attains	logical	
attains_status	text	
TMDL_issue_date	date	
EPA_action_date	date	
citation_abbreviated	text	
citation_full	text	
TMDL_comment	text	
URL	text	


tmdl_parameters		
action_id 	text	
TMDL_parameter	text	
TMDL_pollutant	text	

tmdl_au		
action_id 	text	
TMDL_parameter	text	
TMDL_pollutant	text	
TMDL_scope	text	
Period	text	
Source	text	
TMDL_status	text	
revision_action_id	text	
Pollu_ID	numeric	
HUC6	text	
HUC6_Name	text	
HUC6_full	text	
HUC8	text	
HUC8_Name	text	
HUC8_full	text	
HUC10	text	
HU10_Name	text	
HUC10_full	text	
AU_ID	text	
AU_Name	text	
AU_Description	text	
TMDL_length_km	numeric	
Allocation_only_km	numeric	
AU_length_km	numeric	
TMDL_AU_Percent	numeric	
Allocation_AU_Percent	numeric	

tmdl_au_gnis		
action_id 	text	
TMDL_parameter	text	
TMDL_pollutant	text	
TMDL_scope	text	
Period	text	
Source	text	
TMDL_status	text	
revision_action_id	text	
Pollu_ID	numeric	
HUC6	text	
HUC6_Name	text	
HUC6_full	text	
HUC8	text	
HUC8_Name	text	
HUC8_full	text	
HUC10	text	
HU10_Name	text	
HUC10_full	text	
AU_ID	text	
AU_Name	text	
AU_GNIS_Name	text	
AU_GNIS	text	
TMDL_length_km	numeric	
Allocation_only_km	numeric	
AU_GNIS_length_km	numeric	
TMDL_AU_GNIS_Percent	numeric	
Allocation_AU_GNIS_Percent	numeric	



tmdl_ben_use		
action_id 	text	
TMDL_parameter	text	
Pollu_ID	numeric	
ben_use_id	numeric	
ben_use	text	

tmdl_geo_ids		
action_id	text	
geo_id 	text	
geo_description	text	
geo_id_mapped	logical	



tmdl_wla		
action_id 	text	
AU_ID	text	
TMDL_pollutant	text	
EPANum	text	
WQFileNum	text	
facility_name	text	

LU_ben_use		
ben_use_id	numeric	
ben_use	text	

LU_ben_use_code		
ben_use_code	numeric	
ben_use_id	numeric	
ben_use	text	

tmdl_targets		
action_id 	text	
geo_id 	text	
TMDL_pollutant	text	
field_parameter	text	
target_type	text	
target_value	text	
target_units	text	
Unit_UID	numeric	
target_time_base	text	
time_base_UID	numeric	
target_stat_base	text	
stat_base_UID	numeric	
season_start	text	
season_end	text	
target_conditionals	text	
TMDL_element	text	
target_reference	text	
target_comments	text	

LU_pollutant		
Pollu_ID	numeric	
Pollutant_DEQ	text	
CAS	text	
WQS_Unit	text	
Unit_UID	numeric	
Attains_Pollutant	text	
Attains_Group	text	

tmdl_target_reaches		
geo_id 	text	
action_id 	text	
GLOBALID	text	
Permanent_Identifier	text	
ReachCode	text	
GNIS_Name	text	
GNIS_ID	integer	
AU_ID	text	
AU_Name	text	
AU_Description	text	
AU_GNIS_Name	text	
AU_GNIS	text	
HUC6	text	
HU_6_Name	text	
HUC6_full	text	
HUC8	text	
HU8_Name	text	
HUC8_full	text	
HUC10	text	
HU10_Name	text	
HUC10_full	text	
LengthKM	numeric	

