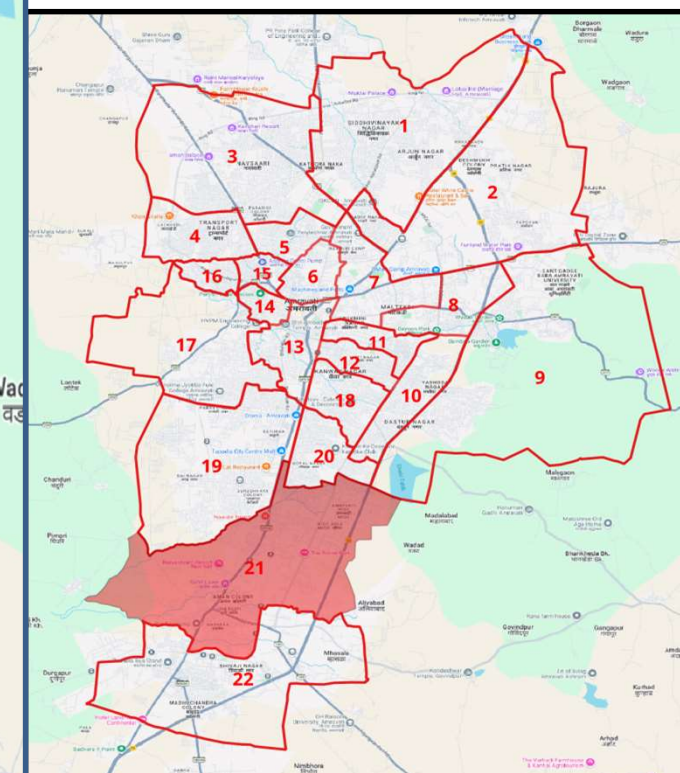









Ward : 21
Juni Wasti Badnera

Ward Population	
Total Population	32015
SC Population	5203
ST Population	703

Key Map : Amravati



-
- | | |
|---|-------------------------|
|  | Ward |
|  | MC Boundary |
|  | Road |
|  | National Highway |
|  | Water Bodies |
|  | Railway Line |
|  | Forest Land |



Signature

Dr. Meghana Wasankar
Deputy Municipal Commissioner