
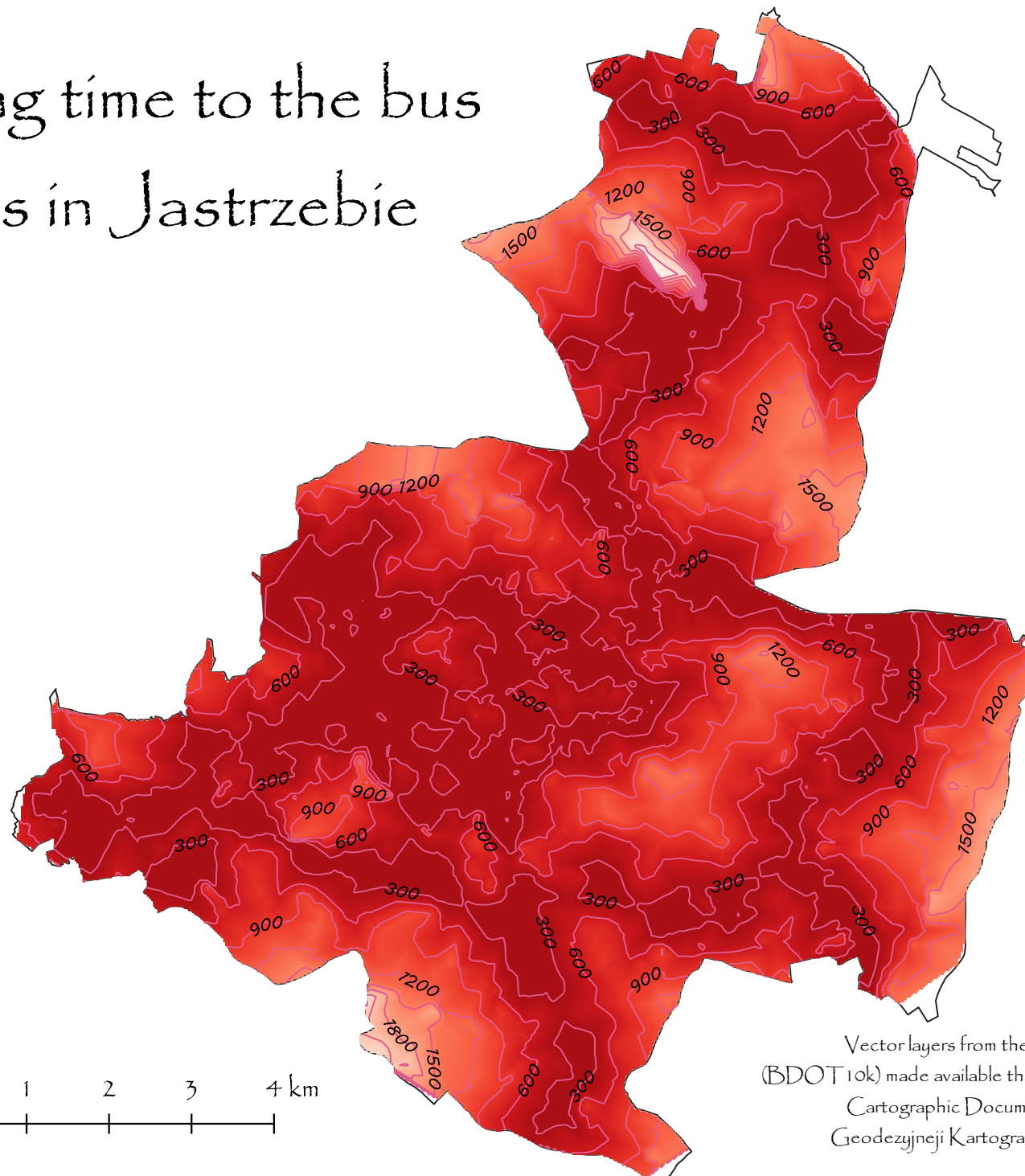
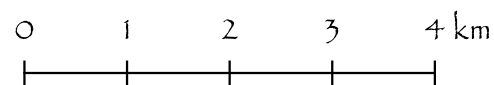



Walking time to the bus stops in Jastrzebie



Time [seconds]



Author: Charles Olaoye
EPSG:2180-ETRS89/Poland CS92
Vector layers from the Database of the Topographical Objects 10k (BDOT 10k) made available thanks to the Regional Center for Geodetic and Cartographic Documentation (Wojewódzki Ośrodek Dokumentacji Geodezyjnej i Kartograficznej) in Katowice (for educational purposes).