Ocean Observing System Instrument Network Infrastructure (SENSORS) Observatory Middleware Framework (OMF) Ocean Observing Initiative: Network for Ocean Research, Network and Interaction (NORIA)



Duane R Edgington MBARI (Monterey Bay Aquarium Research Institute) Moss Landing, California, USA



Agenda today Briefly describe three USA activities defining and prototyping environmental (ocean) instrument interface and data management systems:

- Ocean Observing System Instrument Network Infrastructure (SENSORS)
- Observatory Middleware Framework (OMF)
- Ocean Observing Initiative Network for Ocean Research, Network and Interaction (NORIA)



Prototype funded by NSF 0330428: Ocean Observing System Instrument Network Interface

Common Themes

 Start with experiences and systems developed for single isolated Moored or cabled to shore observatories.

Designing for:

- Collaborative, web access
- Utilizing Service Oriented Architecture
- Incorporating Enterprise Service Bus technology
- Grid enabled

Requirements:

- Multiple, diverse platforms (cabled to shore, moored surface expressions, solar powered, diesel powered, associated autonomous mobile platforms
- Wide geographic distribution
- Thousands of instruments
- Distributed data
- Interactive control
- (near) real-time data acquisition
- Event response



NSF 0330428. SENSORS: Ocean Observing System Instrument Network Interface. 2004-2007.

- "SENSORS" Goal: identify and analyze software 'middleware' requirements for ocean observatories
- First step in standardizing instrument middleware interfaces to system and shore
- Requirements workshop held in 2004
 Application of MOOS (*Monterey Ocean Observing System*) software
 - SIAM (Software and Applications for MOOS) Data Acquisition system
 - SSDS (Shore Side Data System) Meta-data driven catalog and archive
 - PUCK (plug and work technology) instrument interface/metadata mgmt

 Prototype on Monterey Accelerated Research System (MARS) cabled to shore testbed



Some SIAM design goals

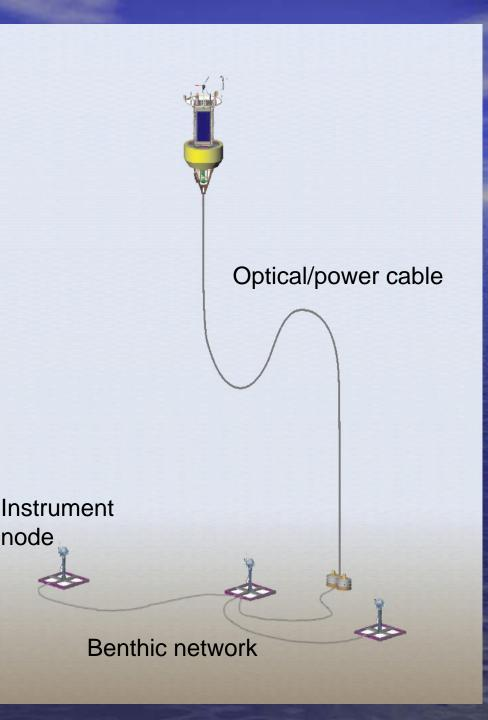
- Self-configuring system
 - Minimize manual configuration, improve efficiency and reliability
 - Scalable to many instruments

Interoperability

 Instruments and associated software components can be used in multiple observatories



SIAM: Software Infrastructure and applications for MOOS





MOOS Science Experiment

Deployed in Monterey Canyon July, 2006

(c) 2000 MBA

Shepard Meander



St Providence

Benthic node, 3200 meters

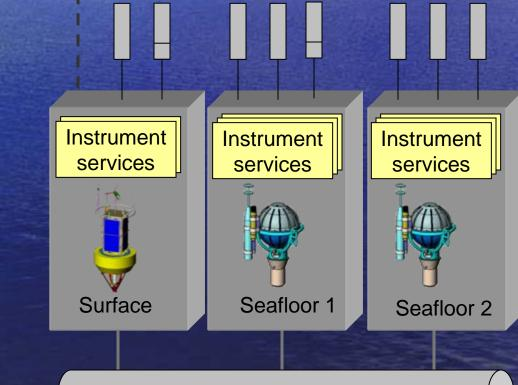


MOOS: Monterey Ocean Observing System

SIAM Instrument Services

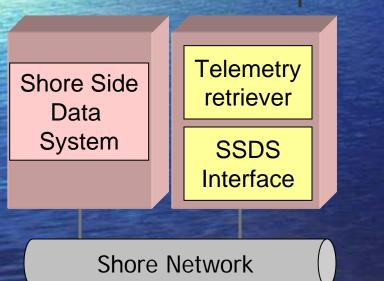
Intermittent RF

Standard network interface to access diverse serial instruments Get data/metadata, configure instrument, manage power, etc – same Application Programming Interface for any instrument!



At-sea Moored Network

Scalable to large-scale systems containing many instruments, many kinds of instruments



Monterey Accelerated Research System (MARS)



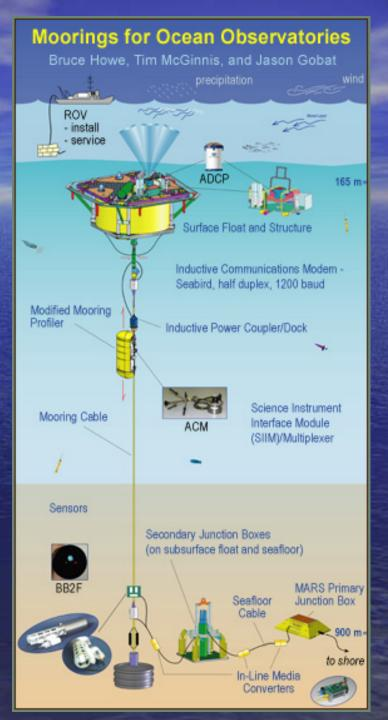
ALOHA/MARS

The ALOHA/MARS mooring sensor network combines adaptive sampling methods with a moored deep-ocean sensor network.

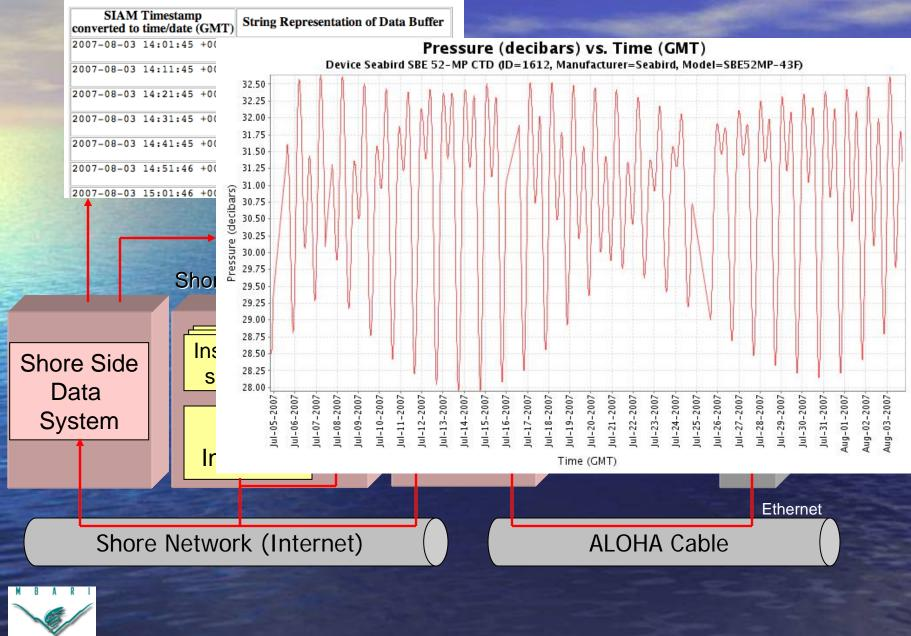
- MBARI supplied SIAM services and SSDS interfaces for two instruments:
 - CTD: SeaBird SBE-52MP
- Scattering/Fluorometer: Wetlabs ECO-BB
 Working on ADCP: RDI

Workhorse Sentinel

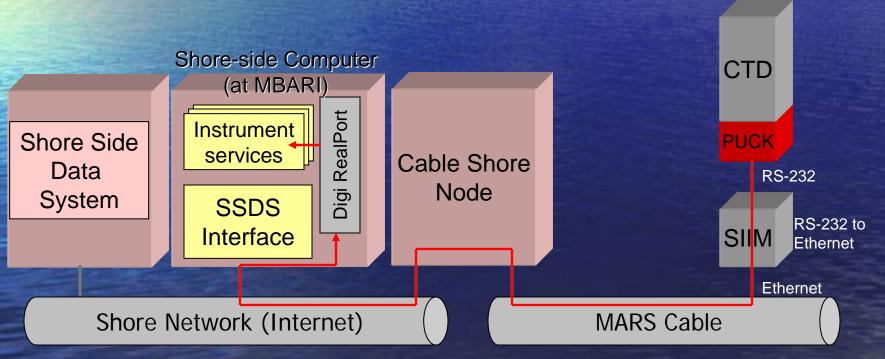




SENSORS and ALOHA



SENSORS and MARS





Observatory Middleware Framework (OMF) Project

- Evaluate Enterprise Service Bus (ESB) technology for the federation of instruments deployed within different observatories
- Design and develop crosscutting observatory functions including:
 - Governance
 - Policy enforcement

Team:

- University of Illinois Urbana Champagne, National Center for Supercomputing Applications (NCSA)
- Monterey Bay Aquarium Research Institute (MBARI)
- Scripps Institution of Oceanography (SIO)
- \$500K (US), 3 year, starting fall 2007

OMF Conceptual Architecture

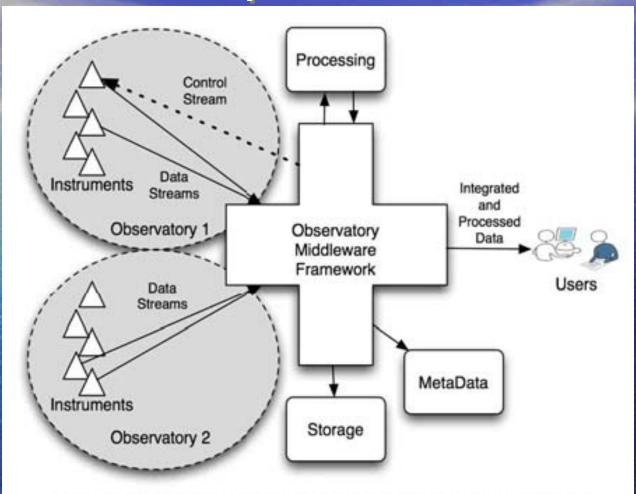
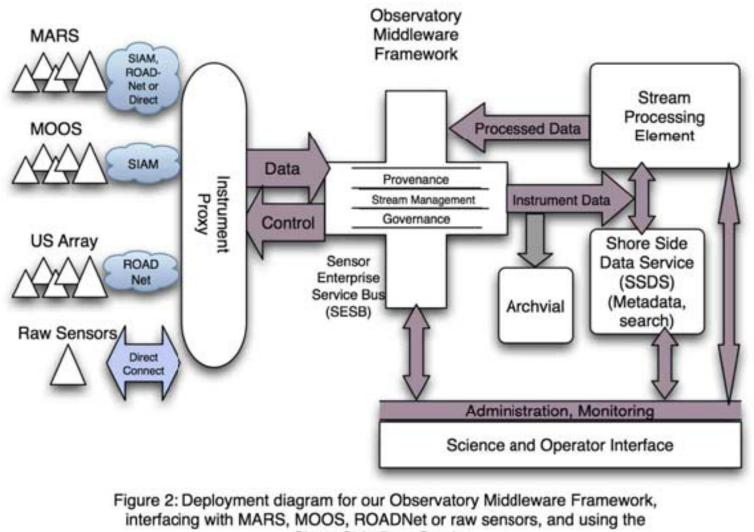


Figure 1: Conceptual architecture of our Observatory Middleware Framework, showing integration of sensor data streams from multiple observatories, processing of streams, and delivering of processed data. Provenence information is collected as metadata. Governance functionality (not show) provides access control.



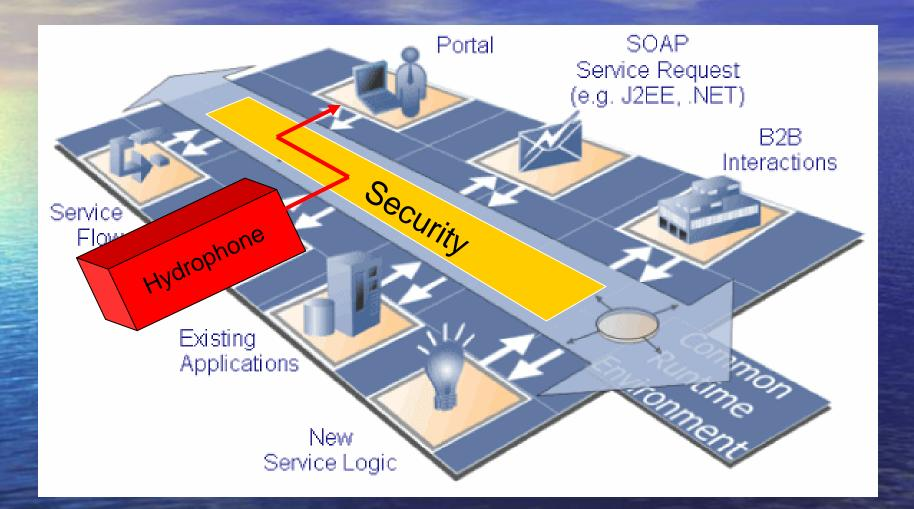
OMF Prototype



Shore Side Data Service.



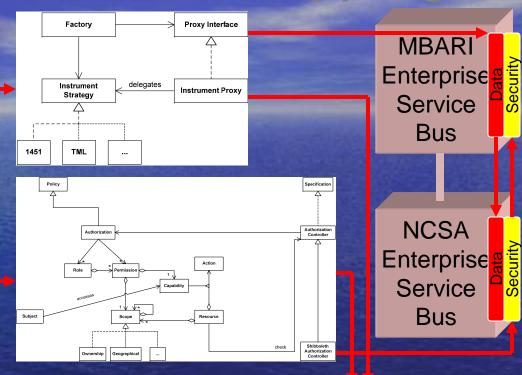
SENSORS and CI Prototyping





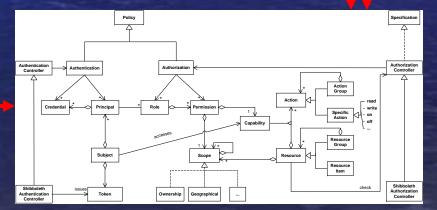
SENSORS and CI Prototyping














SENSORS and CI Prototyping





Ocean Observatories Initiative Cyberinfrastructure Project: Network for Ocean Research, Network and Interaction (NORIA)

 Funded by NSF. Administered by Joint Oceanographic Institutions (JOI)
 Initial award, \$29 Million (US), 6 years, starting end 2007 (preliminary design review)
 Potential extension to \$42M over 11 years



OOI CI Scenarios

- The project's architecture will be configured for certain basic scenarios, including:
 - Monitoring and control of a single observatory, or of multiple observatories;
 - Detecting and responding to an event;
 - Fusion of data from an observatory with a pre-existing ocean model;
 - Design of field experiments;
 - Creation of 'virtual' observatories by combining components distributed among multiple physical observatories.

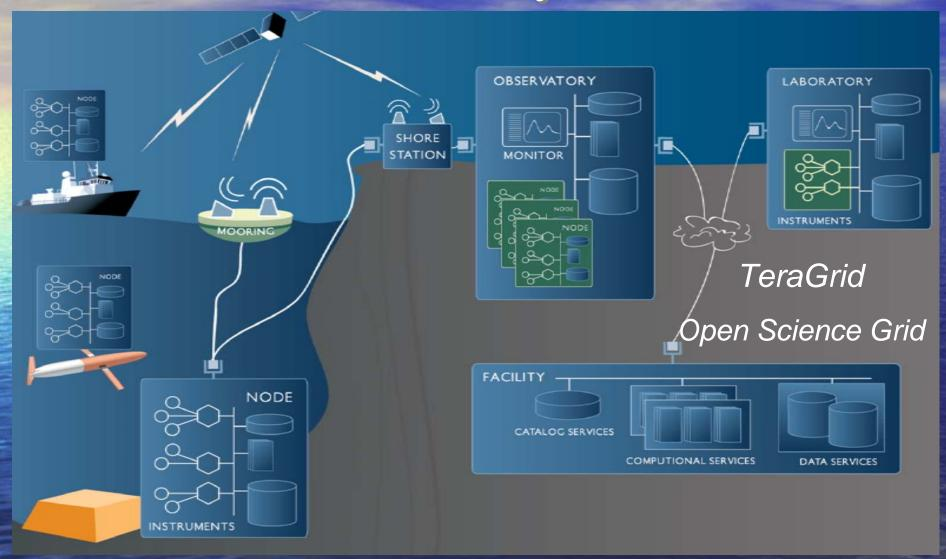


NORIA Architecture Features

- Leverage the integrative principles of modern, service-oriented computer architecture
- Adopt Enterprise Service Bus, to integrating sensors, storage, scientific laboratories and computing
- Reuse the same software over many scales -- coastal, regional and global



Ocean Observatory Schematic



M B A R I

Partners in the OOI Cyberinfrastructure project include

Univ California San Diego

o Scripps Institution of Oceanography
o Calif Inst for Telecommunications and Information Tech (Callt2)
o San Diego Supercomputer Center
o National Center for Microscopy and Imaging Research

Academic Partners

o NASA Jet Propulsion Laboratory
o Massachusetts Inst of Tech, Center for Ocean Engineering
o Monterey Bay Aquarium Research Institute
o North Carolina State University, Dept. Computer Science
o Rutgers University, Coastal Ocean Observatory Lab
o University of Chicago, Globus
o Univ Southen California, Information Sciences Institute
o Univ Illinois UC, National Center for Supercomputing Applications
o Woods Hole Oceanographic Institution

Corporate Partners o Raytheon o Triad Project Management

M B A R I



Duane Edgington

duane@mbari.org

http://www.mbari.org/rd/sensors/sensors.htm

