

## Key to lines and symbols

Bakerloo	Victoria	Station in both fare zones	National Rail
Central	Waterloo & City	Interchange stations	Riverboat services
Circle	DLR	Step-free access from street to train	Airport
District	London Overground	Step-free access from street to platform	Victoria Coach Station
Hammersmith & City	Emirates Air Line cable car (Special fares apply)		
Jubilee	TFL Rail		
Metropolitan	London Trams		
Northern	District line open at weekends and on some public holidays		
Piccadilly			

## Check before you travel

† Holland Park  
Station closed until early August 2016.

† Paddington  
Bakerloo line trains not stopping at this station until mid-August 2016.

† Services for these stations are subject to variation.  
Please search 'TfL stations' for full details.

## London Overground

----- South Tottenham to Barking  
No service from early June 2016 until February 2017.

----- Gospel Oak to Barking  
No weekend service until February 2017.  
No weekday service from late September 2016 until February 2017.

## Rail replacement bus services:

- Service J: Gospel Oak - Upper Holloway - Crouch Hill - Finsbury Park - Harringay Green Lanes - Seven Sisters (for South Tottenham)
- Service T: Walthamstow Central - Leyton Midland Road - Leytonstone High Road - Wanstead Park - Woodgrange Park - East Ham - Barking

tfl.gov.uk

24 hour travel information  
0343 222 1234\*

\*Service and network charges may apply.  
See tfl.gov.uk/terms for details.
































































































Sign up for email updates  
tfl.gov.uk/emailupdates

@TfLTravelAlerts



















































Grid	Station & facilities	Zones
D8	Abbey Road	2
D2	Action Central	2
F7	Action Town  P	3
F8	Addington Village	Specialist
F9	Addington Village	Specialist
D6	Alldridge	2
D7	Alldridge East	2
D7	All Saints	2
C2	Alpertner H	1
F1	Ampthill  P  H	3
F6	Ampney Way	Specialist
F7	Anerley  S	3
C6	Angel	1
F8	Arbury	Specialist
B5	Archway	2
A6	Arncliffe Grove  P	3
B6	Arsenal	2
B8	Avenue Road	Specialist
C4	Baker Street H	1
F4	Balham	3
D6	Bank  (DLR only)	2
S3	Barclay	3
C8	Barking  P  H	3
B8	Barkingside  P  H	3
B9	Barnes Court H	3
C9	Baywater	3
D9	Beckton	3
E9	Beckenham Road	Specialist
E9	Beckenham Junction	Specialist
P2	H (National Rail only)	2
D9	Bedford Lane	3
C9	Becontree H	3
F5	Beddington Lane	Specialist
D6	Belgrave Walk	3
F5	Belmont	3
D6	Bermingham	3
C7	Bethnal Green	3
(Central Line)		
C7	Bethnal Green	3
C7	Bethnal Green Overground	3
E8	Birkbeck	Specialist
D8	Blackfriars	3
F8	Blackhorse Lane	Specialist
D7	Blackhorse Road  P  S  H	3
D7	Blackwall	3
A5	Bond Street	3
E5	Borough Green	3
B5	Bowdon Manor H	3
C7	Bow Church	3
C7	Bow Road	3
B4	Brent Cross	3
B5	Brent Cross  P  H	3
F5	Brixton	3
E7	Brooklyn	3
C8	Bromley-by-Bow	2
B7	Brompton	3
B3	Brondebury Park	3
A7	Browse Grove	3
A8	Buckhurst Hill  P  H	3
A4	Bunt Oak P	3
A7	Burton Park	3
A3	Bushey  P	3
B6	Caledonian Road	3
B6	Caledonian Road	3
C7	Cambridge Heath	2
B5	Camden Road	3
C7	Camden Town T	2
D7	Canary Wharf	2
D7	Canary Wharf  H	2
D8	Canning Town  H	2
D5	Canons Street H	3
A3	Canons Park P	3
A3	Canons Park P  H	3
A3	Carpenters Park	3
F7	Cardwell	Specialist
F7	Chandlers Lattimer	3
P5	Chalk Farm	3
B5	Chalk Farm	3
S5	Chancery Lane	3
S5	Chancery Lane	3
A1	Chessam P  H	3

Airport Stations & facilities	Zones
D7 Chessington P $\frac{1}{2}$ $\frac{1}{2}$ H	4
A8 Chigwell P $\frac{1}{2}$ H	4
D7 Chingford P $\frac{1}{2}$ $\frac{1}{2}$ H	5
D7 Chiswick Park	Special
A9 Cuckfield P $\frac{1}{2}$ H	Special
A1 Chorleywood P $\frac{1}{2}$ $\frac{1}{2}$ H	1
F4 Clapham Common $\frac{1}{2}$	2
E4 Clapham High Street $\frac{1}{2}$	2
E4 Clapham Junction	2
E4 Clapham North $\frac{1}{2}$	2
F7 Clapham South $\frac{1}{2}$	2/3
B7 Clayton P $\frac{1}{2}$ H	2
F4 Colindale P $\frac{1}{2}$ H	1
F4 Colliers Wood $\frac{1}{2}$	3
F8 Coombe Lane	Special
C5 Crescent Garden	Special
D7 Croft Road P $\frac{1}{2}$ H	2
B6 Crouch Hill P $\frac{1}{2}$	3
D8 Croydon P $\frac{1}{2}$ H	3
D8 Croyley P $\frac{1}{2}$	3
F6 Crystal Palace P $\frac{1}{2}$ H	3/4
D7 Cussey Farm	Special
E7 Cutty Sark for Maritime Greenwich $\frac{1}{2}$ $\frac{1}{2}$	2/3
D9 Cyprus	3
D9 Dagenham East	5
D9 Dagenham Heathway	5
D7 Dalton Junction	2
D7 Dartford P $\frac{1}{2}$ H	2
A8 Debden P $\frac{1}{2}$ H	6
F5 Denmark Hill	2
D7 Deptford Bridge $\frac{1}{2}$	3
D7 Devon Valley P $\frac{1}{2}$ H	3
B3 Dollis Hill	3
F3 Donnadon Road	Special
C1 Ealing Broadway H	3
D2 Ealing Common	3
D3 Eart's Court H	1/2
C2 East Acton	Special
D7 East Croydon	Special
D7 East Green P $\frac{1}{2}$ $\frac{1}{2}$ H	2
C8 East Ham $\frac{1}{2}$	3/4
D8 East India $\frac{1}{2}$	3
E3 East Putney $\frac{1}{2}$	2/3
D8 Eastlebury	Special
A4 Edgware	1
C3 Edgware Road (Bakerico)	1
A4 Edgware Road	1
(Circle/District/Hackney)	
E5 Edmonton Green	2
E8 Elmers End P $\frac{1}{2}$ H	6
E8 Elmers End P $\frac{1}{2}$ H	Special
D9 Elm Park P $\frac{1}{2}$	3
D7 Epsom P $\frac{1}{2}$ $\frac{1}{2}$ H	2
D8 Embankment	2
D9 Emerson Park P $\frac{1}{2}$	3
D8 Emirates Greenwich Peninsula	Special
D8 Emirates Royal Dock	Special
A7 Enfield Town $\frac{1}{2}$ $\frac{1}{2}$ H	3
A8 Epping $\frac{1}{2}$ $\frac{1}{2}$ H	3
C5 Essex	Special
C5 Euston Square	1
(London Underground only)	
A8 Fairlop P $\frac{1}{2}$ H	4
C3 Farringdon	3
F8 Fieldway	Special
A5 Finchley Central P	2
B4 Finchley Road P	2
D7 Finsbury Park P	3
B6 Finsbury Park $\frac{1}{2}$	2
B8 Forest Gate $\frac{1}{2}$	3
D7 Forest Hill P $\frac{1}{2}$ $\frac{1}{2}$	3
E3 Fulham Broadway	2
D9 Gallions Reach $\frac{1}{2}$ $\frac{1}{2}$	3
B8 Gants Hill	3
F7 George Street	Special
D9 Gloucester Road	3
D3 Gloucester Road	3

Bid	Location & Facilities	Zones
B4	Golders Green H <sup>1</sup>	3
C3	Goldhawk Road	2
C3	Good Street	1
B8	Goswames <sup>5</sup>	5
B5	Gosport <sup>2</sup> H <sup>1</sup> H <sup>2</sup> H <sup>3</sup> H <sup>4</sup>	4
A9	Grange Hill H <sup>1</sup>	4
F8	Gravel Hill <sup>1</sup>	Special
D4	Great Portland Street	1
D4	Green Park H <sup>1</sup>	1
E7	Greenway <sup>2</sup>	2/3
E2	Gunnembury	3
B7	Hackney Central P <sup>5</sup> H <sup>1</sup>	2
B7	Hackney Downs <sup>5</sup>	2
B7	Hackney Wick <sup>5</sup>	2
C7	Haggerston <sup>5</sup>	2
D3	Hainault P <sup>5</sup>	2
D3	Hammersmith <sup>5</sup>	2
B4	Hamstead <sup>2</sup>	2/3
B5	Hamstead Heath <sup>5</sup>	2
C2	Hanger Lane H <sup>1</sup>	2
B5	Harlesham <sup>5</sup>	2
A9	Harold Wood P <sup>5</sup> H <sup>1</sup>	6
A6	Harringay Green Lanes	3
E8	Harrowing Road	Special
A3	Harrow & Wealdstone <sup>5</sup>	3
B7	Harrow-on-the-Hill <sup>5</sup>	5
A3	Hatch End P <sup>5</sup>	6
E1	Hatton Cross P <sup>5</sup>	5/6
A3	Headdon Lane <sup>5</sup>	5
E1	Heathrow Terminals 1 & 2	6
E1	Heathrow Terminal 3	6
E1	Heathrow Terminal 5 H <sup>1</sup>	5
A4	Hendon Central H <sup>1</sup>	3/4
B7	Heron Quays <sup>5</sup>	2
B5	High Barnet <sup>5</sup>	2
D3	High Street Kensington	1
A7	Higams Park P <sup>5</sup>	4
B6	Highbury & Islington <sup>5</sup>	2
B5	Hillingdon <sup>5</sup> Overground only	3
B5	Hillgate P <sup>5</sup>	3
A1	Hillingdon P <sup>5</sup> H <sup>1</sup>	6
C3	Holborn	1
A4	Holloway Park T <sup>5</sup>	2
B6	Holloway Road	2
C7	Hornet <sup>5</sup>	2
E7	Honor Oak Park <sup>5</sup>	3
B9	Hornchurch P <sup>5</sup>	2
D1	Hounslow Central <sup>5</sup>	2
D1	Hounslow East P <sup>5</sup> H <sup>1</sup>	4
D1	Hounslow West P <sup>5</sup>	5
C7	Hoxton <sup>5</sup>	1/2
D4	Hyde Park Corner	2
A1	Ichkenham P <sup>5</sup>	6
B8	Ilford P <sup>5</sup> H <sup>1</sup>	2
E3	Imperial Warth <sup>5</sup>	2
E7	Island Gardens <sup>5</sup>	2
B5	Islington <sup>5</sup>	2
B3	Kensal Green	2
B3	Kensal Green <sup>2</sup>	2
D3	Kensington (Olympia)	2
P5	Kensington	2
B5	Kensington Central	2
D2	Kensington Town West <sup>5</sup>	2
B3	Kenton	4
E2	Kew Gardens <sup>5</sup> H <sup>1</sup>	3/4
B4	Kilburn <sup>5</sup> H <sup>1</sup>	2
C3	Kilburn High Road <sup>5</sup>	2
E9	Kings Cross <sup>5</sup>	2
E9	King George V <sup>5</sup>	2
E9	King Henry's Drive <sup>5</sup>	Special
C5	King's Cross St. Pancras	1
B3	Kingsbury <sup>5</sup>	4
D4	Kingsbridge	1
C3	Ladbroke Grove <sup>5</sup>	2
E5	Lambeth North	2
C4	Lancaster Gate	2

Grid	Station & facilities	Zones
G7	Langdon Park 	
C3	Latimer Road 	
F7	Lebanon Road 	Special 
D5	Leicester Square 	
D7	Leisham 	2/3 
B8	Leyton 	
B7	Leyton Midland Road 	
B8	Lyestowne P 	3/4 
B8	Lyestowne High Road 	
D7	Limehouse 	2 
G6	Liverpool Street   	
F8	Lloyd Park 	Special 
F8	London Bridge 	
F7	London City Airport 	
C7	London Fields 	
A8	Loughton P 	
C3	Maida Vale 	2 
B6	Manor House 	2/3 
B8	Manor House 	
D5	Mansion House 	
C4	Marble Arch 	
B8	Marlyland 	
C4	Marlyland 	
F3	Merton Park 	Special 
F7	Mill End 	2 
A5	Mill Hill East P 	
F5	Milcham 	Special 
F5	Mitcham Junction 	
D6	Monument 	1 
A4	Moor Park 	
C6	Moorgate 	6 
F4	Morden Road 	Special 
C3	Mornington Crescent 	
D7	Mudchute 	2 
B3	Neasden 	3 
F9	New Addington 	Special 
F9	New Cross 	
F9	New Cross Gate 	
B8	Newbury Park P 	
C2	North Acton 	2/3 
C2	North Ealing P 	
D8	North Greenwich 	2/3 
A2	North Harrow 	5 
B3	North Wembley 	
D1	Northfields 	3 
B1	North Hill 	4 
B3	Northwick Park 	
A2	Northwood P 	6 
A2	Northwood Hills	6
F7	North Junction P	
C3	Notting Hill Gate	

Ed	Station & facilities	Zones
E3	Parsons Green 	2
E6	Peckham Rye 	4
E7	Penge West   	2
C1	Perivale 	1
F4	Phipps Bridge 	Special
D4	Piccadilly Circus  	1
A4	Pimlico	1
D2	Pinner  	5
C3	Plowest	3
D8	Pontoon Dock 	2
D7	Poplar 	4
B3	Portsmouth Road	4
D9	Price Regent 	3
C2	Princes Hill Lane 	2/3
E3	Putney Bridge 	2
C3	Queens Park	2
E6	Queens Road Peckham	2
A3	Queensbury 	4
C3	Queensway 	1
D3	Ravenscourt Park 	2
D2	Rayners Lane 	5
B7	Rictory Road 	2
B8	Redbridge 	2
C4	Reyes Corner 	Special
C4	Rexford Park	2
D2	Richmond  	4
A1	Rickmansworth 	7
A8	Roding Valley 	6
B7	Romford 	3
D7	Rotherhithe 	2
D9	Royal Albert 	3
C3	Royal Oak	2
D9	Royal Victoria 	3
A1	Ruislip 	6
B1	Ruislip Gardens 	5
A2	Ruislip Manor 	6
C3	Russell Square	3
B7	St James Street 	3
D4	St James's Park	1
C4	St John's Wood 	2
B7	St Pauls	3
B7	Sandlands 	Special
B8	Seven Kings 	4
B7	Seven Sisters	3
(Hendon Overground only)		
A9	Shedwell	Special
A9	Shenfield	Special
C3	Shepherd's Bush	2
(Londonderry Overground only)		
D7	Shoreline Victoria	1
D7	Shoreditch High Street	1
A7	Silver Street	4
D4	Slane Square	2
B8	Snarebrook	3
D2	South Acton	3
D2	South Ealing	3
D2	South Hampstead	2
D2	South Harrow	2
D4	South Kensington	1
B3	South Kenton	4
D7	South Quay	2
D2	South Ruislip	5
D7	South Tottenham	3
F4	South Wimbledon	3/4

Station & facilities	Zones
A2 South Woodford  	4
A7 Southbury	5
E3 Southfields 	3
A6 Southgate 	4
E5 Southwark 	2
D2 Stamford Brook 	2
B7 Stamford Hill	3
A3 Stanmore  	5
A8 Star Lane  	2/3
C7 Stepan Green	2
E5 Stockwell 	2
B7 Stoke Newington 	2
B3 Stonebridge Park	3
E5 Tottenham Hale  	2/3
C8 Stratford High Street	2/3
D8 Stratford International 	2/3
B2 Sudbury Hill 	4
B2 Sudbury Town  	4
E7 Surrey Quays 	3
B6 Swiss Cottage 	3
E7 Sydenham 	2
D5 Temple	1
F5 Tooting Lane 	Special
F5 Tooting Vale  	7
A4 Teyton Road 	6
F4 Tooting Beck	3
F4 Tooting Broadway 	3
C3 Tottenham Court Road	1
B7 Tottenham Hale  	3
A5 Totters & Whetstone	4
D6 Tower Gateway  	1
D6 Tower Hamlets	2
B5 Tufnell Park	1
A7 Turney Street 	2
D2 Turnham Green 	2/3
A6 Turnpike Lane 	5
B9 Uxminster 	6
† District line only	
B9 Uxminster Bridge	6
C8 Upney 	3
B6 Upper Holloway  	2
C8 Uppton Park	3
A1 Uxbridge 	6
A4 Vauxhall	1/2
D4 Victoria 	1
F6 Waddon Marsh 	Special
B7 Walthamstow Central	3
† London Overground only	
B7 Walthamstow	3
A8 Queens Road  	2
F6 Wandale Park 	Special
F4 Wandsworth Road 	2
B8 Wanslet 	2
B8 Wanslet Park 	3
D7 Wapping	2
C3 Warren Street	1
C3 Warwick Avenue	2
D5 Waterloo 	1
† District line only	
A2 Watford  	7
A3 Watford High Street 	8

Access from street to platform – refer to map on details


† Visitor Centre

are you leaflet - see map on this travel.

on the TfL stations\* for full details

# UNDERGROUND

Grid Station & facilities Zone  
A3 Watford Junction Spec  
F7 Wellesley Road 6.5 11  
B3 Wembley Central H 6.5 11  
B3 Wembley Park P, 6.5 11  
C2 West Acton H  
D3 West Brompton  
12 London Overground only  
F7 West Croydon 11.5 11  
A5 West Finchley H 6.5 11  
C8 West Ham 6.5 11  
B4 West Hampstead 11  
(H Jubilee line only)



Pioneering,  
design is all

Transported  
showcase o  
on the impa

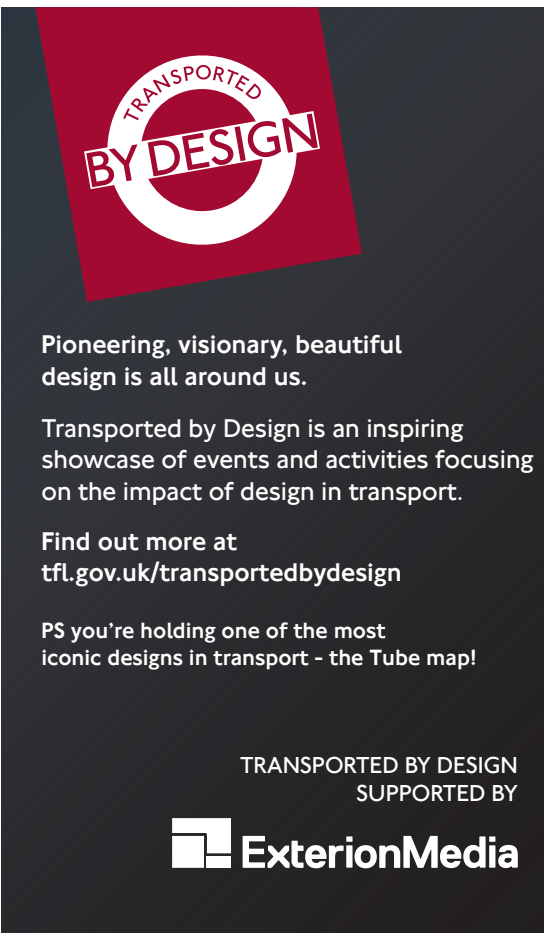
Find out mo  
[tfl.gov.uk/tf](http://tfl.gov.uk/tf)

PS you're hol  
iconic design

Grid	Station & facilities	Zones
B2	West Harrow H	5
D7	West India Quay ↑ ♀♂ H	2
D3	West Kensington	2
A1	West Ruislip P ♀♂ H	6
D8	West Silverton ♀♂	3
C3	Westbourne Park	2
D7	Westferry ♀♂	2
D4	Westminster H ♀	1
C3	White City ♀♂ H	2
A7	White Hart Lane ♀♂	3
C7	Whitechapel	2
B3	Willesden Green ♀♂ H	2/3

Grid	Station & facilities	Zones
B3	Willesden Junction	2/3
E3	Wimbledon P H ⚡	3
E3	Wimbledon Park ⚡	3
A6	Wood Green ⚡	3
D3	Wood Lane H ⚡	2
F8	Woodside ⚡	Special
A7	Wood Street	4
A8	Woodford P H ⚡	4
B8	Woodgrange Park ↑ ⚡	3/4
A5	Woodside Park P ⚡ H ⚡	4
E9	Woolwich Arsenal ⚡	4

## June 2016



Pioneering, visionary, beautiful  
design is all around us.

Transported by Design is an inspiring showcase of events and activities focusing on the impact of design in transport.

Find out more at  
[tfl.gov.uk/transportedbydesign](http://tfl.gov.uk/transportedbydesign)

**PS you're holding one of the most iconic designs in transport - the Tube map!**

TRANSPORTED BY DESIGN  
SUPPORTED BY



**MAYOR  
OF LONDON**



**TRANSPORT  
FOR LONDON**  
EVERY JOURNEY MATTERS