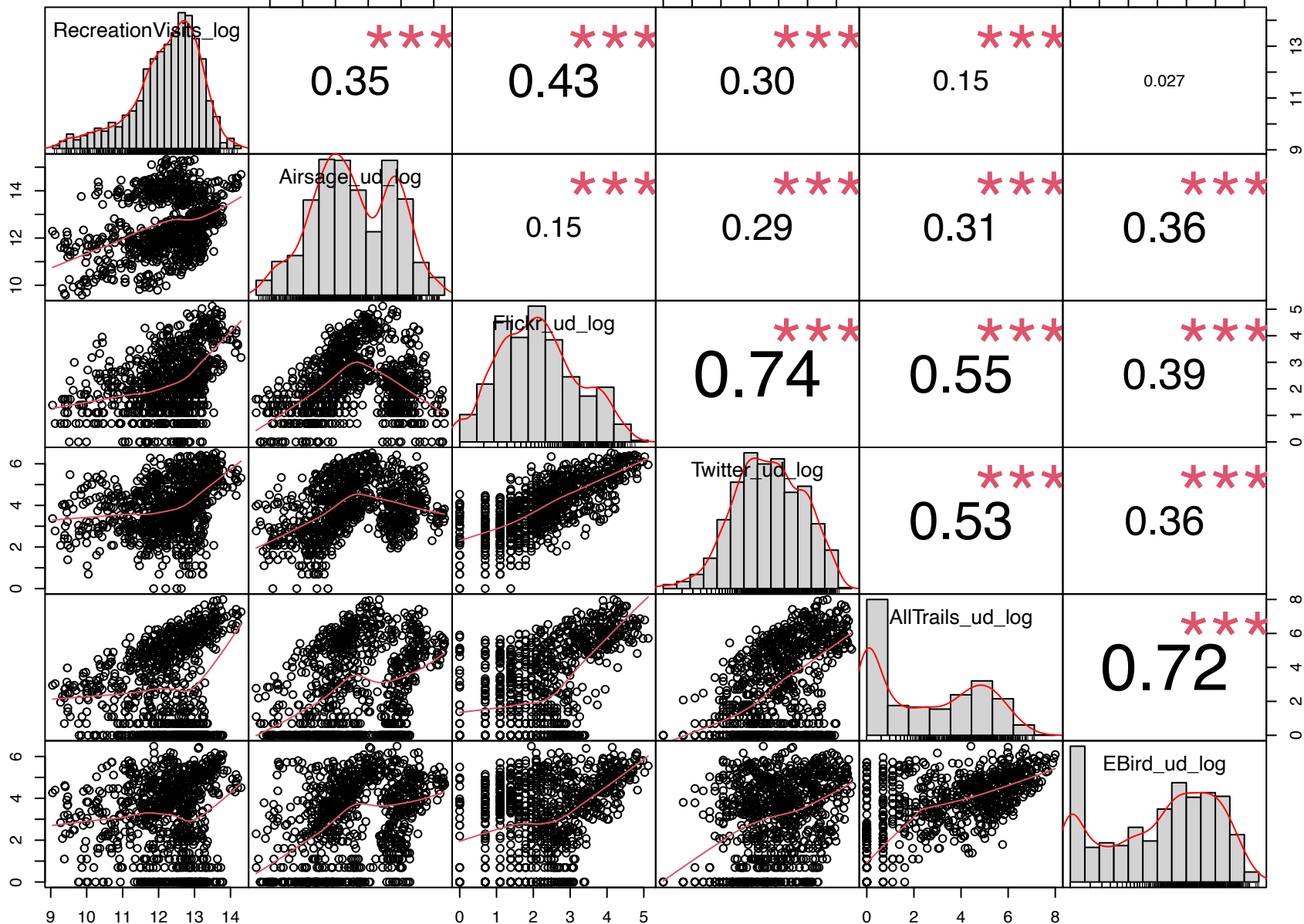


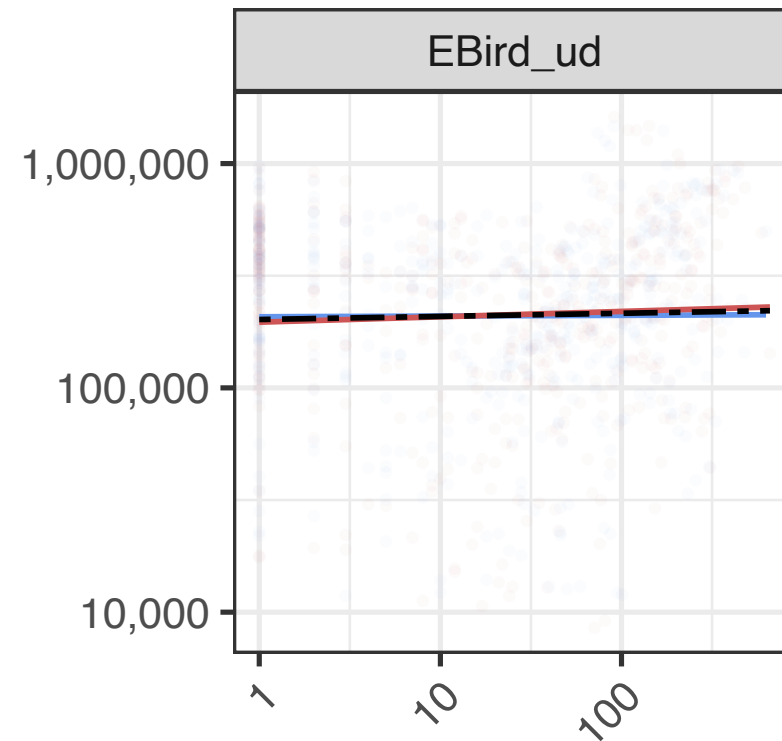
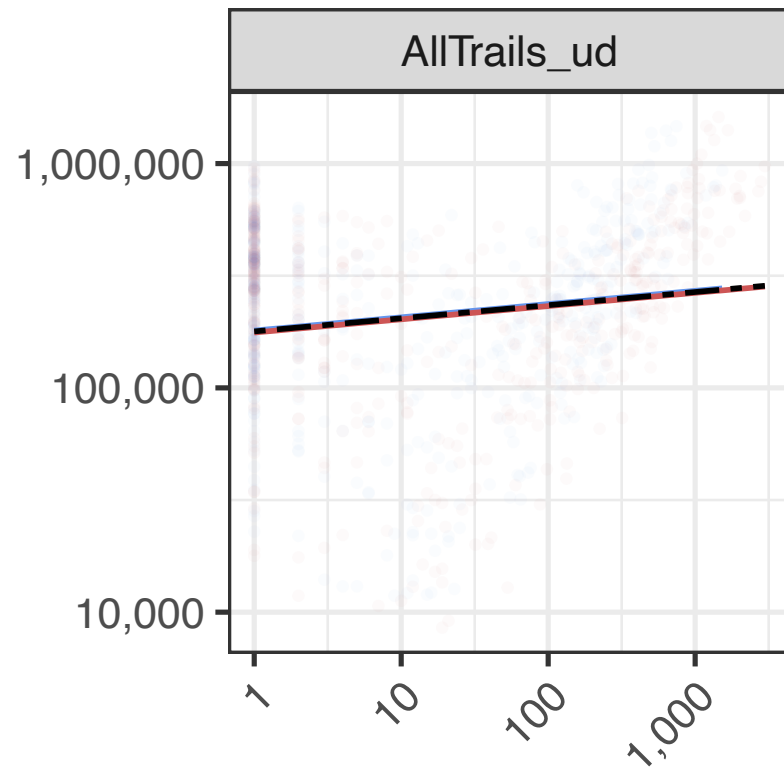
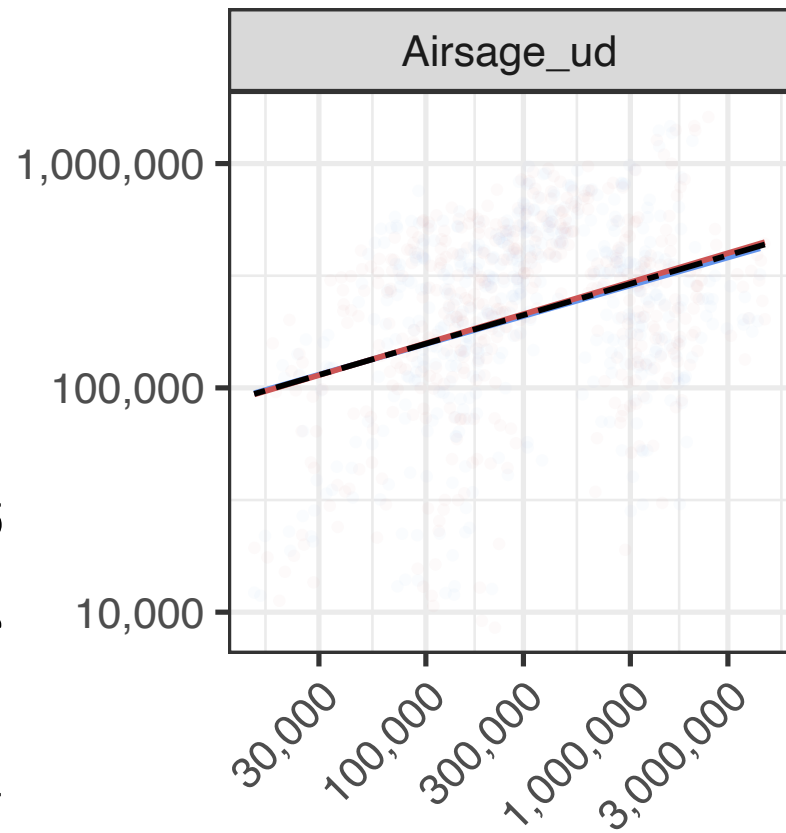
10 11 12 13 14 15

0 1 2 3 4 5 6

0 1 2 3 4 5 6

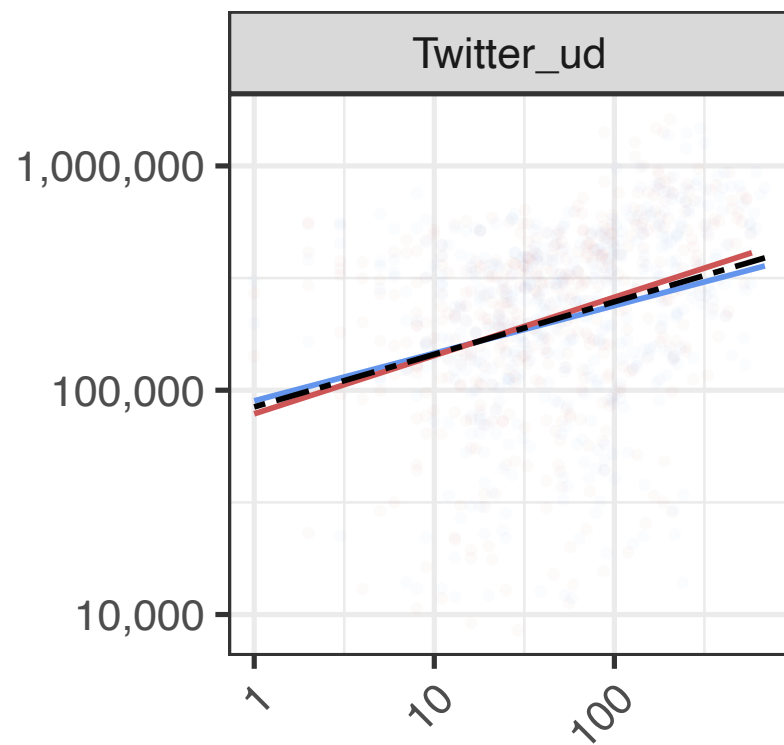
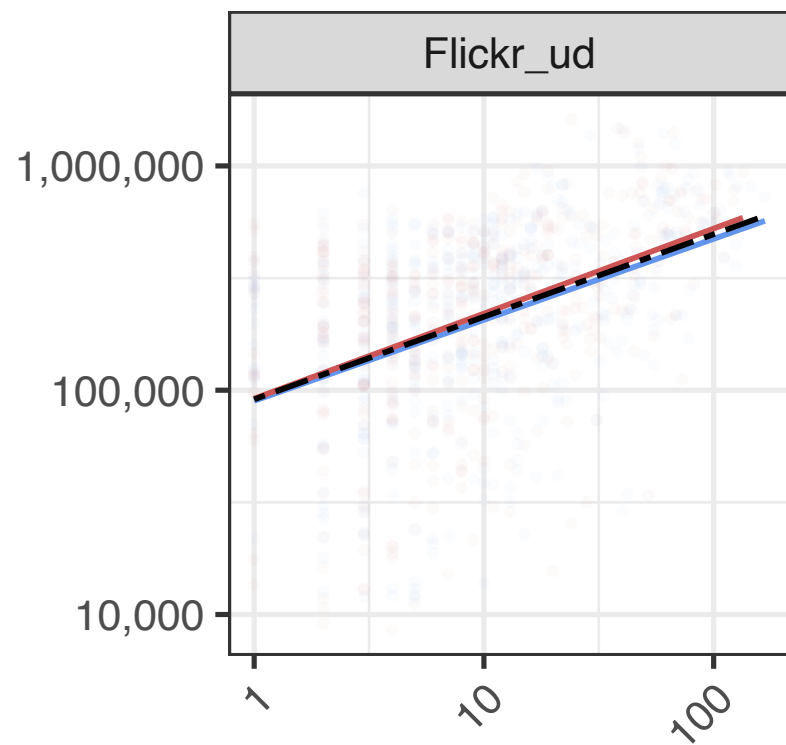


NFS visitors (monthly, log)



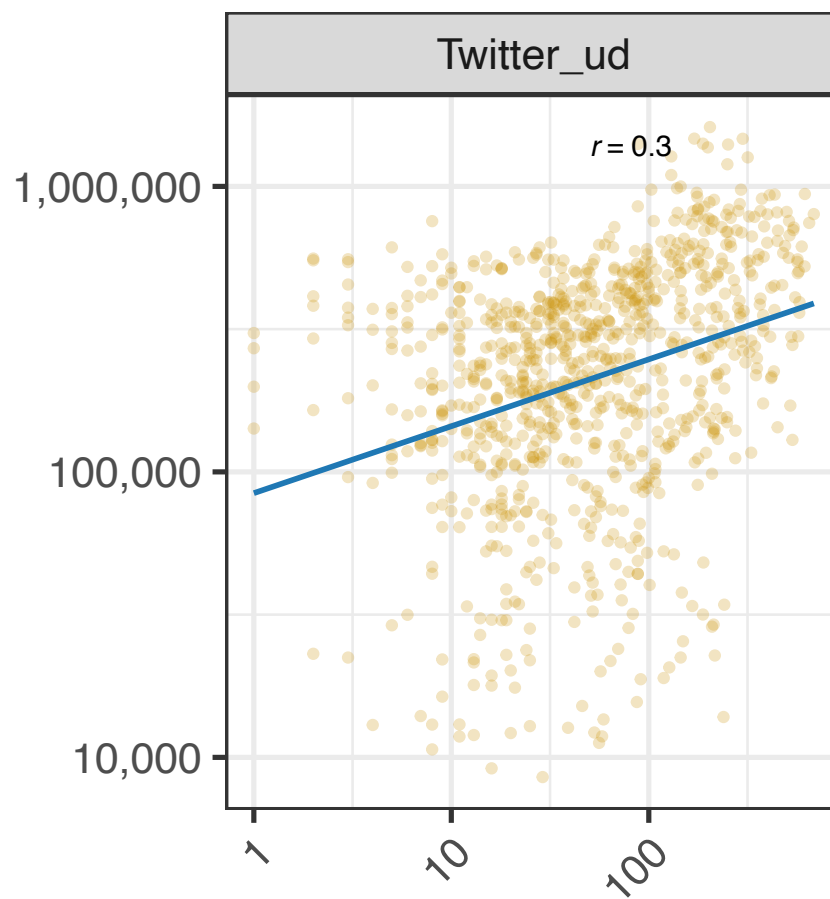
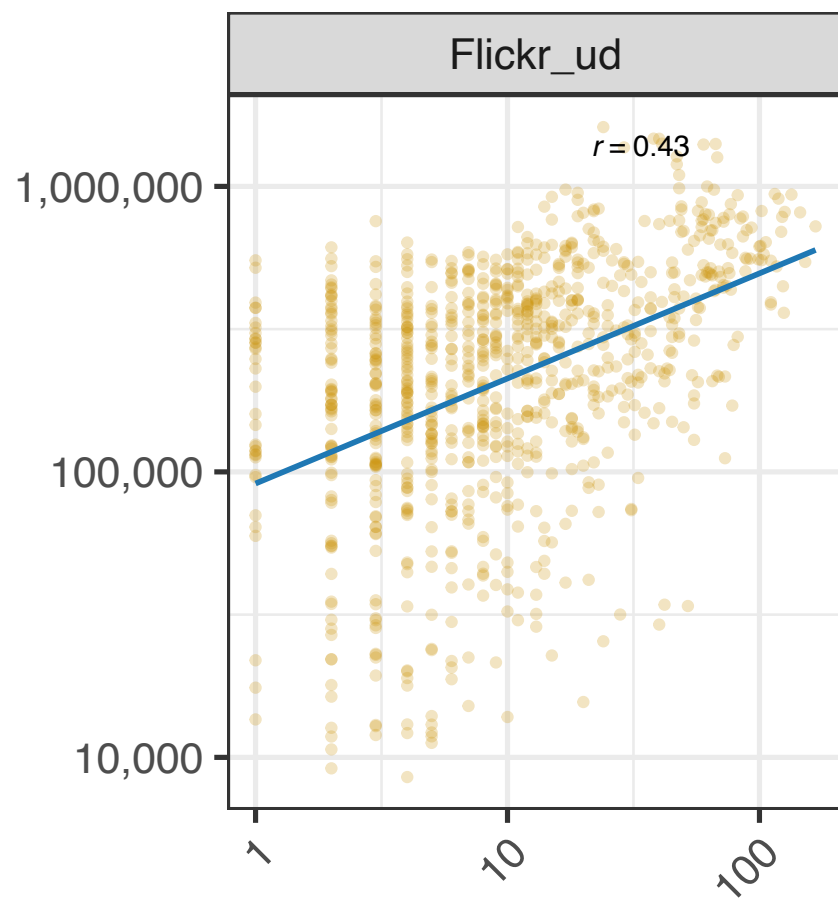
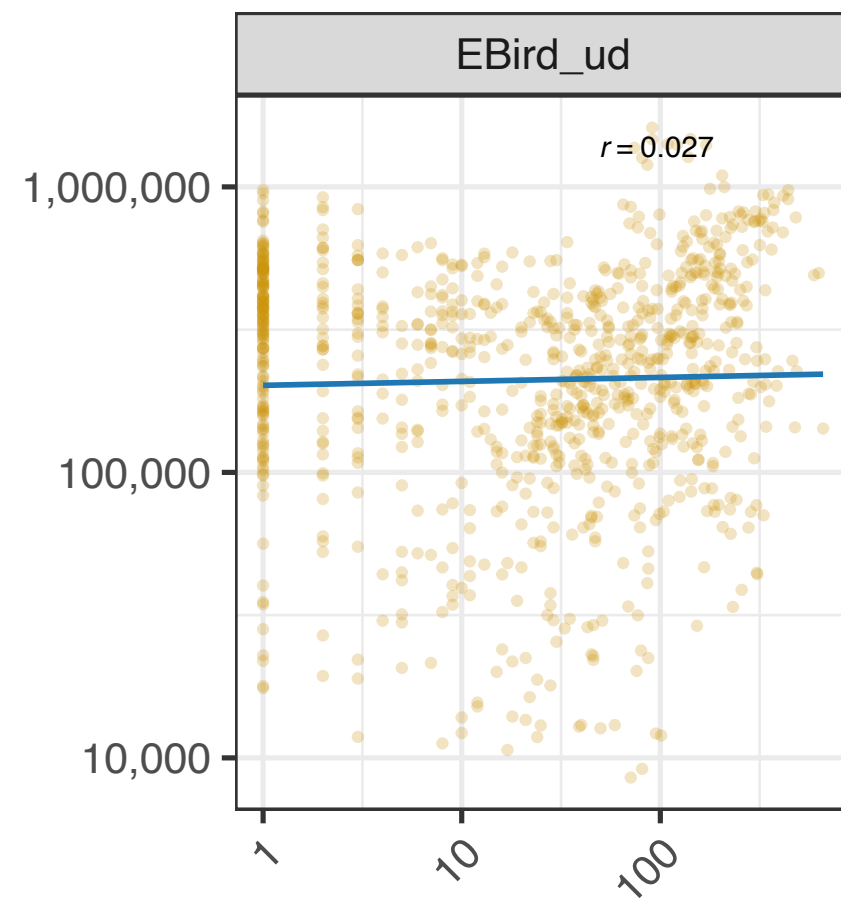
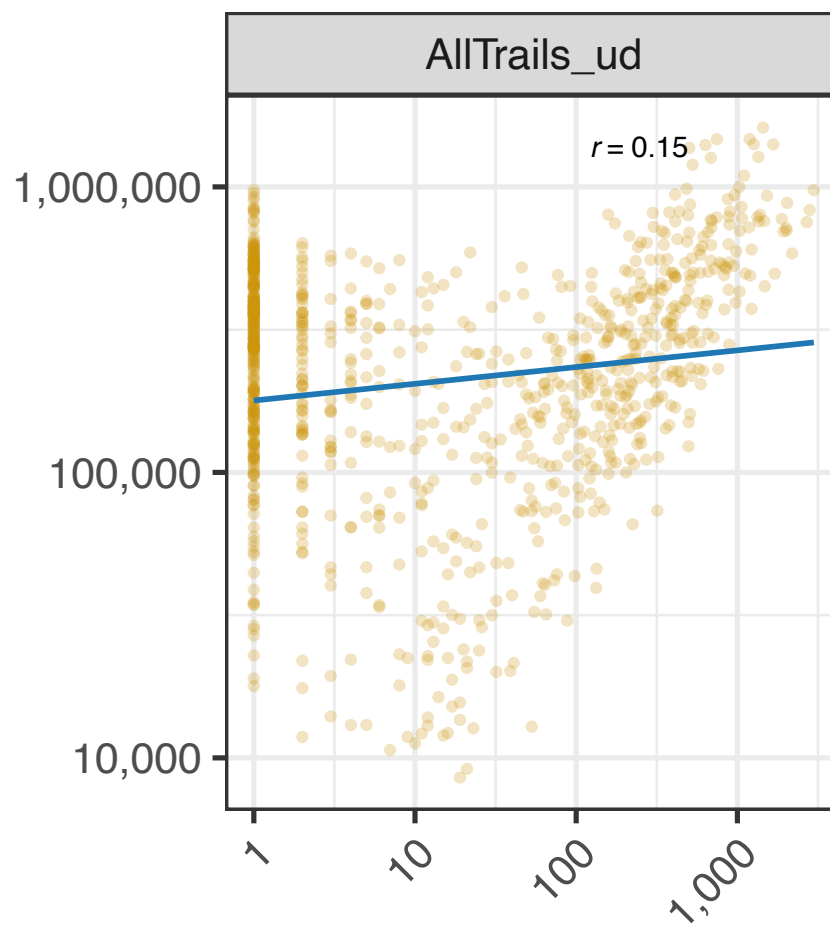
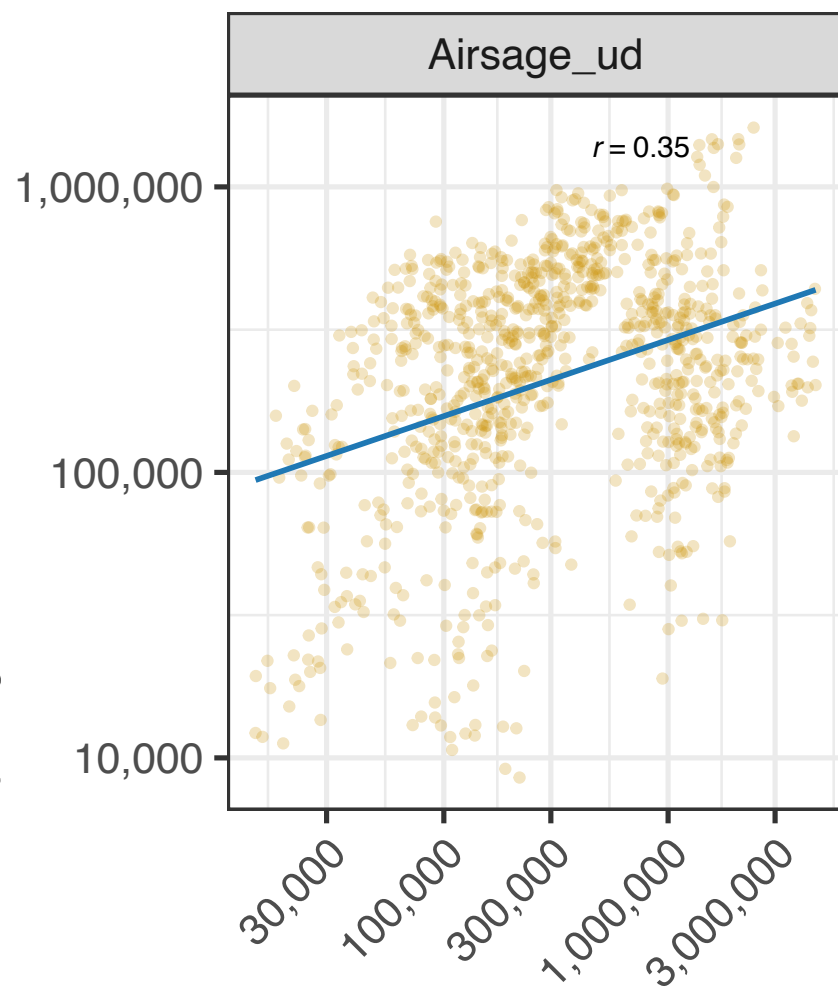
Year

- 2018
- 2019
- Overall



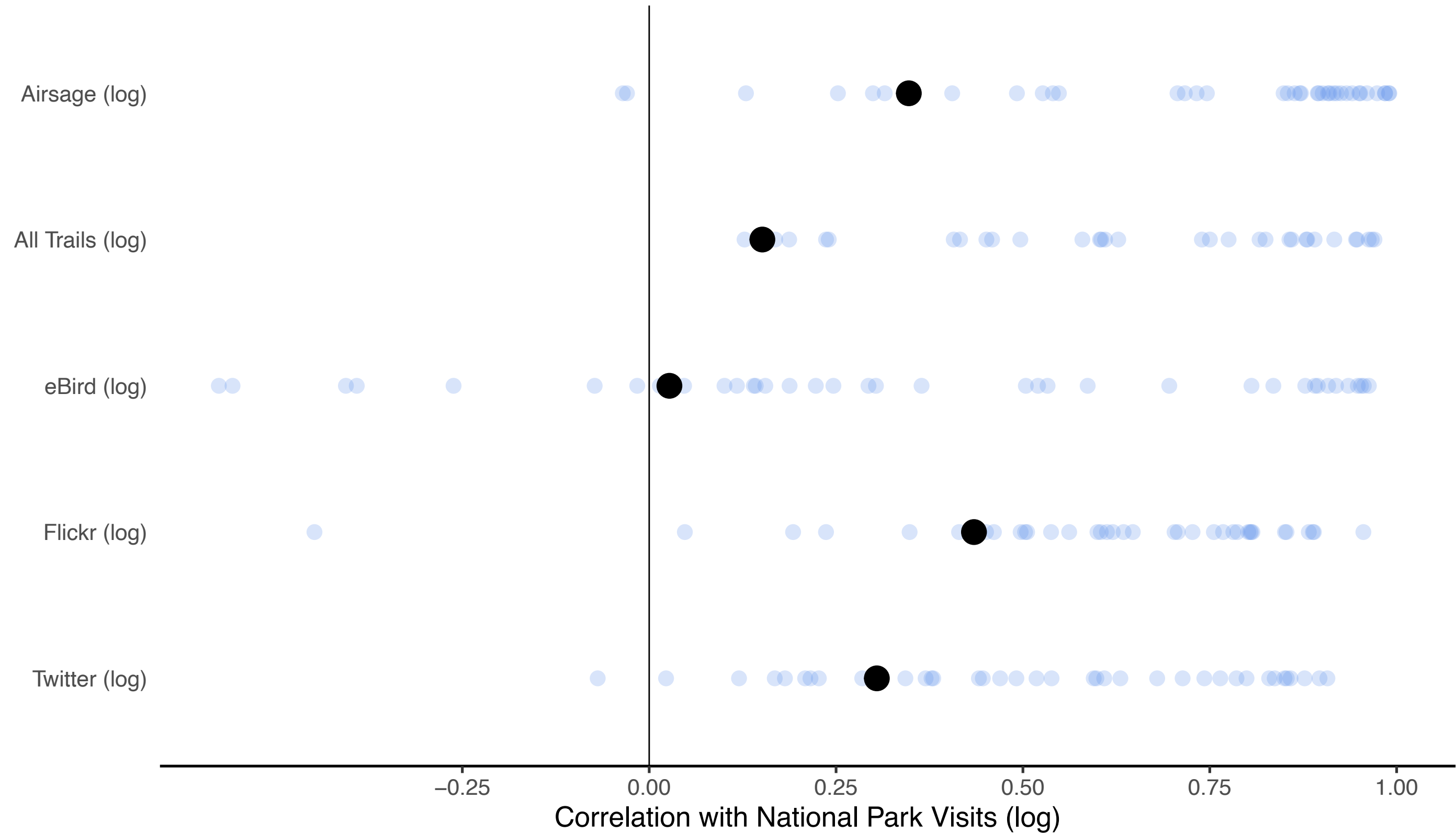
Userdays (monthly, log)

NPS visitors (monthly, log)



Userdays (monthly, log)

Correlation by Park



Correlation by Year

