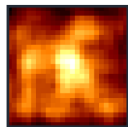


LRR with tracking without Attack


Before Attack

wo.Def



Difference of correlation maps w.r.t. wo. Attack & L1 loss at top

Difference of images w.r.t. wo. Attack

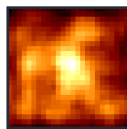


Ground Truth
Prediction



72.1388

After Reconstructed


DISCO



0.3938

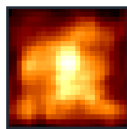


overlap 60.8127




STIR


Correlation maps from tracker



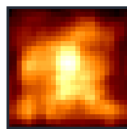
0.3632





overlap 67.7194




LRR wo.Lang.



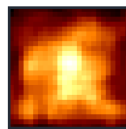
0.3563





overlap 80.2103



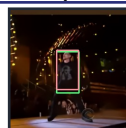
LRR Lang.



0.3477




overlap 81.6231



Distance between ground truth and prediction

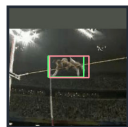
Before Attack

Wo.Def



Difference of correlation maps w.r.t. wo. Attack & L1 loss at top

Difference of images w.r.t. wo. Attack

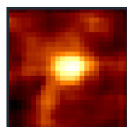


Ground Truth
Prediction

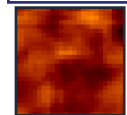
82.0575

After Reconstructed


DISCO



0.4505




overlap 80.4915


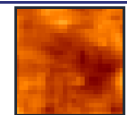


STIR

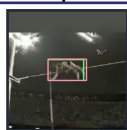
Correlation maps from tracker




0.4854




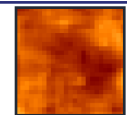
overlap 87.4309



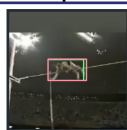
LRR wo.Lang.




0.4468




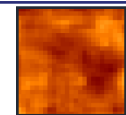
overlap 87.8583



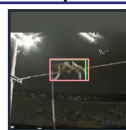
LRR Lang.



0.3495



overlap 89.0510



Distance between ground truth and prediction