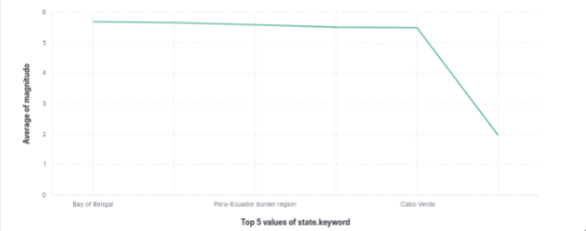


Top 15 regions with avg of significance, depth and magnitude

Top 14 values of state.keyword	Average of significance	Average of depth	Average of magnitude
Bay of Bengal	500	21.8	5.7
South Shetland Islands	498	10	5.667
Peru-Ecuador border region	482	147.8	5.6
South Atlantic Ocean	475	13.833	5.517
Cabo Verde	472	10.667	5.5
east of the South Sandwich Islan	467	10.45	5.475
South Indian Ocean	462	15.223	5.462
Afghanistan-Pakistan border regi	449	29.2	5.4
Cuba region	449	13.5	5.4

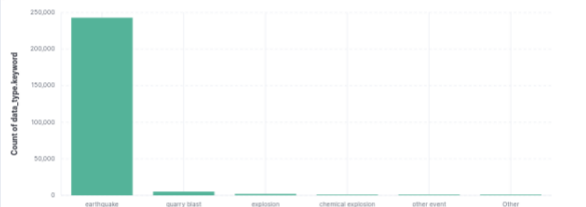
Top 5 Regions based on Avg magnitude



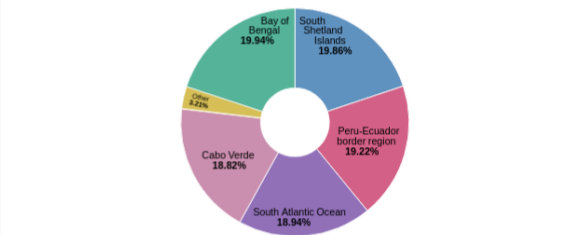
Top 5 regions based on no. of calamities



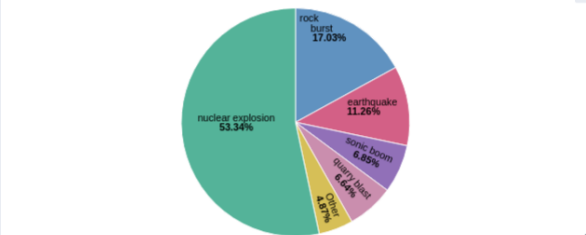
Calamities based on the no. of occurrences



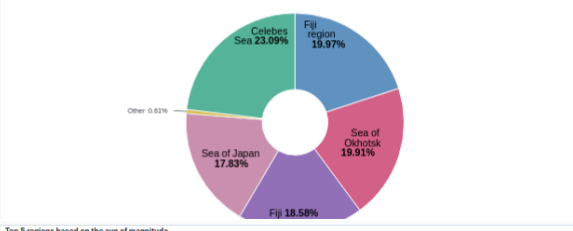
Top 5 regions based on avg significance



Pie of calamities based on avg significance



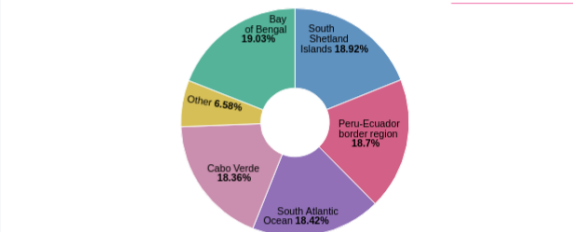
Top 5 regions based on avg of depth



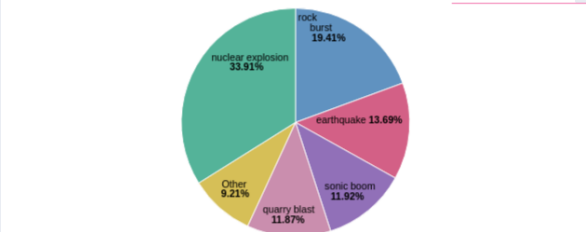
Calamities ranked on the basis of avg depth



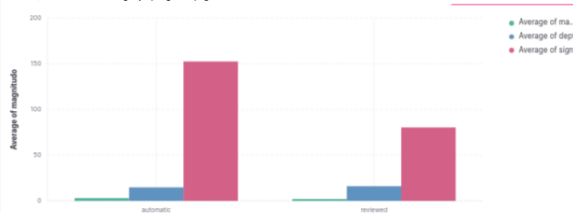
Top 5 regions based on the avg of magnitude



Calamities pie chart based on avg magnitude



reviewed/automatic based on avg depth, magnitude, significance



Calamities based on avg depth, significance, magnitude

