
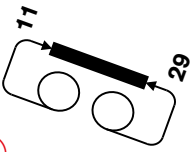

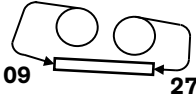

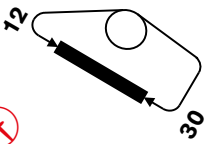

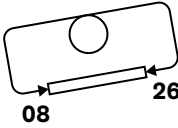




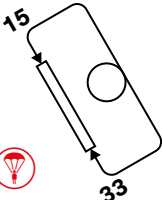


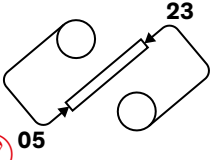



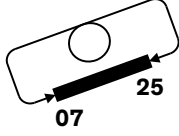


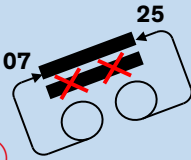




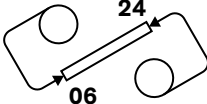



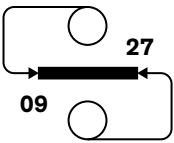


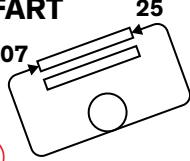

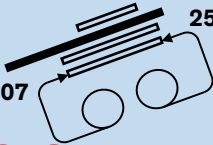

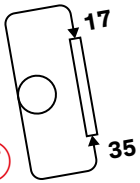

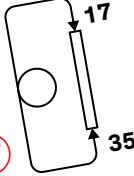

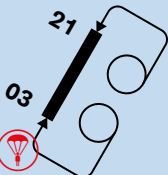


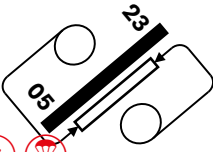


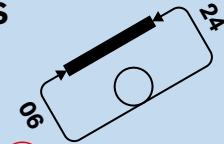
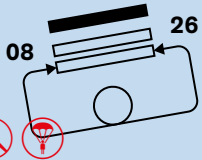
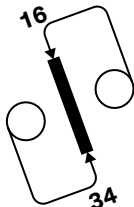
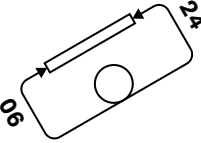
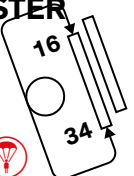
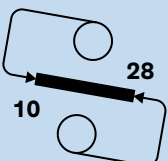
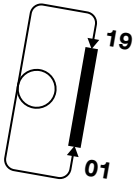
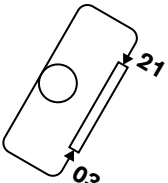
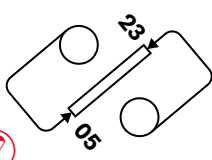

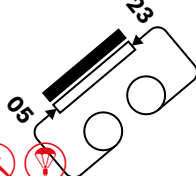
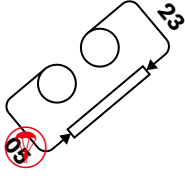
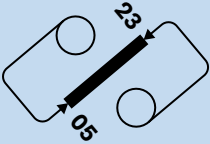
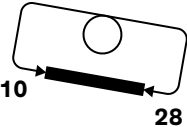
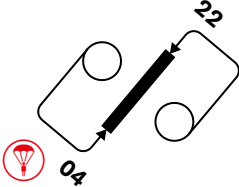
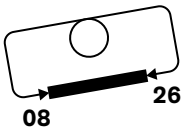
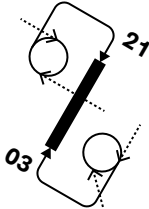
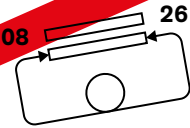
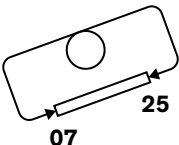

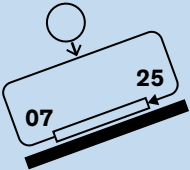
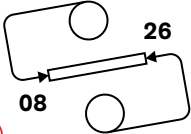
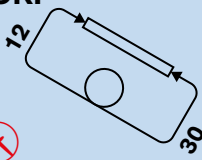
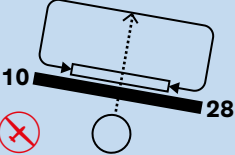


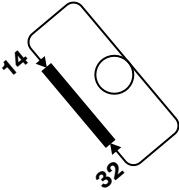
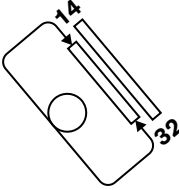



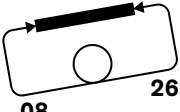

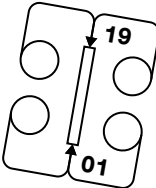

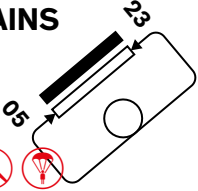


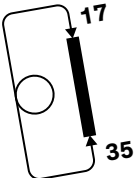



<p><b>ALPNACH</b> 440M MSL 046° 56.630N / 008° 17.050E</p> <p><b>134.130 INFO</b> <b>128.475 TWR</b></p> 	<p><b>AMBRI</b> 988 MSL 046° 30.783N / 008° 41.367E</p>  <p><b>118.530 AD</b> </p>
<p><b>AMLIKON</b> 417M MSL 047° 34.450N / 009° 02.850E</p>  <p><b>120.130 AD</b> </p>	<p><b>BAD RAGAZ</b> 493M MSL 047° 00.900N / 009° 28.917E</p>  <p><b>123.505 AD</b> </p>
<p><b>BELLECHASSE</b> 433M MSL 046° 58.767N / 007° 07.950E</p>  <p><b>122.380 AD</b> </p>	<p><b>BERN-BELP</b> 510M MSL 046° 54.733N / 007° 29.950E</p> <p><b>125.130 ATIS</b> <b>121.025 TWR</b> <b>123.405 GLD</b></p>  <p> </p>
<p><b>BEX</b> 400M MSL 046° 15.500N / 006° 59.183E</p>  <p><b>122.155 AD</b>  </p>	<p><b>BIEL-KAPPELEN</b> 438 MSL 047° 05.350N / 007° 17.400E</p>  <p><b>123.155 AD</b> </p>
<p><b>BIRRFELD</b> 396M MSL 047° 26.600N / 008° 14.033E</p>  <p><b>123.555 AD</b> <b>119.830 GLD</b></p> <p></p>	<p><b>BRESSAUCOURT</b> 568M MSL 047° 23.550N / 007° 01.733E</p>  <p><b>122.055 AD</b>  </p>
<p><b>BUOCHS</b> 450M MSL 046° 58.467N / 008° 23.817E</p>  <p><b>134.130 INFO</b> <b>119.625 TWR</b></p> <p></p>	<p><b>BUTTWIL</b> 723M MSL 047° 15.883N / 008° 18.150E</p>  <p><b>122.155 AD</b>  </p>

<p><b>COURTELARY</b> 685M MSL 047° 11.017N / 007° 05.450E</p>  <p><b>124.605 AD</b></p> 	<p><b>DITTINGEN</b> 536 MSL 047° 26.317N / 007° 29.483E</p>  <p><b>118.180 AD</b></p> 
<p><b>ECUVILLENS</b> 700M MSL 046° 45.300N / 007° 4.567E</p>  <p><b>120.630 AD</b></p> 	<p><b>EMMEN</b> 427M MSL 047° 05.530N / 005° 18.280E</p>  <p><b>134.130 INFO</b> <b>120.425 TWR</b></p>
<p><b>FRICKTAL-SCHUPFART</b> 545M MSL 047° 30.530N / 007° 57.000E</p>  <p><b>119.555 AD</b></p> 	<p><b>GRENCHEN</b> 430M MSL 047° 10.880N / 007° 24.980E</p>  <p><b>121.100 ATIS</b> <b>120.100 TWR</b> <b>127.575 GLD</b></p> 
<p><b>GRUYÈRES</b> 688M MSL 046° 35.650N / 007° 05.670E</p>  <p><b>124.680 AD</b></p> 	<p><b>HAUSEN A/A</b> 590 MSL 047° 14.320N / 008° 30.930E</p>  <p><b>130.755 AD</b></p> 
<p><b>KÄGISWIL</b> 465M MSL 046° 54.450N / 008° 15.200E</p>  <p><b>134.130 INFO</b> <b>128.475 TWR</b></p> 	<p><b>LA CÔTE</b> 412M MSL 046° 24.383N / 006° 15.483E</p>  <p><b>123.655 AD</b></p>
<p><b>LANGENTHAL</b> 480M MSL 047° 10.970N / 007° 44.480E</p>  <p><b>119.405 AD</b></p> 	<p><b>LAUSANNE-LA BLÉCHERETTE</b> 623M MSL 046° 32.720N / 006° 37.000E</p>  <p><b>118.830 INFO</b> <b>123.205 AD</b></p>

<p><b>LES EPLATURES</b> 1026M MSL 047° 05.050N / 006° 47.620E</p> <p><b>118.125 TWR</b></p> 	<p><b>LOCARNO</b> 198 MSL 046° 09.650N / 008° 52.720E</p> <p><b>133.455 ATIS</b> <b>134.825 TWR</b> <b>122.480 GLD</b></p> 
<p><b>LODRINO</b> 259M MSL 046° 17.420N / 008° 59.520E</p> <p><b>119.625 AD</b></p> 	<p><b>LOMMIS</b> 469M MSL 047° 31.470N / 009° 00.180E</p> <p><b>119.305 AD</b></p> 
<p><b>LUZERN-BEROMÜNSTER</b> 654M MSL 047° 11.400N / 008° 12.280E</p> <p><b>122.455 AD</b></p> 	<p><b>MEIRINGEN</b> 577M MSL 046° 44.530N / 008° 06.530E</p> <p><b>130.150 TWR</b></p> 
<p><b>MOLLIS</b> 447M MSL 047° 04.720N / 009° 03.900E</p> <p><b>134.830 AD</b></p> 	<p><b>MONTRICHER</b> 664 MSL 046° 35.420N / 006° 24.030E</p> <p><b>133.205 AD</b></p> 
<p><b>MÔTIERS</b> 732M MSL 046° 55.000N / 006° 36.900E</p> <p><b>126.655 AD</b></p> 	<p><b>MÜNSTER</b> 1328M MSL 046° 28.820N / 008° 15.800E</p> <p><b>122.080 AD</b></p> 
<p><b>NEUCHÂTEL</b> 435M MSL 046° 57.450N / 006° 51.880E</p> <p><b>123.605 AD</b></p> 	<p><b>OLTEN</b> 416M MSL 047° 20.670N / 007° 53.370E</p> <p><b>118.780 AD</b></p> 

<p><b>PAYERNE</b> 445M MSL 046° 50.600N / 006° 54.900E</p>  <p><b>128.675 TWR</b></p>	<p><b>RARON</b> 636 MSL 046° 18.270N / 007° 49.300E</p>  <p><b>129.880 AD</b></p>
<p><b>REICHENBACH</b> 723M MSL 046° 36.820N / 007° 40.670E</p>  <p><b>127.705 AD</b></p>	<p><b>SAANEN</b> 1008M MSL 046° 29.180N / 007° 14.920E</p>  <p><b>119.430 AD</b></p>
<p><b>SAMEDAN</b> 1707M MSL 046° 32.067N / 009° 53.033E</p>  <p><b>136.600 ATIS</b> <b>135.325 AFIS</b></p>	<p><b>SAN VITTORE</b> 265M MSL 046° 14.028N / 009° 05.655E</p>  <p><b>122.075 ATIS</b></p>
<p><b>SCHAFFHAUSEN</b> 463M MSL 047° 41.430N / 008° 31.620E</p>  <p><b>121.055 AD</b></p>	<p><b>SCHÄNIS</b> 416 MSL 045° 55.850N / 006° 06.383E</p>  <p><b>120.605 AD</b></p>
<p><b>SION</b> 482M MSL 047° 10.300N / 009° 02.370E</p>  <p><b>130.630 ATIS</b> <b>118.275 TWR</b> <b>123.680 GLD</b></p>	<p><b>SITTERDORF</b> 506M MSL 047° 30.530N / 009° 15.770E</p>  <p><b>118.355 AD</b></p>
<p><b>SPECK-FEHRALTORF</b> 536M MSL 047° 22.580N / 008° 45.450E</p>  <p><b>120.355 AD</b></p>	<p><b>ST. GALLEN-ALTENRHEIN</b> 398M MSL 047° 29.100N / 009° 33.720E</p>  <p><b>123.780 ATIS</b> <b>135.430 TWR</b> <b>120.180 GLD</b></p>

<p><b>ST. STEPHAN</b> 1007M MSL 046° 29.920N / 007° 24.780E</p> <p><b>120.055 AD</b></p> 	<p><b>THUN</b> 560M MSL 046° 45.380N / 007° 36.030E</p> <p><b>123.255 GLD</b></p>  
<p><b>TRIENGEN</b> 486M MSL 047° 13.600N / 008° 04.680E</p> <p><b>124.530 AD</b></p>  	<p><b>WANGEN-LACHEN</b> 407M MSL 047° 12.280N / 008° 52.050E</p> <p><b>123.205 AD</b></p>  
<p><b>WINTERTHUR</b> 457M MSL 047° 30.900N / 008° 46.320E</p> <p><b>134.980 AD</b></p>  	<p><b>YVERDON-LES-BAINS</b> 433M MSL 046° 45.720N / 006° 36.800E</p> <p><b>131.130 AD</b></p>   
<p><b>ZWEISIMMEN</b> 933M MSL 046° 33.180N / 007° 22.370E</p> <p><b>121.230 AD</b></p>  	

AD	Aerodrome
GLD	Glider Activity
MIL	Military Aerodrome
CIV	Civile Aerodrome
PPR	Prior Permission Required
R	Restricted (CLSD to visiting ACFT)
ATIS	Automatic Terminal Information Service
AFIS	Aerodrome Flight Information Service
TWR	Tower (Aerodrome Control)
INFO	Information
MSL	Mean Sea Level

Nicht aufgeführte Flugplätze:  
 Bâle-Mulhouse, Dübendorf (MIL), Genève, Lugano, Zürich

Quellen:  
 eVFRM Switzerland 2021-08-12, AD INFO  
 RADIO FACILITY INDEX, COM 2-APP 1, 04/21 APR 22  
 ABBREVIATIONS, VFR GEN 2-1

Flugplatzdaten Segelflug CH  
 Release: 1.06  
 2021-08-15

