

**Official Returns**

**Of the**

**State General Election**

**held in**

**Whitman**

**County**


***November 2, 2004***

**State of Washington**

**OATH OF COUNTY AUDITOR**

STATE OF WASHINGTON )  
: SS  
COUNTY OF WHITMAN )

I solemnly swear that the returns of the General Election held on November 2, 2004, in Whitman County, State of Washington, have been in no wise altered by additions or erasures and that they are the same as when they were deposited in my office.

  
Eunice L. Coker, Whitman County Auditor

Subscribed and sworn to me this 17<sup>th</sup> day of November, 2004.

  
Chair, Whitman County Legislative Authority

---

**CERTIFICATE OF THE CANVASSING BOARD**

STATE OF WASHINGTON )  
: SS  
COUNTY OF WHITMAN )

The undersigned officers designated by law as constituting the Canvassing Board for the County of Whitman, State of Washington, hereby certify that this is a full, true and correct copy of the Abstract of Votes cast at the General Election, held on the 2<sup>nd</sup> day of November, 2004, in Whitman County, State of Washington, that the total number of registered voters in all precincts was 27,310; and that the total number of votes cast in such precincts was 18,068.

WITNESS our hands and official seal this 17<sup>th</sup> day of November, 2004.

  
Eunice L. Coker, Whitman County Auditor

  
Chair, Whitman County Legislative Authority

  
Whitman County Prosecuting Attorney

**Official Returns**  
**Of the**  
**State General Election**  
**held in**  
**Whitman**  
**County**


***November 2, 2004***

**State of Washington**

## OATH OF COUNTY AUDITOR

STATE OF WASHINGTON )  
: SS  
COUNTY OF WHITMAN )

I solemnly swear that the returns of the General Election held on November 2, 2004, in Whitman County, State of Washington, have been in no wise altered by additions or erasures and that they are the same as when they were deposited in my office.

  
Eunice L. Coker, Whitman County Auditor

Subscribed and sworn to me this 17<sup>th</sup> day of November, 2004.

  
Chair, Whitman County Legislative Authority

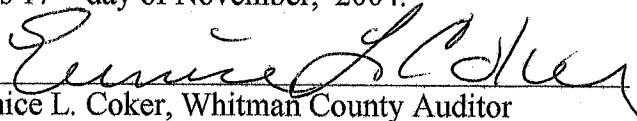
---

## CERTIFICATE OF THE CANVASSING BOARD


STATE OF WASHINGTON )  
: SS  
COUNTY OF WHITMAN )

The undersigned officers designated by law as constituting the Canvassing Board for the County of Whitman, State of Washington, hereby certify that this is a full, true and correct copy of the Abstract of Votes cast at the General Election, held on the 2<sup>nd</sup> day of November, 2004, in Whitman County, State of Washington, that the total number of registered voters in all precincts was 27,310; and that the total number of votes cast in such precincts was 18,068.

WITNESS our hands and official seal this 17<sup>th</sup> day of November, 2004.

  
Eunice L. Coker, Whitman County Auditor

  
Chair, Whitman County Legislative Authority

  
Whitman County Prosecuting Attorney

## MEETING OF THE WHITMAN COUNTY CANVASSING BOARD

**DATE:** November 16, 2004

**ELECTION:** General Election  
November 2, 2004

**START TIME:** 9:00 a.m.

**CALL TO ORDER:** Pursuant to RCW 29A.60.160

### DECLARATION OF OPEN PUBLIC MEETING

Pursuant to RCW 42.30.030 Open Public Meetings Act (attached and made a part of this canvassing report) Notice of the Open Public Meeting was published in the Whitman County Gazette, November 11, 2004.

**ATTENDANCE:**

<sup>10-16-04</sup> Guy Nelson	<sup>11-12-04</sup> Eunice Coker
Ses Wigen	Ses Wigen
Eunice Coker	Dein Franz
Dein Franz	Jebbie Hooper
Jebbie Hooper	Jane Lunds
Carolyn Cress	

## **OATH OF COUNTY AUDITOR:**

Oath of the County Auditor attesting to the authenticity of the presented to the Canvassing Board (as required by RCW 29A.60.200) administered by the Chairman of the County Legislative Authority. Other documents will be completed after final counting of ballots remaining on Wednesday, November 17, 2004.

## **DELEGATION OF AUTHORITY by COUNTY PROSECUTING ATTORNEY, CHAIRMAN of COUNTY LEGISLATIVE AUTHORITY and COUNTY AUDITOR:**

Pursuant to RCW 29A.60.160,

## **SPECIAL CANVASS for CANVASSING BOARD MEMBERS WHO ARE ON THE BALLOT:**

If any member of the Canvassing Board is to be elected at this election, canvass of the returns for that office will be made by the other two members of the Canvassing Board.

### **BALLOTS REJECTED**

<b>Ballots Returned Undeliverable by the Post Office</b>	<u>519</u>
--	------------

RCW 29A.08.605

<b>Voted Absentee Ballots Returned Without Voter's Signature</b>	<u>21</u>
--	-----------

RCW 29A.40.090

<b>Voted Absentee Ballots Returned Postmarked too Late</b>	<u>29</u>
--	-----------

RCW 29A.48.050, RCW 29A.40.110

**Absentee Ballots with Signatures that are Questionable**

RCW 29A.40.110

<b>Accepted</b>	<u>85</u>
-----------------	-----------

<b>Rejected</b>	<u>47</u>
-----------------	-----------

**Questionable ballots from the precincts**

**Accepted**

**Rejected**

**Other**

**Accepted**

**Rejected**

5

29

**Not Registered**

222

Provisional Received

1522

Provisional Accepted

783

Sent to other counties and states

520

Not Registered

219

**CERTIFICATES of the CANVASSING BOARD and TRANSMITTAL of the OFFICIAL CANVASS INCLUDING WRITE-INS to the SECRETARY OF STATE will be done after final counting of BALLOTS on Wednesday, November 17, 2004.**

RCW 29A.60.230

These minutes shall be open to public inspection. RCW 42.32.030

**DATED at Colfax, Washington this 17<sup>th</sup> day of November, 2004.**

  
WHITMAN COUNTY AUDITOR

  
BOARD OF COUNTY COMMISSIONERS

  
WHITMAN COUNTY PROSECUTING ATTORNEY

Final Count  
11-19-04

# WHITMAN COUNTY, WASHINGTON GENERAL ELECTION NOVEMBER 2, 2004

Total Number Voting 18068  
Precincts Reporting 56 of 56 100.00%

## INITIATIVE TO THE PEOPLE 872

YES	9849 = 33+9816	57.87%	57.88
NO	7168 = 24+7144	42.12%	42.12

## INITIATIVE TO THE PEOPLE 884

YES	8156 = 26+8130	47.04%	47.03
NO	9183 = 32+9151	52.95%	52.96

## INITIATIVE TO THE PEOPLE 892

YES	5689 = 21+5668	32.70%	32.72
NO	11,700 = 37+11663	67.29%	67.28

## REFERENDUM MEASURE 55

APPROVED	6270 = 26+6244	37.18%	37.22
REJECTED	10577 = 28+10549	62.81%	62.78

## INITIATIVE TO THE LEGISLATURE 297

YES	10,187	33 = 10154	64.14%	64.16
NO	5,690	14 = 5676	35.85%	35.84

## U.S. PRESIDENT AND VICE PRESIDENT

KERRY/EDWARDS -D	8287	27 = 8260	45.96%	46.00
BUSH/CHENEY -R	9397	32 = 9365	52.11%	52.17
BADNARIK/CAMPAGNA -L		100	.55%	.56
PARKER/GUTIERREZ -WW		4	.2%	.02
COBB/LaMARCHE -G		24	.13%	.13
HARRIS/TROWE -SW		4	.2%	.02
PEROUTKA/BALDWIN -C		31	.17%	.17
VAN AUKEN/LAWRENCE -SE		0	.0%	.0
NADER/CAMEJO -I		165 = 1 = 164	.91%	.92

## U.S. SENATOR

PATTY MURRAY -D	8152	31 = 8121	45.94%	46.0
GEORGE R. NETHERCUTT, JR.	9073	26 = 9047	51.18%	51.20
J. MILLS -L		257	1.45%	
MARK B. WILSON -G		239	1.35%	

## REPRESENTATIVE IN CONGRESS DIST 5

DON BARBIERI -D	7749	26 = 7723	44.62%	44.69
CATHY McMORRIS -R	9592	30 = 9562	55.25%	55.31

## GOVERNOR



CHRISTINE GREGOIRE -D  
DINO ROSSI -R  
RUTH BENNETT -L

7724 287696  
9267 289339  
458 2 456

43.97% 44.01  
53.36% 53.38  
2.60% 2.60

LIEUTENANT GOVERNOR

BRAD OWEN -D  
JIM WIEST -R  
JOCELYN A. LANGLAIS -L  
BERN HAGGERTY -G

7617 257592  
7800 247776  
735 3 732  
408 3 405

45.95% 45.99  
47.07% 47.10  
4.43% 4.42  
2.45% 2.46

SECRETARY OF STATE

LAURA RUDERMAN -D  
SAM REED -R  
JACQUELINE PASSEY -L

7095 = 28 7067  
8857 = 24 8833  
567 = 5 562

42.87% 42.95  
53.58% 53.61  
3.40% 3.42

STATE TREASURER

MIKE MURPHY -D  
OSCAR S. LEWIS -R  
JOHN SAMPLE -L

8874 = 34 8840  
6822 = 18 6804  
635 = 2 633

54.23% 54.32  
41.74% 41.77  
3.88% 3.88

STATE AUDITOR

BRIAN SONNTAG -D  
WILL BAKER -R  
JASON G. BUSH -L

9129 = 34 + 9095  
6355 = 16 + 6339  
713 = 5 + 708

56.27% 56.36  
39.21% 39.23  
4.38% 4.40

STATE ATTORNEY GENERAL

DEBORAH SENN -D  
ROB McKENNA -R  
J. BRADLEY GIBSON -L  
PAUL RICHMOND -G

6612 = 22 + 6590  
9284 = 30 + 9281  
+ 384  
320 = 2 + 318

39.72% 39.82  
55.94% 55.92  
2.31% 2.31  
1.91% 1.92

COMMISSIONER OF PUBLIC LANDS

MIKE COOPER -D  
DOUG SUTHERLAND -R  
STEVE LAYMAN -L

6634 = 28 + 6606  
9042 = 24 + 9019  
609 = 3 + 606

40.65% 40.72  
55.50% 55.52  
3.72% 3.73

SUPERINTENDENT OF PUBLIC INSTRUCTION

TERESA (TERRY) BERGESON  
JUDITH BILLINGS

7857 = 36 + 7821  
6282 = 16 + 6267

55.21% 55.77  
44.24% 44.59

INSURANCE COMMISSIONER

MIKE KREIDLER -D  
JOHN ADAMS -R  
STEPHEN D. STEELE -L

7234 = 31 + 7203  
7124 = 21 + 7103  
738 = 4 + 734

45.98% 46.08  
49.17% 49.20  
4.68% 4.70

STATE SENATOR DIST 9

GAIL ROWLAND -D  
MARK G. SCHOESLER -R

6620 = 21 + 6599  
10,014 = 33 + 9981

39.76% 39.79  
60.14% 60.20

STATE REPRESENTATIVE DIST 9 POS 1

SEAN GALLEGOS -D  
DON COX -R

6266 = 21 + 6245  
10,397 = 34 + 10363

37.57% 37.60  
62.34% 62.39

STATE REPRESENTATIVE DIST 9 POS 2  
EILEEN (MAC) MACOLL -D  
DAVID BURI -R

7082 = 28 + 7054  
9144 = 26 + 9118

43.50% 43.64  
56.23% 56.35

COUNTY COMMISSIONER DIST 1  
GREG PARTCH -R

12,283 = 37 + 12246

97.43% 97.43

COUNTY COMMISSIONER DIST 2  
GERALD R. "JERRY" FINCH -R

12,285 = 36 + 12249

97.77% 97.77

STATE SUPREME COURT JUSTICE POS 1  
JIM JOHNSON  
MARY KAY BECKER

7776 = 20 + 7756  
6178 = 31 + 6147

55.61% 55.72  
44.07% 44.27

STATE SUPREME COURT JUSTICE POS 5  
BARBARA MADSEN

12,214 = 39 + 12175

99.05% 99.05

STATE SUPREME COURT JUSTICE POS 6  
RICHARD B. SANDERS  
TERRY SEARING

8450 = 31 + 8419  
4674 = 18 + 4658

64.09% 64.37  
35.46% 35.62

APPEALS COURT JUDGE DIV 3 DIST 2 POS 1  
DENNIS J. SWEENEY

12,071 = 40 + 12031

99.24% 99.24

SUPERIOR COURT JUDGE POS 1  
DAVID FRAZIER

13,029 = 42 + 12987

98.74% 98.74

ALBION TOWN PROP 1  
YES, LEVY  
NO, LEVY

170 = 1 + 169  
— 134

55.77% 55.92  
44.22% 44.07

COLFAX CITY PROP 1  
YES, LEVY  
NO, LEVY

580 42.02%  
800 57.97%

COLTON TOWN PROP 1  
YES, LEVY  
NO, LEVY

159 = 20 + 139  
73 = 13 + 60

69.84% 68.53  
30.15% 31.46

ENDICOTT TOWN PROP 1  
YES, LEVY  
NO, LEVY

146 76.43%  
45 23.56%

ENDICOTT TOWN PROP 2

YES, LEVY	170	68.27%
NO, LEVY	79	31.72%

PALOUSE CITY PROP 1

YES	418 = 2 + 416	80.62%	80.69
NO	100	19.37%	19.30

PALOUSE CITY PROP 2

YES, LEVY	248 = 1 + 347	66.22%	66.28
NO, LEVY	177	33.77%	33.71

PALOUSE CITY PROP 3

YES, LEVY	263 = 2 + 361	68.11%	68.23
NO, LEVY	169	31.88%	31.76

ST. JOHN TOWN PROP 1

YES, LEVY	259	76.62%
NO, LEVY	79	23.37%

ST. JOHN TOWN PROP 2

YES, LEVY	268	79.28%
NO, LEVY	70	20.71%

ST. JOHN PARK & RECREATION DIST 3 PROP 1

YES, LEVY	501	78.77%
NO, LEVY	135	21.22%

TEKOA CITY PROP 1

YES, LEVY	212	61.98%
NO, LEVY	130	38.01%

TEKOA CITY PROP 2

YES	279	82.78%
NO	58	17.21%

TEKOA PARK & RECREATION DIST 6 PROP 1

YES, LEVY	282	63.22%
NO, LEVY	164	36.77%

YES, LEVY	144	75.00%
NO, LEVY	48	25.00%

# ENDICOTT PARK & RECREATION DIST 7 PROP 1

YES, LEVY	233	66.76%
NO, LEVY	116	33.23%

# ENDICOTT CEMETERY DIST 4 PROP 1

YES, LEVY	221	77.54%
NO, LEVY	64	22.45%

# FARMINGTON TOWN PROP 1

YES, LEVY	44	63.76%
NO, LEVY	25	36.23%

# FARMINGTON TOWN PROP 2

YES, LEVY	49	70.00%
NO, LEVY	21	30.00%

# FARMINGTON TOWN PROP 3

YES, LEVY	42	60.86%
NO, LEVY	27	39.13%

# GARFIELD TOWN PROP 1

YES, LEVY	200 = 4 + 196	62.82%	62.89
NO, LEVY	118 = 2 + 116	37.17%	37.10

# GARFIELD TOWN PROP 2

YES, LEVY	211 = 5 + 206	66.23%	66.56
NO, LEVY	106 = 1 + 105	33.76%	33.43

# GARFIELD PARK & RECREATION DIST 2 PROP 1

YES, LEVY	294 = 5 + 289	68.00%	68.21
NO, LEVY	137 = 1 + 136	32.00%	31.78

# LACROSSE PARK & RECREATION DIST 1 PROP 1

YES, LEVY	324	76.59%
NO, LEVY	99	23.40%

# DAKESDALE TOWN PROP 1

YES, LEVY	179	71.31%
NO, LEVY	72	28.68%

# DAKESDALE TOWN PROP 2

YES, LEVY	182	73.09%
NO, LEVY	67	26.90%

# DAKESDALE TOWN PROP 3