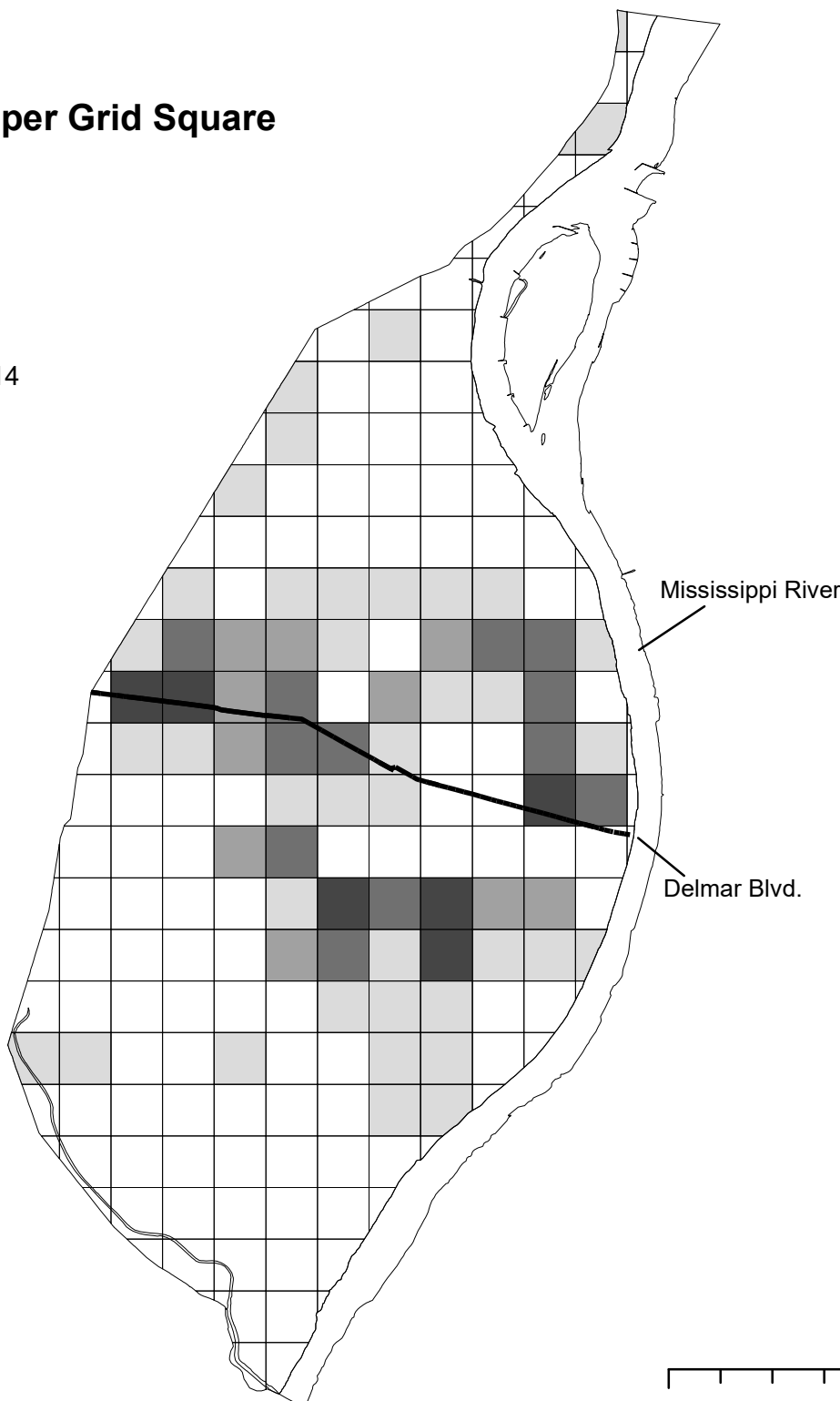
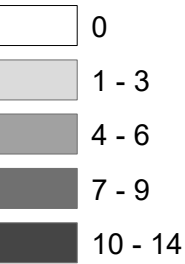
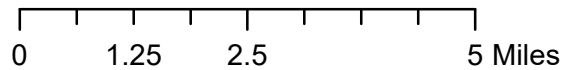
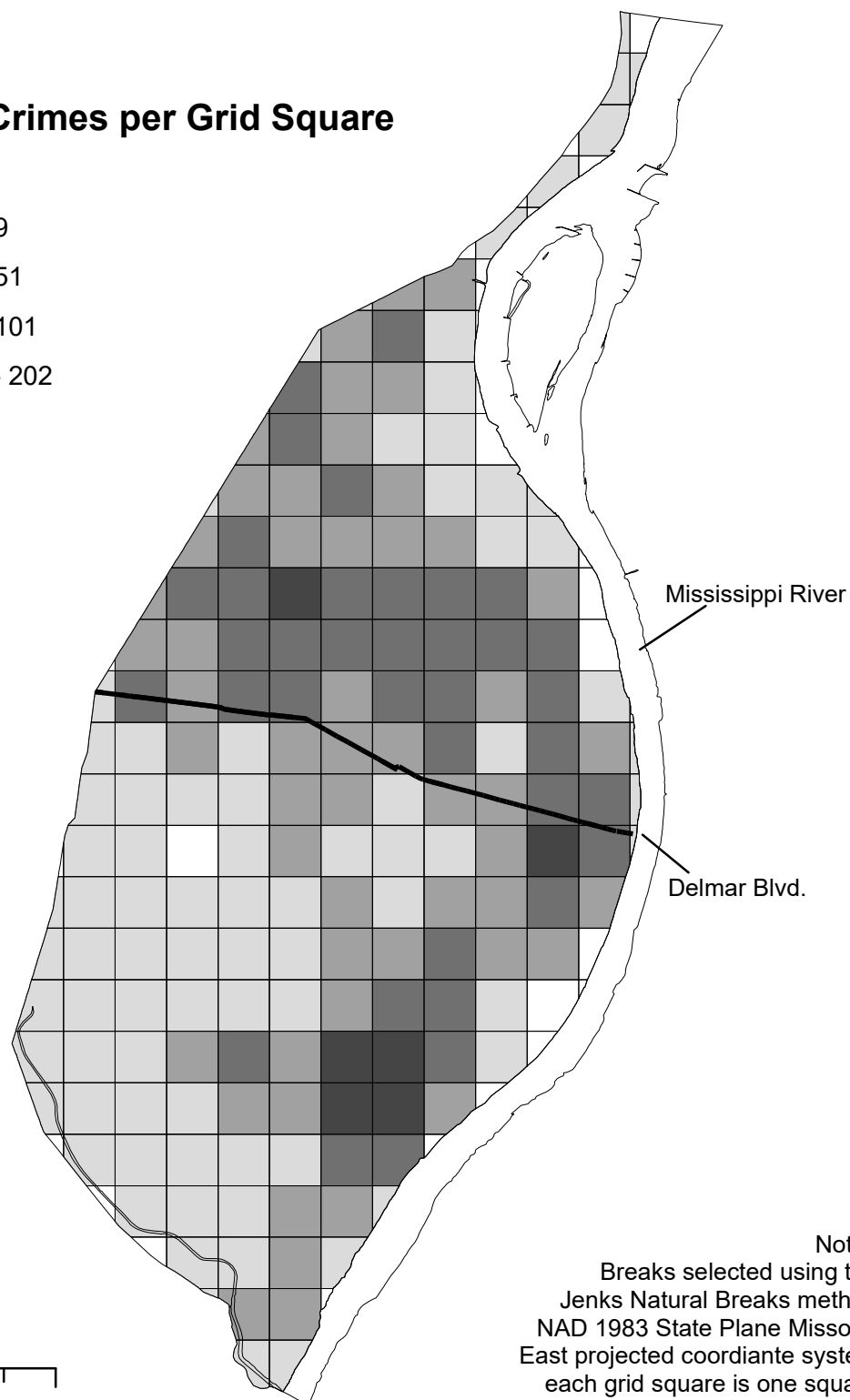
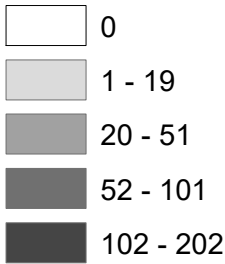


**Barriers per Grid Square**



**Violent Crimes per Grid Square**



Notes:  
Breaks selected using the  
Jenks Natural Breaks method;  
NAD 1983 State Plane Missouri  
East projected coordiante system;  
each grid square is one square  
kilometer