

Flood Monitoring System

Objectives:-

1. **Early Warning**: Provide early warnings about potential flooding to protect lives and property.
2. **Data Collection**: Gather real-time data from IoT sensors to monitor water levels, weather conditions, and more.
3. **Data Analysis**: Process and analyze collected data to predict flood risks and assess their severity.
4. **Alerts and Notifications**: Send alerts to authorities and residents when flood risks are detected.
5. **Community Engagement**: Involve the community in flood monitoring and response.

IoT Sensor Deployment:-

1. **Water Level Sensors**: Deploy sensors in water bodies to measure water levels.
2. **Weather Sensors**: Install weather sensors to monitor rainfall, temperature, and humidity.
3. **Communication Device**: Use IoT devices like cellular modems to transmit data to a central server.
4. **GPS Modules**: Add GPS modules for location tracking of sensors.
5. **Power Supply**: Ensure a reliable power source, such as solar panels or batteries.

Platform Development:-

1. **Data Acquisition**: Set up a central server to receive and store data from sensors.
2. **Data Processing**: Develop algorithms to process and analyze incoming data.
3. **Risk Assessment**: Use machine learning models to predict flood risks based on sensor data.
4. **User Interface**: Create a user-friendly interface for end-users to access information and receive alerts.
5. **Alert System**: Implement a notification system to alert relevant authorities and residents.

6. **Community Engagement:** Encourage public participation through reporting features and information sharing.

Code Implementation:-

```
# Import necessary libraries
import time
import random

# Simulate data from IoT sensors
def simulate_sensor_data():
    water_level = random.uniform(0, 10) # Simulate water level (0 to 10 meters)
    rainfall = random.uniform(0, 20) # Simulate rainfall (0 to 20 mm)
    temperature = random.uniform(0, 40) # Simulate temperature (0 to 40°C)
    humidity = random.uniform(0, 100) # Simulate humidity (0 to 100%)

    return water_level, rainfall, temperature, humidity

# Main loop for data acquisition
while True:
    water_level, rainfall, temperature, humidity = simulate_sensor_data()

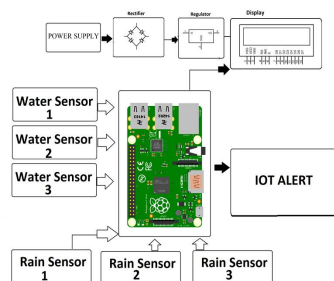
    # Process and analyze data here (e.g., flood risk assessment)

    # Send alerts and notifications if flood risk detected

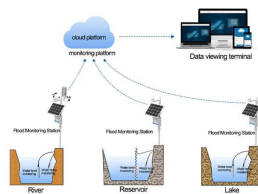
    # Store data in a database for historical analysis

    # Sleep for a specific time interval (e.g., 5 minutes)
    time.sleep(300)
```

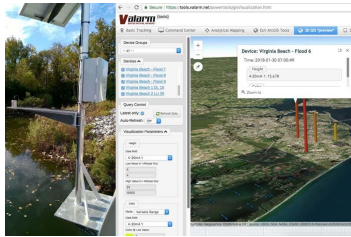
Flood Monitoring System IoT Diagram:-



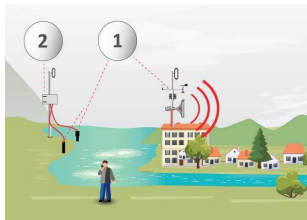
Flood Monitoring System IoT Semantics:-



Flood Monitoring System Screenshot of IoT Sensors:-



Flood Monitoring System Warning Platforms:-



Flood Monitoring System Real Time Benefits:-

1. **Early Warning**: These systems use various sensors and data sources to detect rising water levels, heavy rainfall, and other flood-related parameters in real-time. This early warning enables authorities to alert the public and emergency responders, giving them more time to prepare and evacuate if necessary.
2. **Rapid Response**: With real-time data, emergency responders can react swiftly to changing flood conditions. They can deploy resources to affected areas, such as rescue teams, boats, and equipment, ensuring a more effective response.
3. **Evacuation Planning**: Flood monitoring systems provide valuable information to develop evacuation plans, helping identify high-risk areas and routes for safe evacuation. This ensures that people can leave hazardous zones before the floodwaters become life-threatening.
4. **Resource Allocation**: Authorities can allocate resources strategically based on real-time information, optimizing the use of manpower, equipment, and supplies to assist affected communities.

5. **Public Awareness**: These systems also disseminate information to the public through various channels, including alerts, social media, and mobile apps. Public awareness is crucial in ensuring that individuals take necessary precautions and follow emergency guidelines.

6. **Data Sharing and Coordination**: Real-time flood data can be shared among multiple agencies and organizations involved in emergency response. This improves coordination and communication among different stakeholders, including local governments, first responders, and relief organizations.

7. **Damage Assessment**: After the flood event, the data collected by these systems aids in assessing the extent of damage, which is essential for prioritizing recovery efforts and distributing aid to affected individuals and communities.

8. **Continuous Monitoring**: Flood monitoring systems operate around the clock, providing continuous updates on flood conditions. This ongoing monitoring ensures that authorities are aware of changing circumstances and can adapt their response accordingly.

9. **Predictive Analytics**: Advanced systems may incorporate predictive analytics to forecast future flood events, allowing for proactive measures and resource allocation in anticipation of potential disaster.