



AIA 1600 Å

Helioprojective Latitude (Solar-Y) [arcsec]


a. 2014-10-20



b. 2014-10-22



c. Rotated map a. to time of b.



-1000''

-500''

0''

500''

1000''

Helioprojective Longitude (Solar-X) [arcsec]