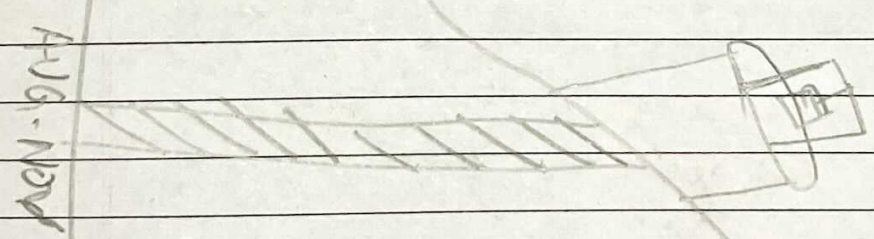
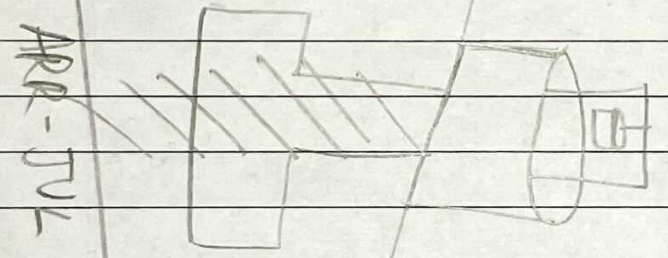
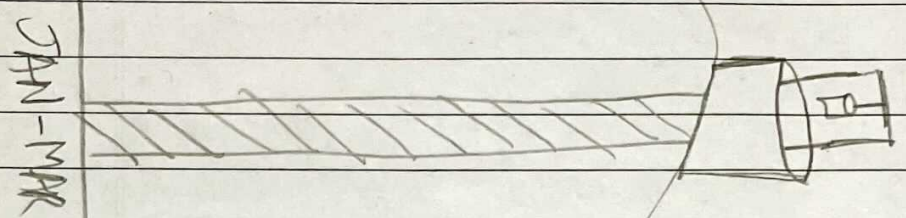


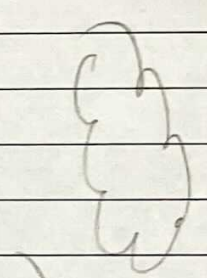



0 5 10 15 20 25 30 WATER LEVEL → LITRES in R.W.H

# DATA VISUALIZATION - RAIN WATER HARVESTING



MONTHS →

X