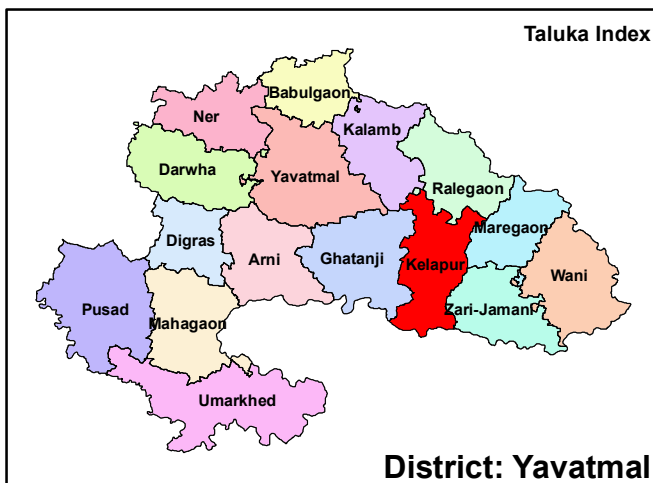
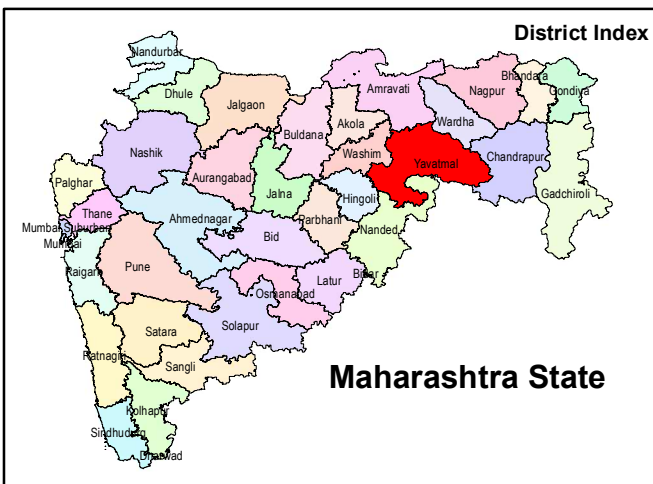


Village Map
Taluka: Kelapur
District: Yavatmal

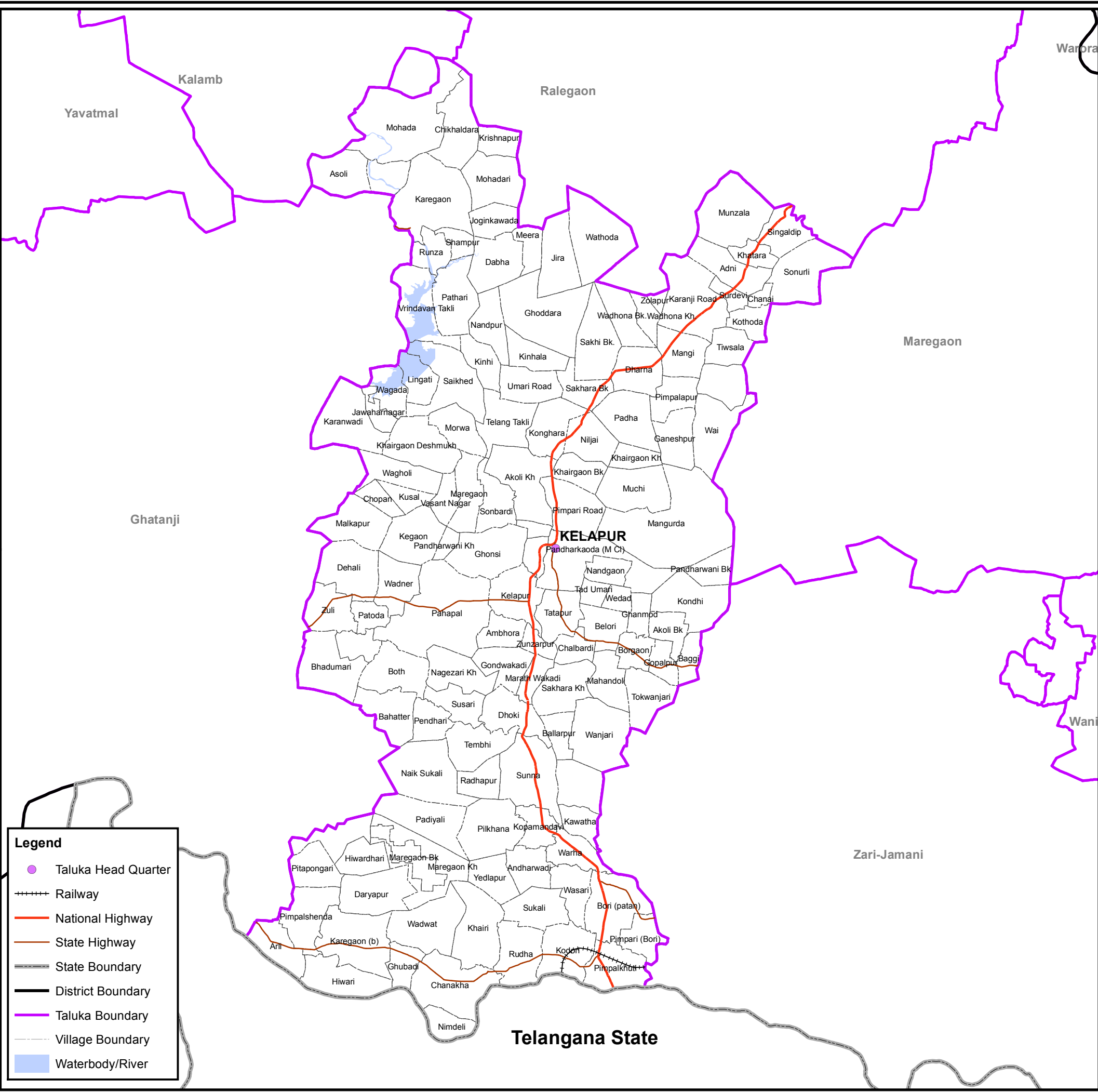


Location Index



Data Source: Village maps from Land Record Department, GoM.
Waterbody/River from Satellite Imagery.

Generated By:
Maharashtra Remote Sensing Applications Centre
Autonomous Body of Planning Department,
Government of Maharashtra, VNIT Campus,
South Ambazari Road, Nagpur 440 010



Legend

- Taluka Head Quarter
- Railway
- National Highway
- State Highway
- State Boundary
- District Boundary
- Taluka Boundary
- Village Boundary
- Waterbody/River