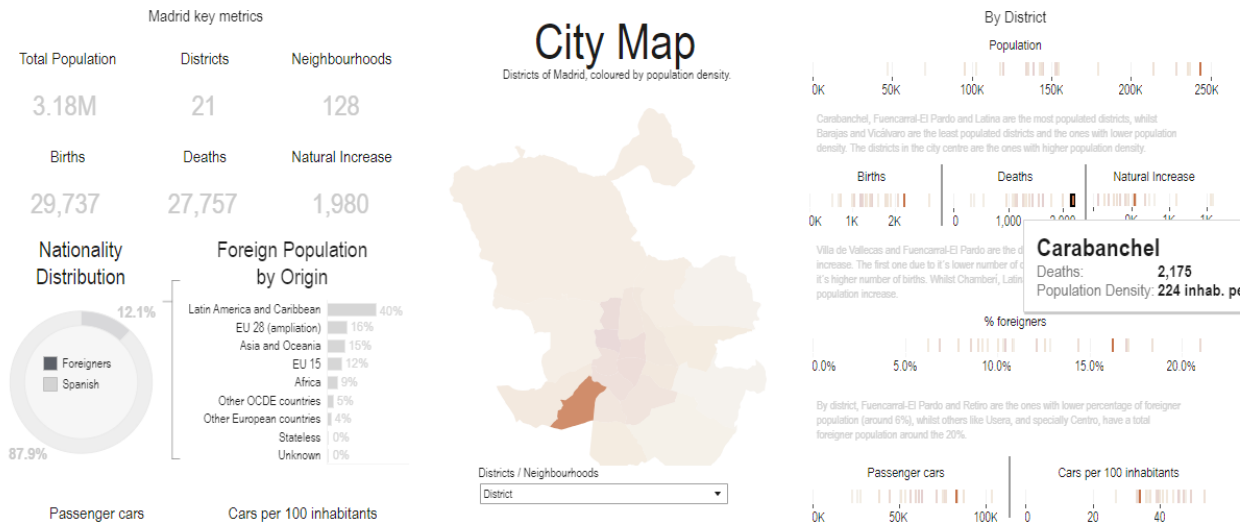


## Madrid in Detail

### Insight #1:

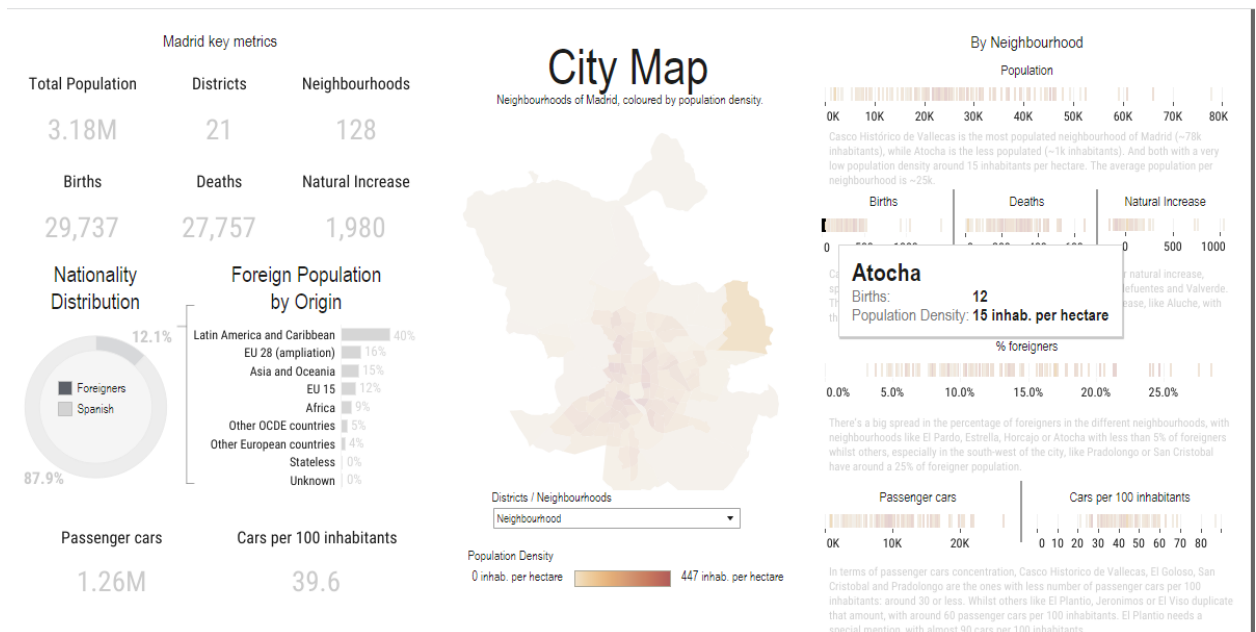
Out of the 21 districts in Madrid, which district has the most deaths?



From the Madrid in Detail dashboard, navigate to the City Map dropdown selection to filter Madrid by District which generates the graph to the right. From the “Deaths” panel the district with the highest deaths was revealed to be “Carabanchel” at 2,175 deaths.

### Insight #2:


What neighborhood in Madrid has the least amount of births?



Utilizing the same dashboard, navigate to the City Map dropdown selection to filter Madrid by Neighborhood. By selecting from the “Births” panel the neighborhood with the least number of births has been revealed to be “Atoche” standing at 12 births.

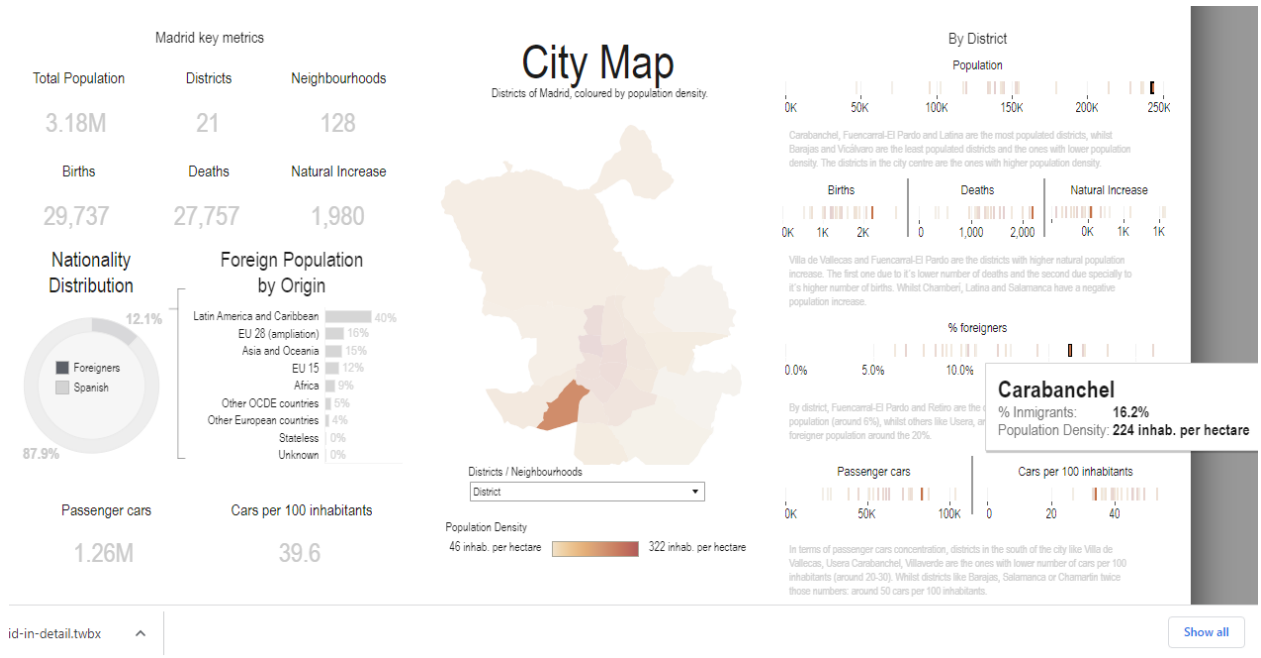
Insight #3:

What percent of the most populated District are made up of foreigners?



By selecting “District” from the City map dropdown, I am now able to choose the highest populated district from the “Population” panel located in the “District” graph. Which shows that the most populated district in Madrid is “Carabanchel”

with a population of 243,315.



Navigating to the “% foreigners” panel of the “District” graph reveals that the percentage of the population in “Carabanchel” is made up of 16.2% foreigners.