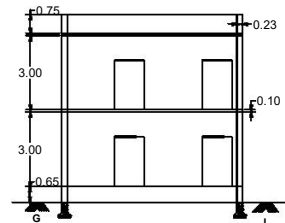
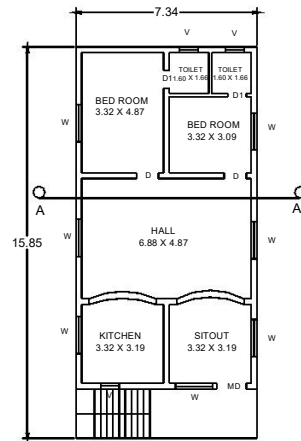


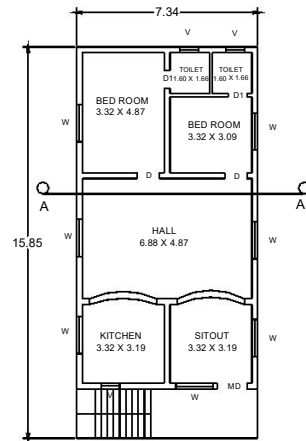
ELEVATION



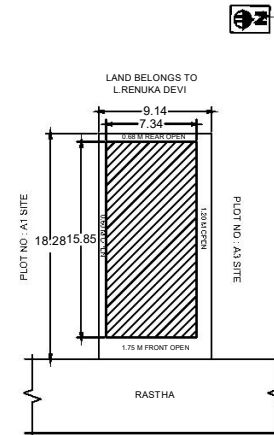
SECTION A-A'



GROUND FLOOR



FIRST FLOOR



**SITE PLAN
SCALE (1:200)**

PLAN SHOWING "THE PROPOSED RESIDENTIAL BUILDING GROUND FLOOR & FIRST FLOOR" IN SITE SURVEY NO: 787-1N3.WARD NO : 13 , PLOT NO : A2. NORTEHRN SIDE OF RAYACHOTY-PULIVENDULA BYPASS, NEAR BHARATH PETROL BUNK , IN SRI VENKATESWARA TOWNSHIP, VEMPALLI VILLAGE FIELD,AT VEMPALLI GRAMA PANCHAYAT AND VEMPALLI MANDAL OF Y.S.R (Dt).

BELONGING TO:

**Sri N . SATHEESH KUMAR REDDY .
S/o Sri N . NAGI REDDY.**

NOTE :- DEED NO: 1532/2021. Dt: 23-04-2021.

INDEX	SQMTS	SQFTS
□ SITE AREA :	167.08	1798
□ EFFECTED ROAD :	00.00	000
□ NET SITE AREA :	167.08	1798
□ PLINTH AREA (GF) :	116.34	1252
□ PLINTH AREA (FF) :	116.34	1252
□ CARPET AREA (GF) :	98.88	1064
□ CARPET AREA (FF) :	98.88	1064

SPECIFICATIONS

(1) FILLING WITH SAND = 0.65	D DOOR : 1.20 x 2.00
(2) FLOORINGS WITH R.MARBLE =	D1 DOOR : 0.90 x 2.00
(3) R.C. COLUMN WITH (1:1.5:3) = 0.23 x 0.23	D2 DOOR : 0.75 x 2.00
(4) R.C. LINTIL WITH (1:2:4) = 0.23 x 0.10	W WINDOW : 1.20 x 1.50
(5) R.C. ROOF WITH (1:2:4) = 0.10	V VENTILATOR : 0.60 x 0.45

SCALE : PLAN =1:100 ALL DIMENSION ARE IN METERS
: SITE =1:200

OFFICE USE :

PLAN PREPARED BY

SIGNATURE OF THE APPLICANT