

```

In [17]: # importing modules
import json
import requests
import pandas as pd
import matplotlib.pyplot as plt

# storing the url in the form of string
url = "https://api.covid19india.org/state_district_wise.json"

# function to get data from api

def casesData():
    # getting the json data by calling api
    data = ((requests.get(url)).json())
    states = []

    # getting states
    for key in data.items():
        states.append(key[0])

    # getting statewise data
    for state in states:
        f = (data[state]['districtData'])
        tc = []
        dis = []
        act, con, dea, rec = 0, 0, 0, 0

        # getting districtwise data
        for key in (data[state]['districtData']).items():
            district = key[0]
            dis.append(district)
            active = data[state]['districtData'][district]['active']
            confirmed = data[state]['districtData'][district]['confirmed']
            deaths = data[state]['districtData'][district]['deceased']
            recovered = data[state]['districtData'][district]['recovered']
            if district == 'Unknown':
                active, confirmed, deaths, recovered = 0, 0, 0, 0
            tc.append([active, confirmed, deaths, recovered])
            act = act + active
            con = con + confirmed
            dea = dea + deaths
            rec = rec + recovered
        tc.append([act, con, dea, rec])
        dis.append('Total')
        parameters = ['Active', 'Confirmed', 'Deaths', 'Recovered']

    # creating a dataframe
    df = pd.DataFrame(tc, dis, parameters)
    print('COVID - 19', state, 'District Wise Data')
    print(df)

    # plotting of data
    plt.bar(dis, df['Active'], width = 0.5, align = 'center')
    fig = plt.gcf()
    fig.set_size_inches(18.5, 10.5)
    plt.xticks(rotation = 75)
    plt.show()
    print('*' * 100)

# states data available through API
'''

```

```

0 State Unassigned
1 Andaman and Nicobar Islands
2 Andhra Pradesh
3 Arunachal Pradesh
4 Assam
5 Bihar
6 Chandigarh
7 Chhattisgarh
8 Delhi
9 Dadra and Nagar Haveli and Daman and Diu
10 Goa
11 Gujarat
12 Himachal Pradesh
13 Haryana
14 Jharkhand
15 Jammu and Kashmir
16 Karnataka
17 Kerala
18 Ladakh
19 Lakshadweep
20 Maharashtra
21 Meghalaya
22 Manipur
23 Madhya Pradesh
24 Mizoram
25 Nagaland
26 Odisha
27 Punjab
28 Puducherry
29 Rajasthan
30 Sikkim
31 Telangana
32 Tamil Nadu
33 Tripura
34 Uttar Pradesh
35 Uttarakhand
36 West Bengal
'''

```

```
casesData()
```

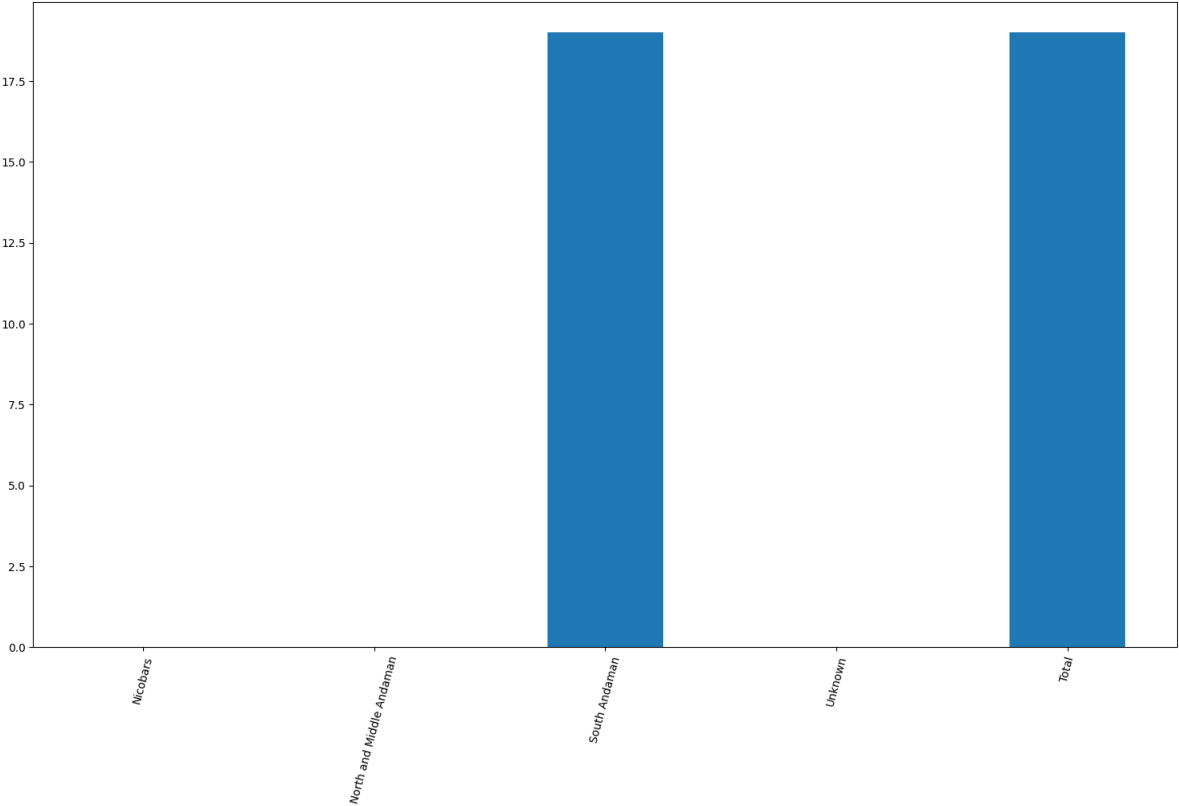
COVID - 19 State Unassigned District Wise Data

	Active	Confirmed	Deaths	Recovered
Unassigned	0	0	0	0
Total	0	0	0	0



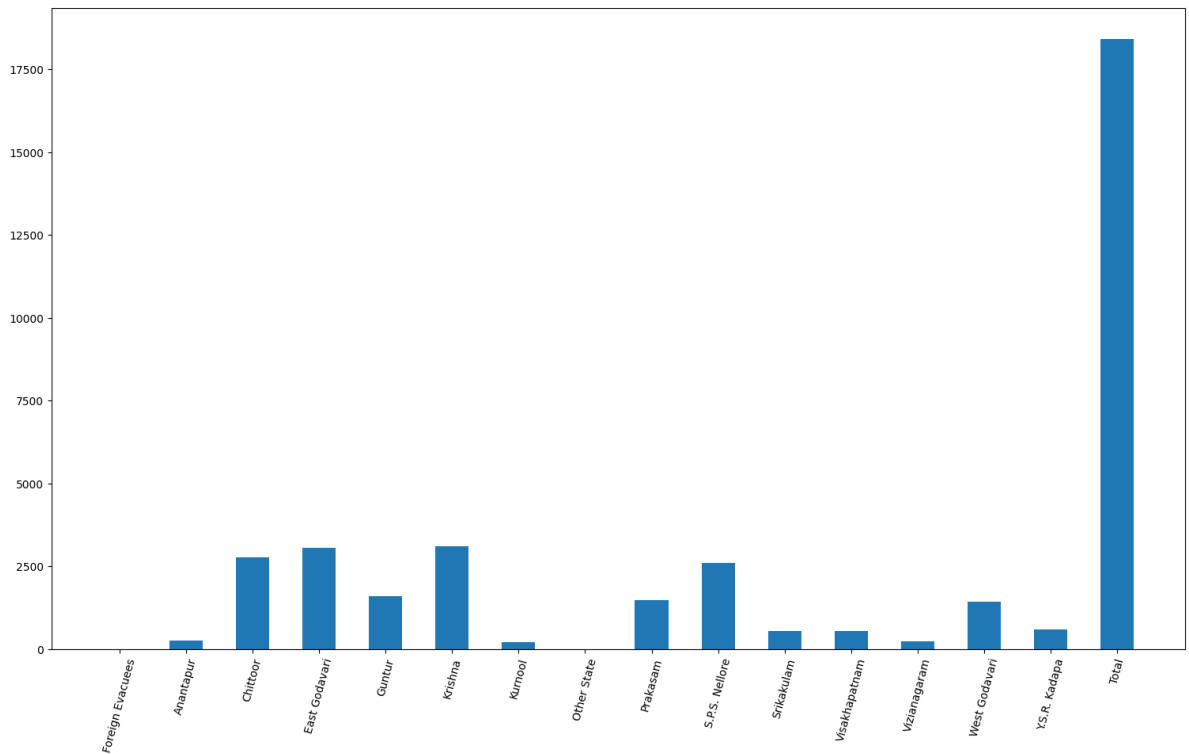
COVID - 19 Andaman and Nicobar Islands District Wise Data

	Active	Confirmed	Deaths	Recovered
Nicobars	0	0	0	0
North and Middle Andaman	0	1	0	1
South Andaman	19	51	0	32
Unknown	0	0	0	0
Total	19	52	0	33



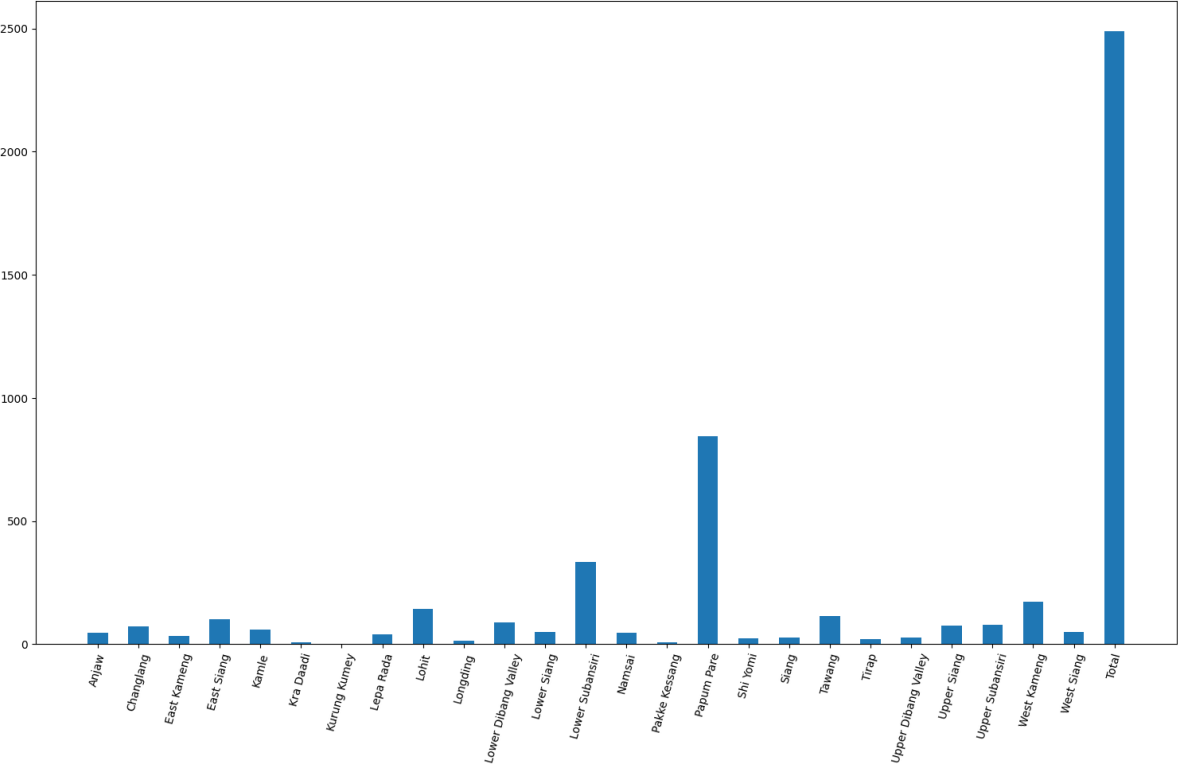
COVID - 19 Andhra Pradesh District Wise Data

	Active	Confirmed	Deaths	Recovered
Foreign Evacuees	0	434	0	434
Anantapur	247	156673	1089	155337
Chittoor	2778	234198	1783	229637
East Godavari	3065	281384	1232	277087
Guntur	1605	169978	1163	167210
Krishna	3111	111221	1250	106860
Kurnool	216	123525	844	122465
Other State	0	2461	0	2461
Prakasam	1470	131478	1023	128985
S.P.S. Nellore	2591	136685	973	133121
Srikakulam	557	121217	769	119891
Visakhapatnam	544	153395	1089	151762
Vizianagaram	225	81707	669	80813
West Godavari	1422	171354	1071	168861
Y.S.R. Kadapa	586	111341	627	110128
Total	18417	1987051	13582	1955052



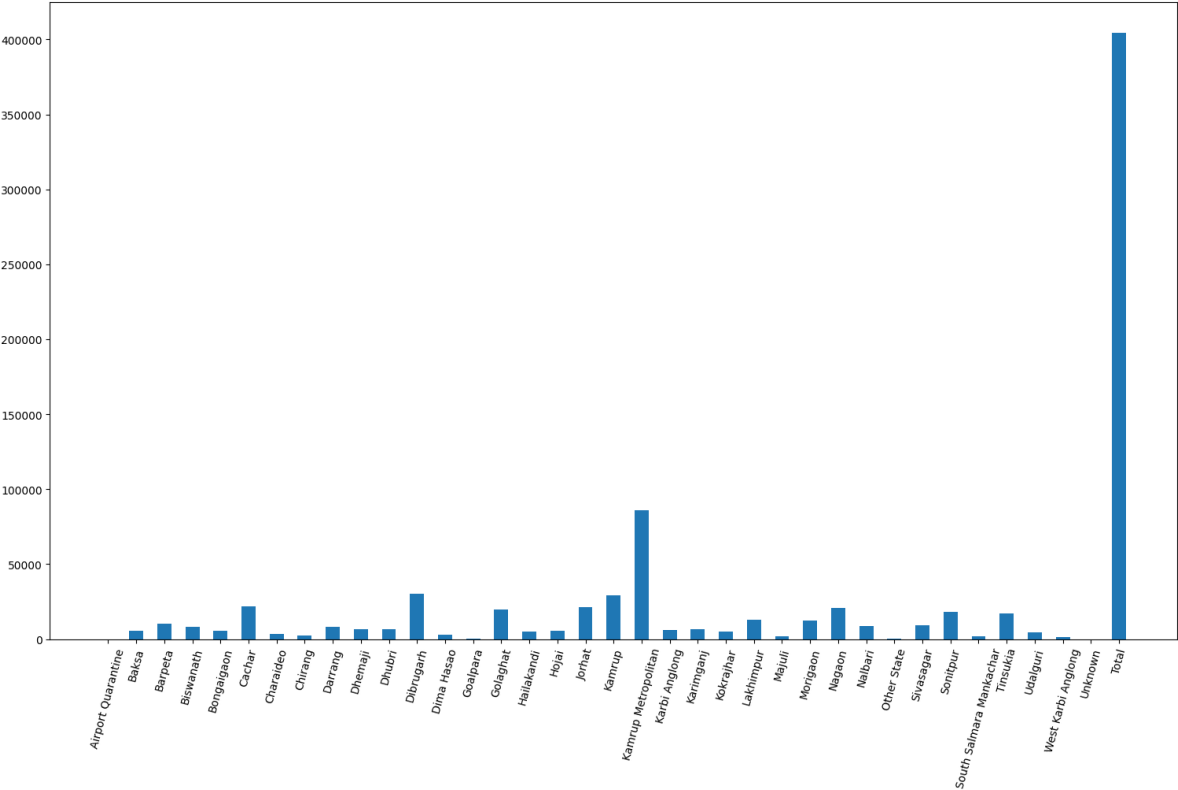
COVID - 19 Arunachal Pradesh District Wise Data

	Active	Confirmed	Deaths	Recovered
Anjaw	48	985	3	934
Changlang	71	3621	20	3530
East Kameng	35	1066	0	1031
East Siang	102	2936	17	2817
Kamle	60	460	0	400
Kra Daadi	7	256	0	249
Kurung Kumey	2	507	1	504
Lepa Rada	41	762	2	719
Lohit	144	2656	26	2486
Longding	14	728	2	712
Lower Dibang Valley	89	2147	9	2049
Lower Siang	50	703	8	645
Lower Subansiri	333	2610	11	2266
Namsai	48	1958	15	1895
Pakke Kessang	9	390	0	381
Papum Pare	844	17113	87	16182
Shi Yomi	25	221	0	196
Siang	27	393	3	363
Tawang	115	2283	17	2151
Tirap	20	1005	3	982
Upper Dibang Valley	26	290	2	262
Upper Siang	76	881	1	804
Upper Subansiri	80	1903	6	1817
West Kameng	171	3194	13	3010
West Siang	51	1725	5	1669
Total	2488	50793	251	48054



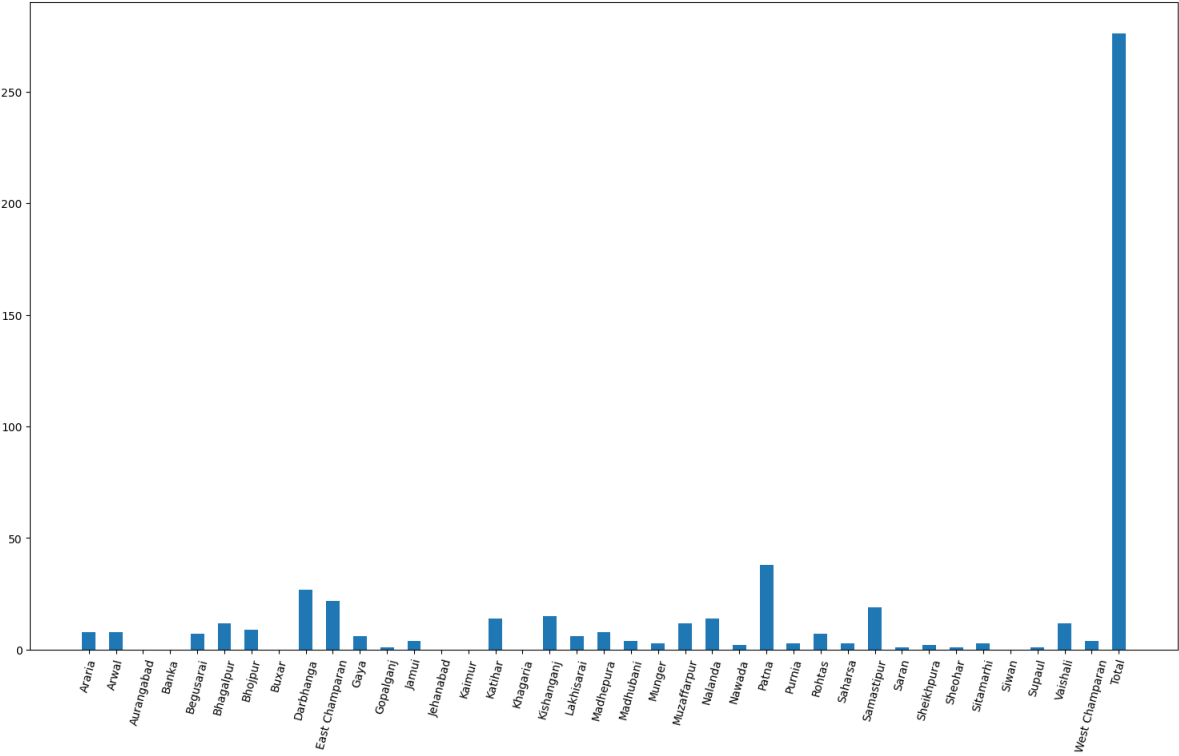
COVID - 19 Assam District Wise Data

	Active	Confirmed	Deaths	Recovered
Airport Quarantine	0	13	0	13
Baksa	5510	6013	56	447
Barpeta	10368	11543	151	1024
Biswanath	8010	8439	50	379
Bongaigaon	5321	6222	67	834
Cachar	22029	23713	186	1498
Charaideo	3312	3464	47	105
Chirang	2353	2606	34	219
Darrang	8315	10144	99	1730
Dhemaji	6769	7248	39	440
Dhubri	6590	7856	51	1215
Dibrugarh	30197	32973	367	2409
Dima Hasao	2880	3091	12	199
Goalpara	38	10532	81	568
Golaghat	19914	21779	209	1656
Hailakandi	4929	6079	34	1116
Hojai	5795	7058	103	1160
Jorhat	21134	23152	266	1752
Kamrup	28948	31268	246	2074
Kamrup Metropolitan	86012	102179	797	15370
Karbi Anglong	6131	6787	104	552
Karimganj	6649	7690	86	955
Kokrajhar	4898	5311	60	353
Lakhimpur	12699	13925	91	1135
Majuli	1686	1774	8	80
Morigaon	12264	12888	67	557
Nagaon	20934	23628	188	2506
Nalbari	8686	9612	98	828
Other State	152	153	0	1
Sivasagar	9278	9911	160	473
Sonitpur	17905	19836	204	1727
South Salmara Mankachar	1776	1839	16	47
Tinsukia	17346	19387	243	1798
Udalguri	4684	5418	68	666
West Karbi Anglong	1193	1233	3	37
Unknown	0	0	0	0
Total	404705	464764	4291	45923



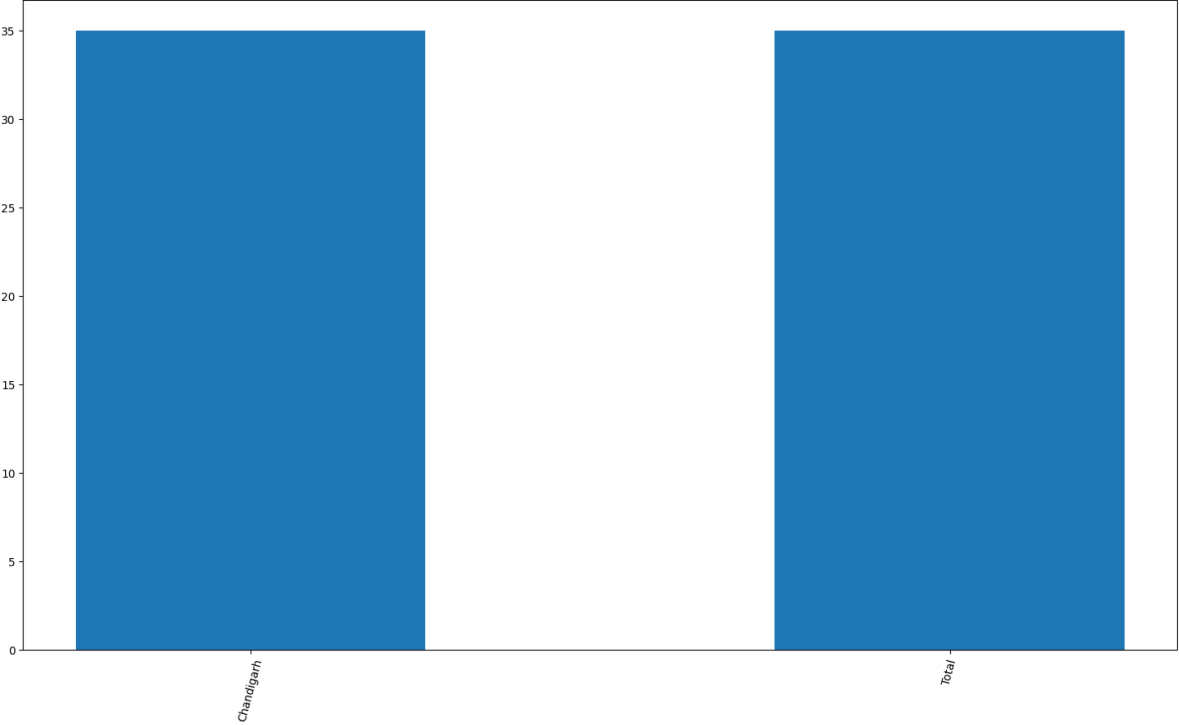
COVID - 19 Bihar District Wise Data

	Active	Confirmed	Deaths	Recovered
Araria	8	14958	116	14834
Arwal	8	7377	74	7295
Aurangabad	0	20009	75	19934
Banka	0	7378	112	7266
Begusarai	7	27181	457	26717
Bhagalpur	12	25825	309	25504
Bhojpur	9	10172	159	10004
Buxar	0	9248	182	9066
Darbhanga	27	10897	366	10504
East Champaran	22	19000	430	18548
Gaya	6	33937	279	33652
Gopalganj	1	16671	94	16576
Jamui	4	9410	106	9300
Jehanabad	0	10770	109	10661
Kaimur	0	4983	147	4836
Katihar	14	18119	94	18011
Khagaria	0	10054	88	9966
Kishanganj	15	10103	66	10022
Lakhisarai	6	7768	102	7660
Madhepura	8	12519	111	12400
Madhubani	4	18332	337	17991
Munger	3	15101	158	14940
Muzaffarpur	12	31379	621	30746
Nalanda	14	23421	468	22939
Nawada	2	10344	178	10164
Patna	38	146831	2330	144463
Purnia	3	24406	180	24223
Rohtas	7	13958	269	13682
Saharsa	3	17591	134	17454
Samastipur	19	19977	154	19804
Saran	1	23267	255	23011
Sheikhpura	2	7690	75	7613
Sheohar	1	4395	36	4358
Sitamarhi	3	9169	127	9039
Siwan	0	15193	170	15023
Supaul	1	17202	128	17073
Vaishali	12	19806	192	19601
West Champaran	4	20885	358	20523
Total	276	725326	9646	715403



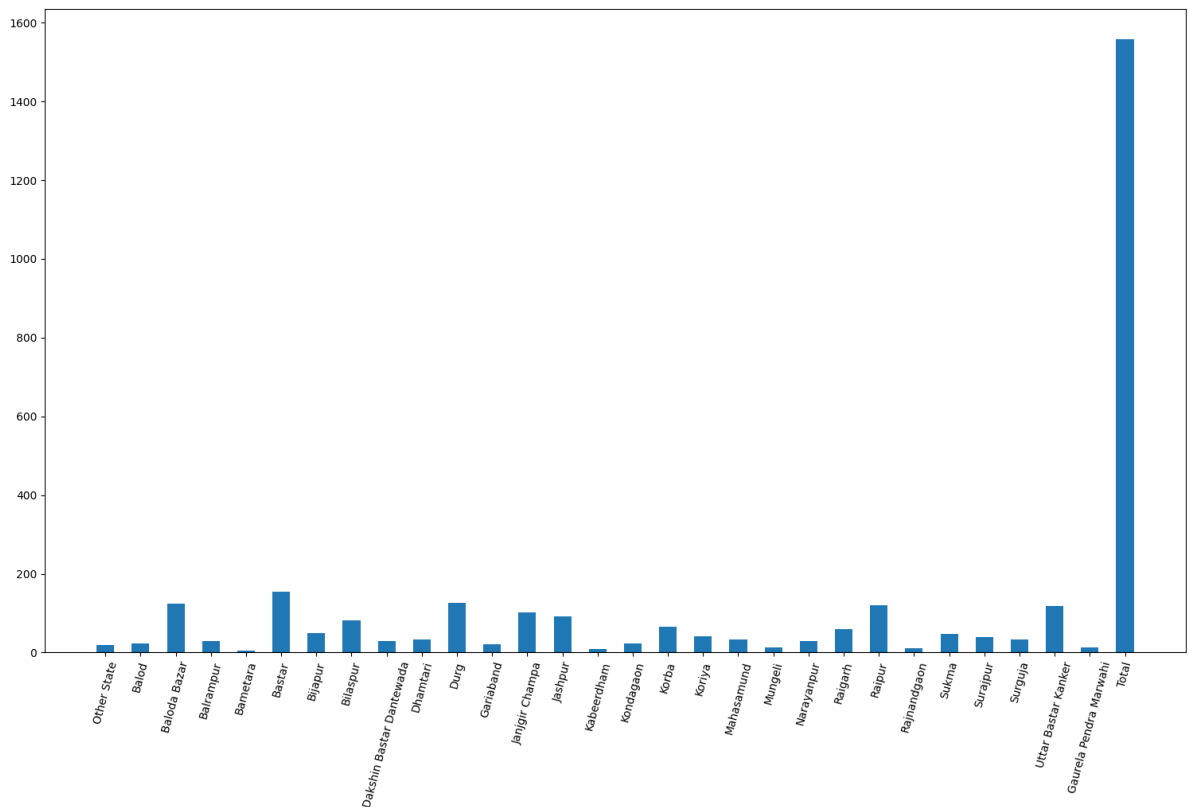
COVID - 19 Chandigarh District Wise Data

	Active	Confirmed	Deaths	Recovered
Chandigarh	35	61997	811	61151
Total	35	61997	811	61151



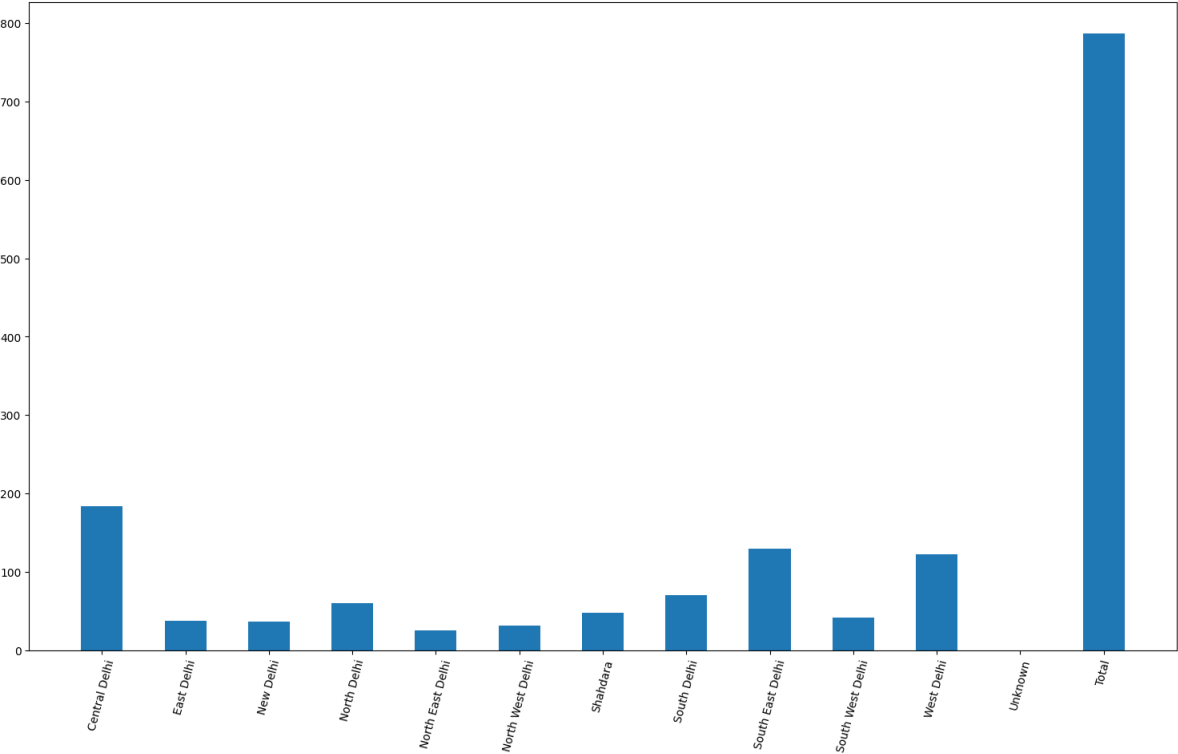
COVID - 19 Chhattisgarh District Wise Data

	Active	Confirmed	Deaths	Recovered
Other State	19	766	131	616
Balod	23	27256	396	26837
Baloda Bazar	124	43005	470	42411
Balrampur	30	20276	118	20128
Bametara	6	19943	236	19701
Bastar	154	20927	188	20585
Bijapur	50	8255	54	8151
Bilaspur	82	65457	1205	64170
Dakshin Bastar Dantewada	30	10746	24	10692
Dhamtari	33	27188	544	26611
Durg	127	96644	1794	94723
Gariaband	22	19668	194	19452
Janjgir Champa	102	57429	830	56497
Jashpur	92	26924	212	26620
Kabeerdham	9	22768	267	22492
Kondagaon	24	13062	99	12939
Korba	66	54569	575	53928
Koriya	41	26918	175	26702
Mahasamund	33	31319	364	30922
Mungeli	14	23891	167	23710
Narayanpur	30	4003	14	3959
Raigarh	60	62463	978	61425
Raipur	121	157796	3139	154536
Rajnandgaon	12	56011	514	55485
Sukma	48	7967	20	7899
Surajpur	40	29015	224	28751
Surguja	34	33638	245	33359
Uttar Bastar Kanker	118	23530	222	23190
Gaurela Pendra Marwahi	13	12005	146	11846
Total	1557	1003439	13545	988337



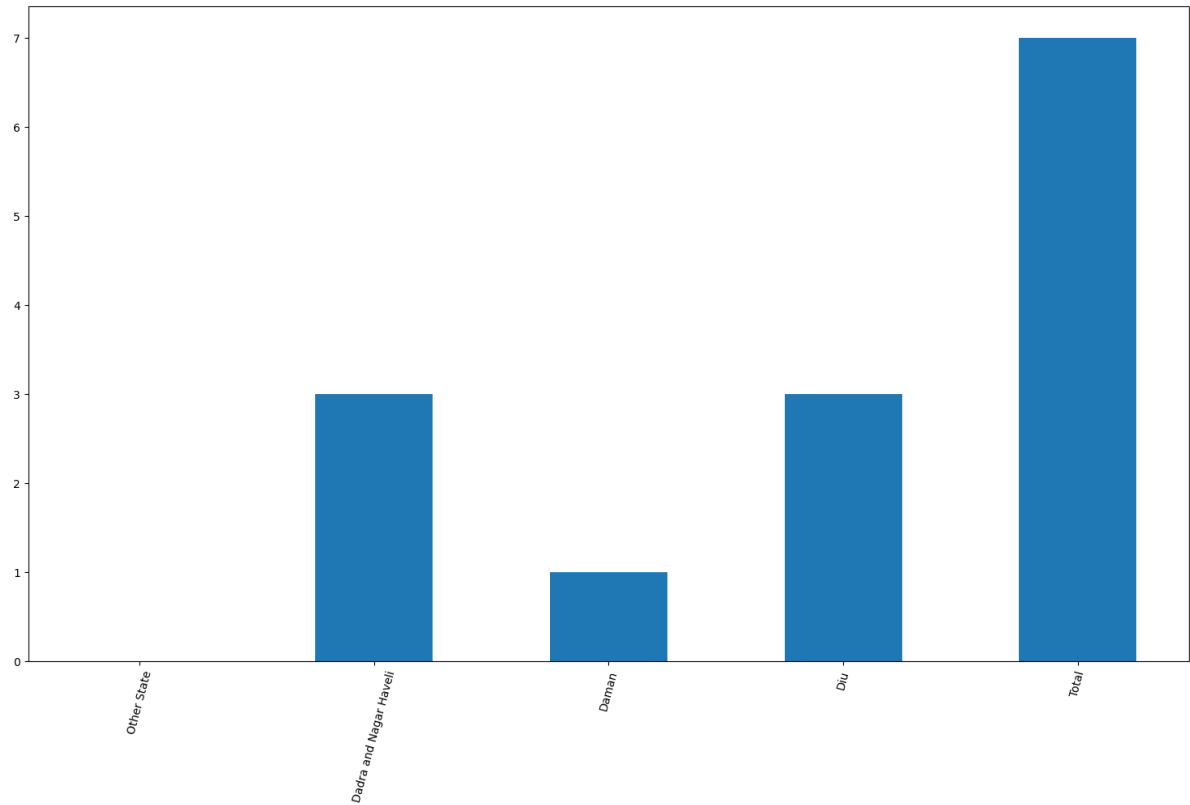
COVID - 19 Delhi District Wise Data

	Active	Confirmed	Deaths	Recovered
Central Delhi	184	184	0	0
East Delhi	38	38	0	0
New Delhi	37	37	0	0
North Delhi	60	60	0	0
North East Delhi	25	25	0	0
North West Delhi	31	32	1	0
Shahdara	48	48	0	0
South Delhi	70	70	0	0
South East Delhi	130	130	0	0
South West Delhi	42	42	0	0
West Delhi	122	122	0	0
Unknown	0	0	0	0
Total	787	788	1	0



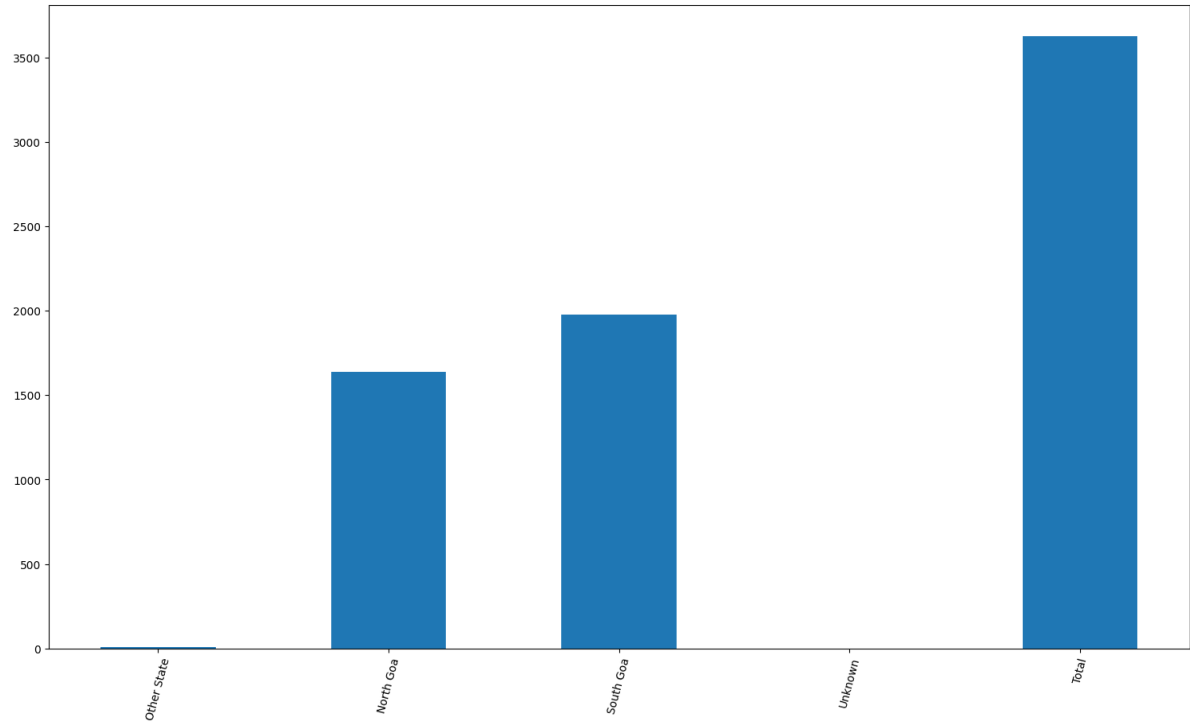
COVID - 19 Dadra and Nagar Haveli and Daman and Diu District Wise Data

	Active	Confirmed	Deaths	Recovered
Other State	0	0	0	0
Dadra and Nagar Haveli	3	5905	3	5894
Daman	1	3534	1	3506
Diu	3	1218	0	1215
Total	7	10657	4	10615



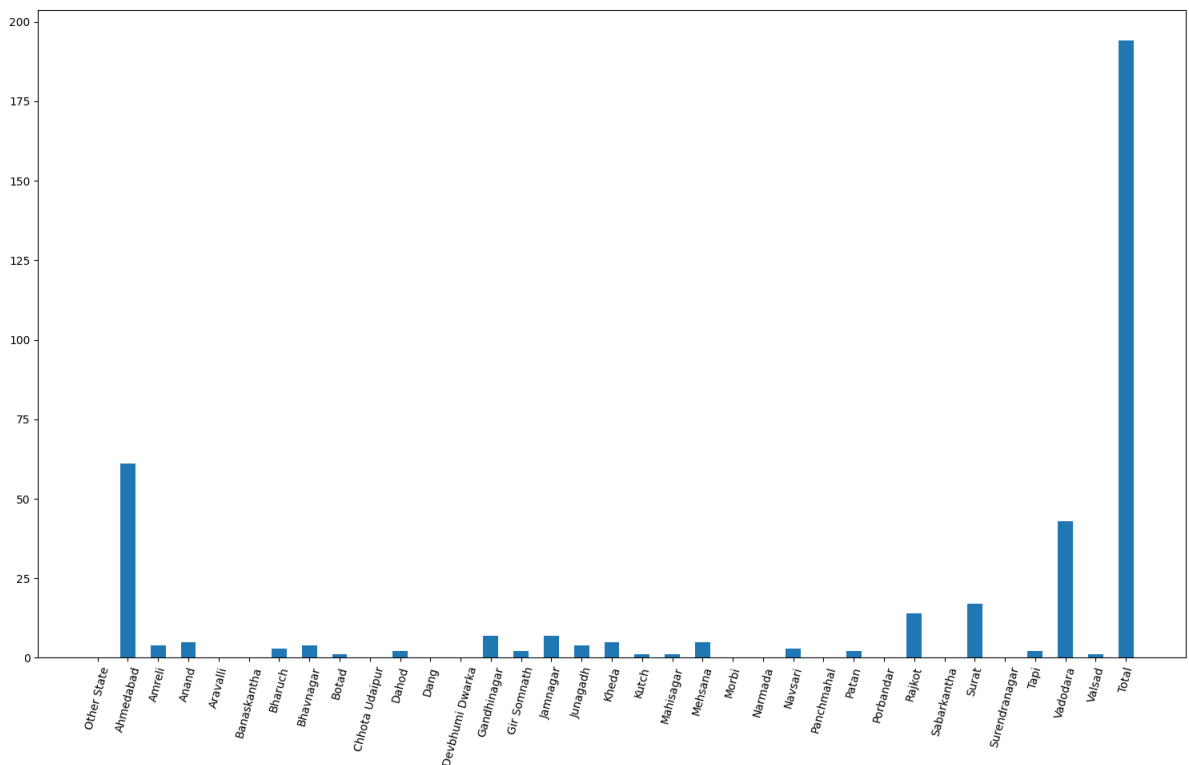
COVID - 19 Goa District Wise Data

	Active	Confirmed	Deaths	Recovered
Other State	9	200	1	190
North Goa	1639	2668	65	964
South Goa	1978	3511	126	1407
Unknown	0	0	0	0
Total	3626	6379	192	2561



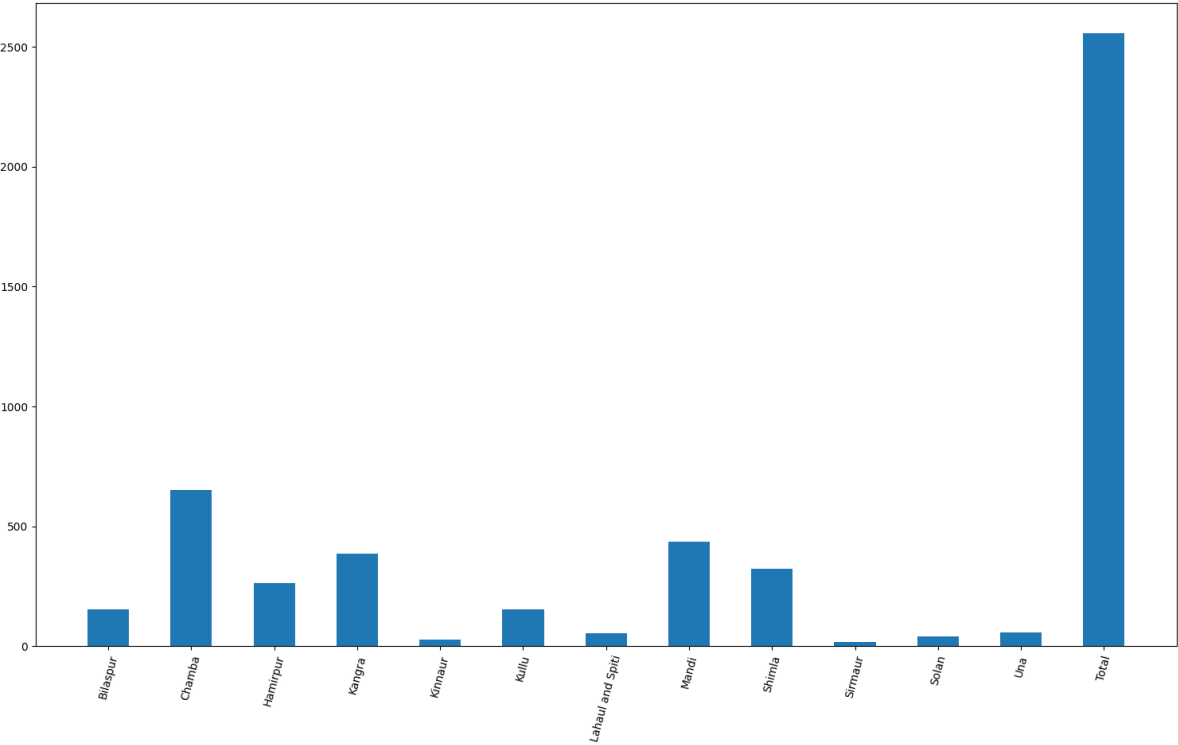
COVID - 19 Gujarat District Wise Data

	Active	Confirmed	Deaths	Recovered
Other State	0	162	3	159
Ahmedabad	61	238022	3411	234550
Amreli	4	10806	102	10700
Anand	5	9623	49	9569
Aravalli	0	5183	78	5105
Banaskantha	0	13631	162	13469
Bharuch	3	11425	118	11304
Bhavnagar	4	21413	300	21109
Botad	1	2218	42	2175
Chhota Udaipur	0	3395	38	3357
Dahod	2	9943	38	9903
Dang	0	864	18	846
Devbhumi Dwarka	0	4172	82	4090
Gandhinagar	7	20740	205	20528
Gir Somnath	2	8555	67	8486
Jamnagar	7	34949	477	34465
Junagadh	4	20469	271	20194
Kheda	5	10422	48	10369
Kutch	1	12587	145	12441
Mahisagar	1	8192	72	8119
Mehsana	5	24414	177	24232
Morbi	0	6502	87	6415
Narmada	0	5952	15	5937
Navsari	3	7155	24	7128
Panchmahal	0	11770	70	11700
Patan	2	11624	129	11493
Porbandar	0	3474	19	3455
Rajkot	14	57920	723	57183
Sabarkantha	0	9314	157	9157
Surat	17	143490	1954	141519
Surendranagar	0	8121	136	7985
Tapi	2	4438	23	4413
Vadodara	43	77912	788	77081
Valsad	1	6244	49	6194
Total	194	825101	10077	814830



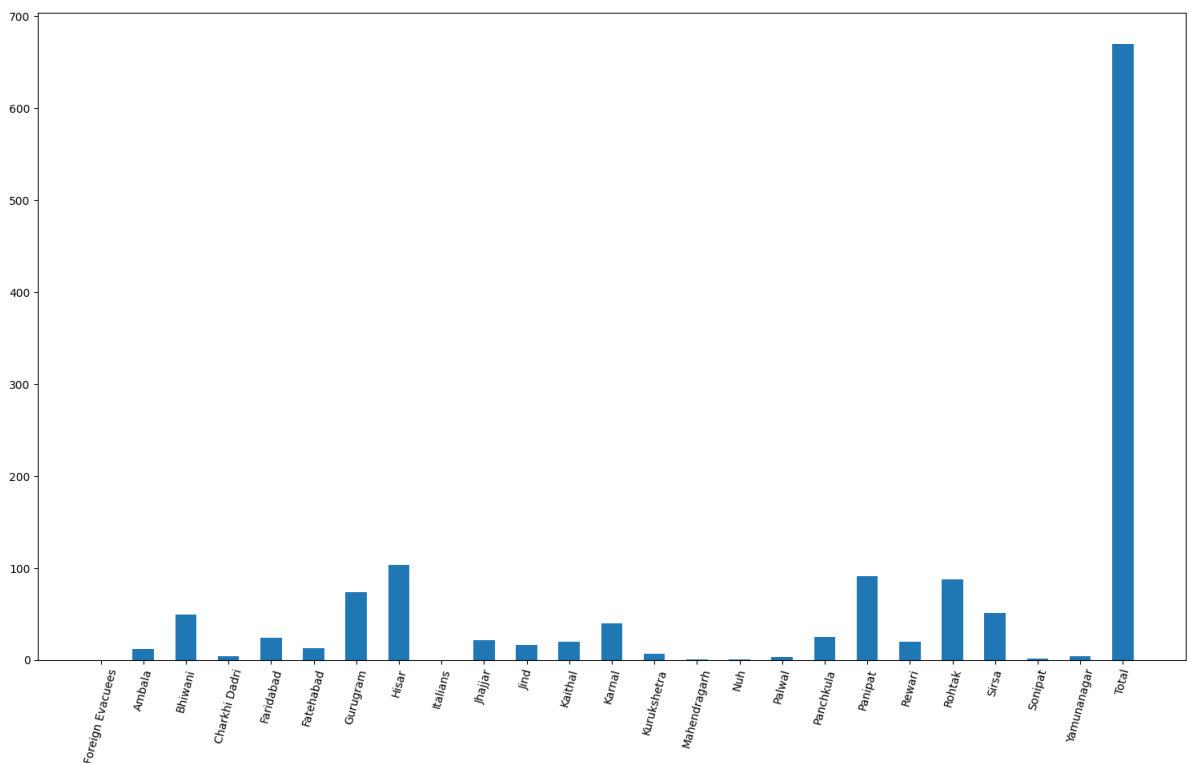
COVID - 19 Himachal Pradesh District Wise Data

	Active	Confirmed	Deaths	Recovered
Bilaspur	152	13084	79	12852
Chamba	652	12805	151	12000
Hamirpur	262	14821	257	14301
Kangra	385	46790	1044	45357
Kinnaur	27	3337	38	3272
Kullu	152	9294	154	8984
Lahaul and Spiti	53	2811	18	2740
Mandi	437	28651	405	27809
Shimla	324	26052	608	25116
Sirmaur	17	15388	210	15161
Solan	39	22459	314	22106
Una	56	13498	245	13195
Total	2556	208990	3523	202893



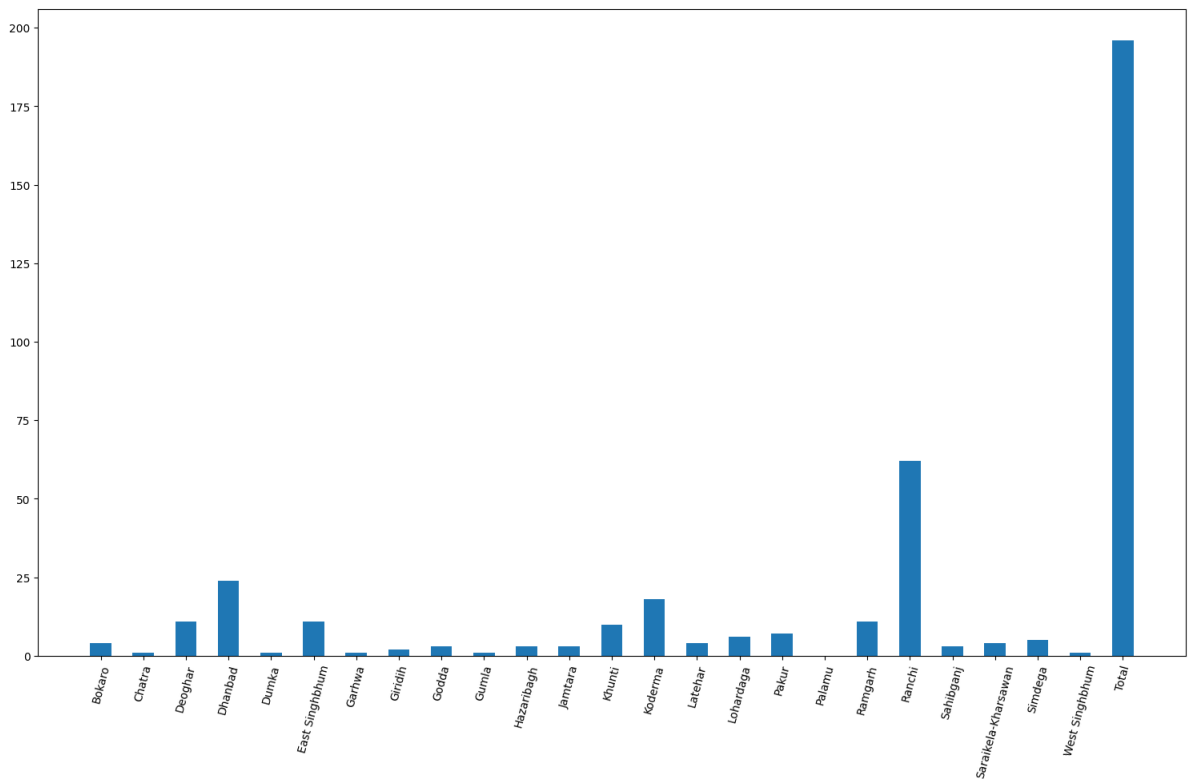
COVID - 19 Haryana District Wise Data

	Active	Confirmed	Deaths	Recovered
Foreign Evacuees	0	0	0	0
Ambala	12	30104	509	29583
Bhiwani	49	22394	605	21740
Charkhi Dadri	4	5068	132	4932
Faridabad	24	99801	716	99061
Fatehabad	13	17858	463	17382
Gurugram	74	180972	920	179978
Hisar	103	53976	1039	52834
Italians	0	0	0	0
Jhajjar	22	18827	305	18500
Jind	16	21202	522	20664
Kaithal	20	11218	338	10860
Karnal	40	39999	546	39413
Kurukshetra	7	22114	356	21751
Mahendragarh	1	21687	153	21533
Nuh	1	5010	120	4889
Palwal	3	10981	153	10825
Panchkula	25	30656	374	30257
Panipat	91	31135	565	30479
Rewari	20	20304	209	20075
Rohtak	88	25876	499	25289
Sirsa	51	29256	467	28738
Sonipat	2	47126	254	46870
Yamunanagar	4	24566	408	24154
Total	670	770130	9653	759807



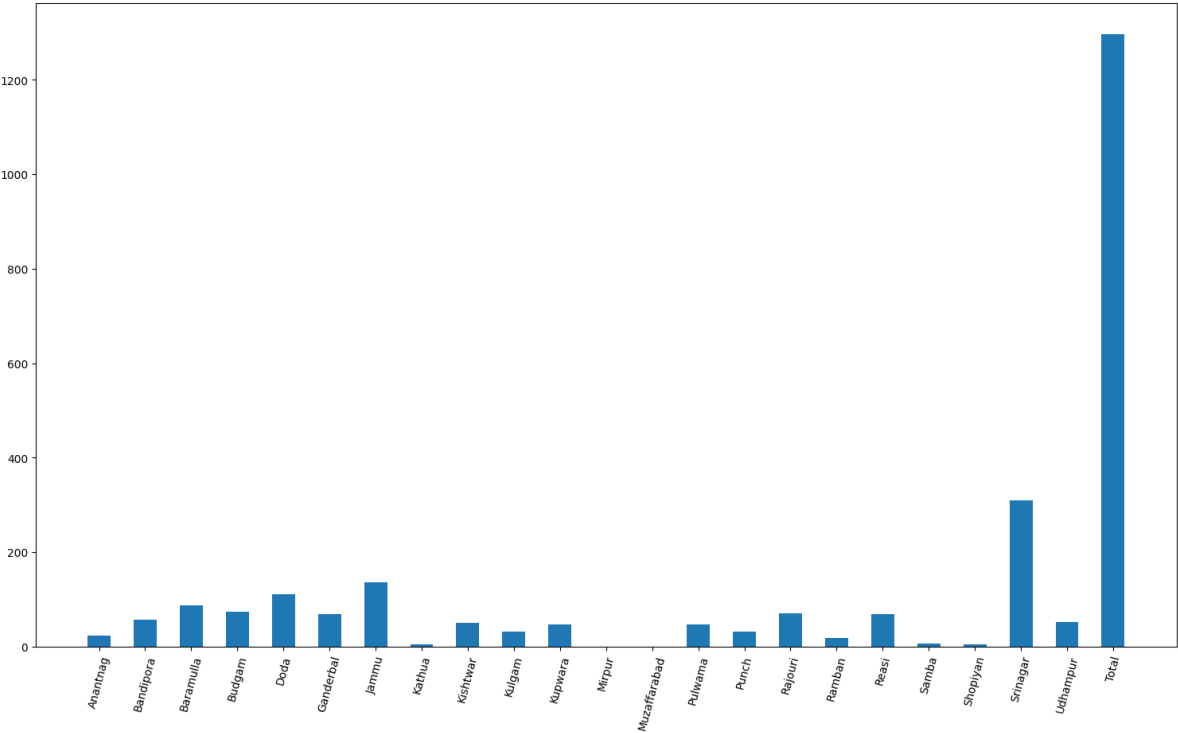
COVID - 19 Jharkhand District Wise Data

	Active	Confirmed	Deaths	Recovered
Bokaro	4	19413	286	19123
Chatra	1	6025	53	5971
Deoghar	11	10801	113	10677
Dhanbad	24	16503	379	16100
Dumka	1	4631	47	4583
East Singhbhum	11	51780	1043	50726
Garhwa	1	6884	94	6789
Giridih	2	8959	130	8827
Godda	3	5836	87	5746
Gumla	1	9893	38	9854
Hazaribagh	3	19581	186	19392
Jamtara	3	5555	60	5492
Khunti	10	7783	96	7677
Koderma	18	12871	136	12717
Latehar	4	7863	57	7802
Lohardaga	6	6689	88	6595
Pakur	7	2550	12	2531
Palamu	0	12289	110	12179
Ramgarh	11	13896	196	13689
Ranchi	62	85440	1585	83793
Sahibganj	3	4816	42	4771
Saraikela-Kharsawan	4	7204	67	7133
Simdega	5	7191	92	7094
West Singhbhum	1	13001	133	12867
Total	196	347454	5130	342128



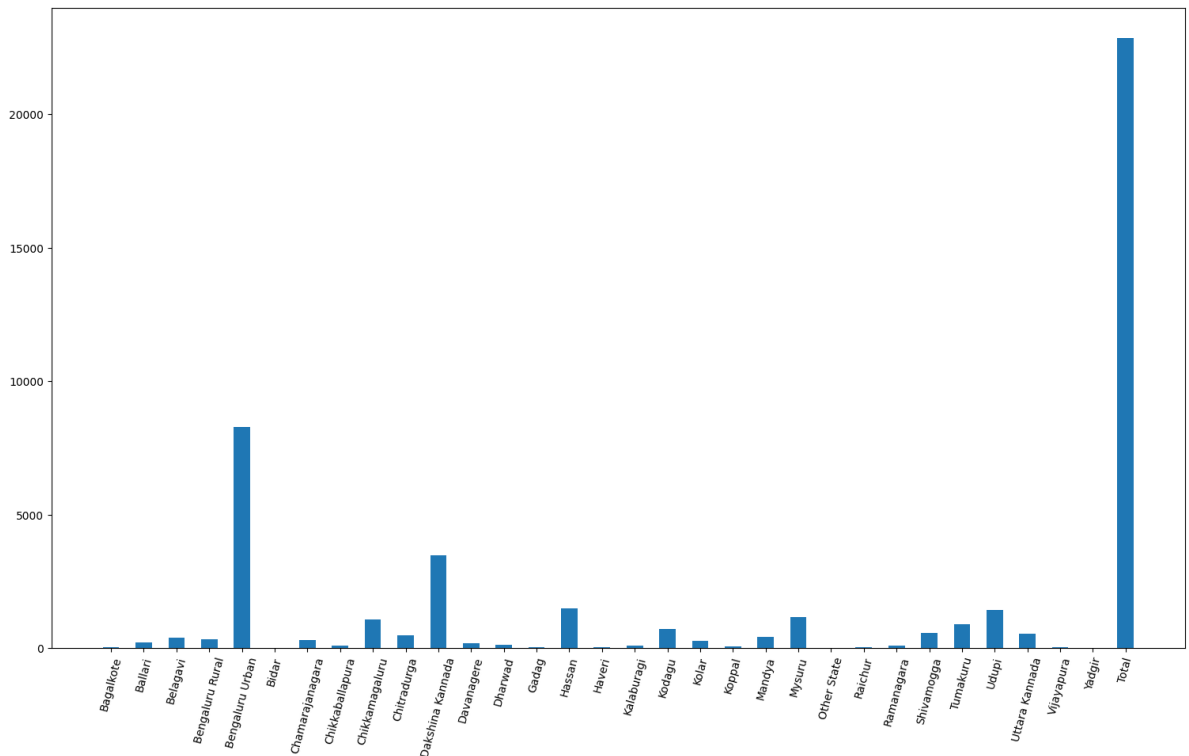
COVID - 19 Jammu and Kashmir District Wise Data

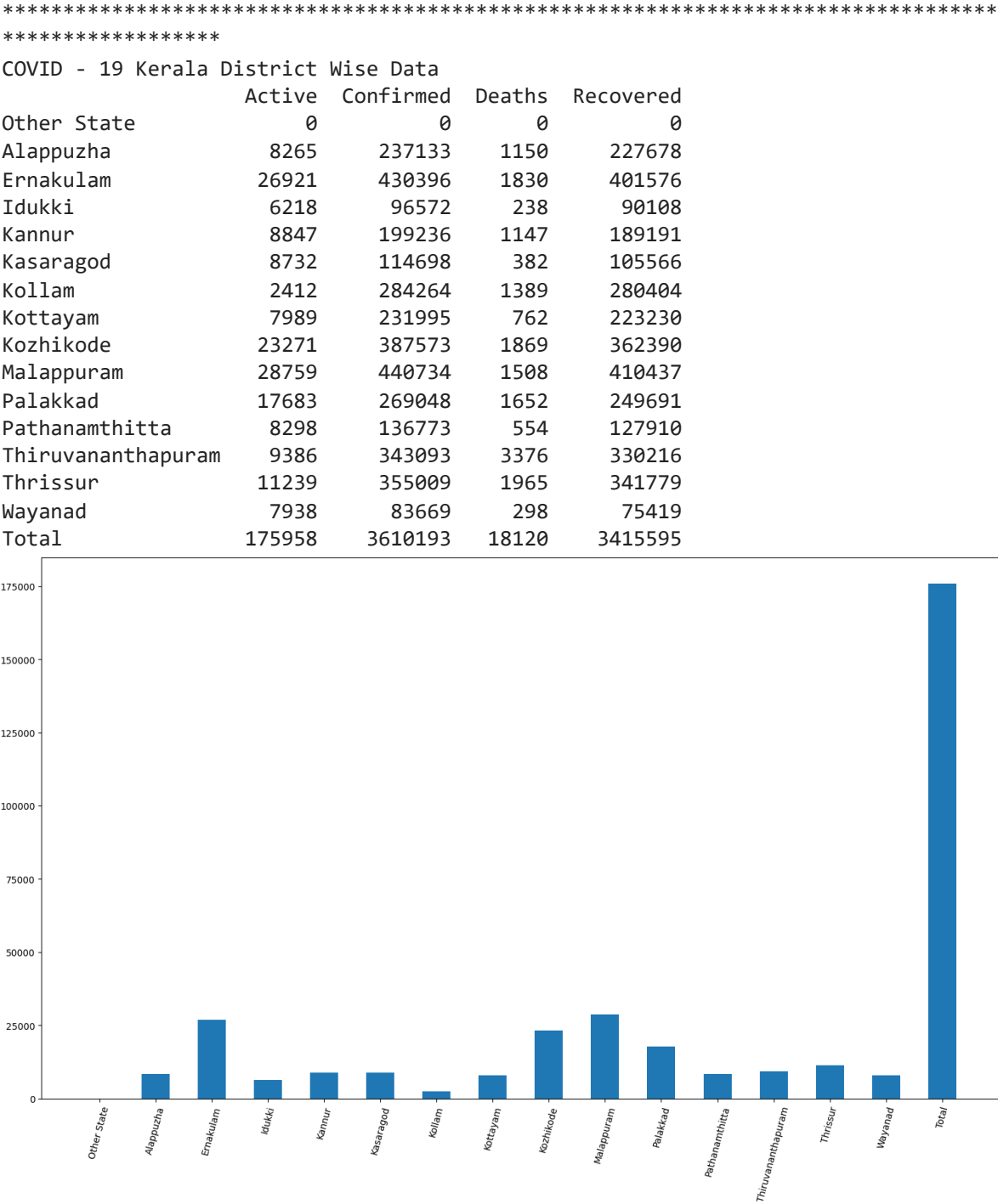
	Active	Confirmed	Deaths	Recovered
Anantnag	24	16346	205	16117
Bandipora	57	9531	100	9374
Baramulla	88	23736	282	23366
Budgam	73	22984	206	22705
Doda	111	7374	128	7135
Ganderbal	69	9989	78	9842
Jammu	136	52877	1140	51601
Kathua	4	9268	151	9113
Kishtwar	50	4695	44	4601
Kulgam	32	11312	117	11163
Kupwara	47	14137	165	13925
Mirpur	0	0	0	0
Muzaffarabad	0	0	0	0
Pulwama	47	15240	194	14999
Punch	31	6285	97	6157
Rajouri	71	11006	228	10707
Ramban	18	5980	67	5895
Reasi	68	6336	43	6225
Samba	6	7127	119	7002
Shopiyan	4	5588	58	5526
Srinagar	309	71719	834	70576
Udhampur	52	11355	137	11166
Total	1297	322885	4393	317195



COVID - 19 Karnataka District Wise Data

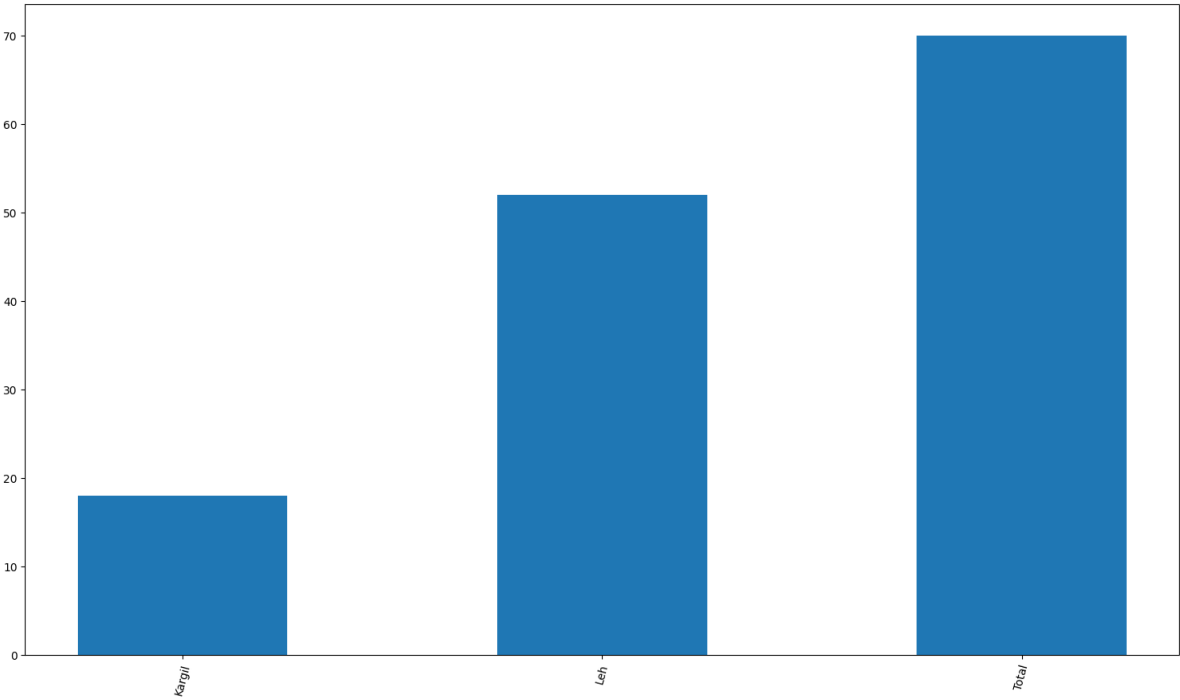
	Active	Confirmed	Deaths	Recovered
Bagalkote	39	35121	327	34755
Ballari	217	97504	1685	95602
Belagavi	390	78627	876	77361
Bengaluru Rural	336	61199	861	60002
Bengaluru Urban	8290	1231474	15923	1207260
Bidar	11	24284	396	23873
Chamarajanagara	292	32577	485	31789
Chikkaballapura	92	43776	423	43260
Chikkamagaluru	1059	49033	377	47597
Chitradurga	469	36095	192	35434
Dakshina Kannada	3479	104257	1477	99296
Davanagere	192	50500	590	49718
Dharwad	133	60600	1289	59176
Gadag	22	26004	316	25666
Hassan	1497	107826	1193	105134
Haveri	27	21884	631	21226
Kalaburagi	92	61687	818	60777
Kodagu	727	33974	301	32946
Kolar	262	45901	600	45039
Koppal	66	35117	518	34533
Mandya	405	72492	630	71457
Mysuru	1174	174199	2331	170694
Other State	0	36	3	33
Raichur	30	39900	329	39541
Ramanagara	93	24050	311	23646
Shivamogga	558	67431	1063	65810
Tumakuru	882	118431	1080	116469
Udupi	1427	71170	434	69309
Uttara Kannada	541	54051	727	52783
Vijayapura	35	36174	489	35650
Yadgir	14	27501	206	27281
Total	22851	2922875	36881	2863117





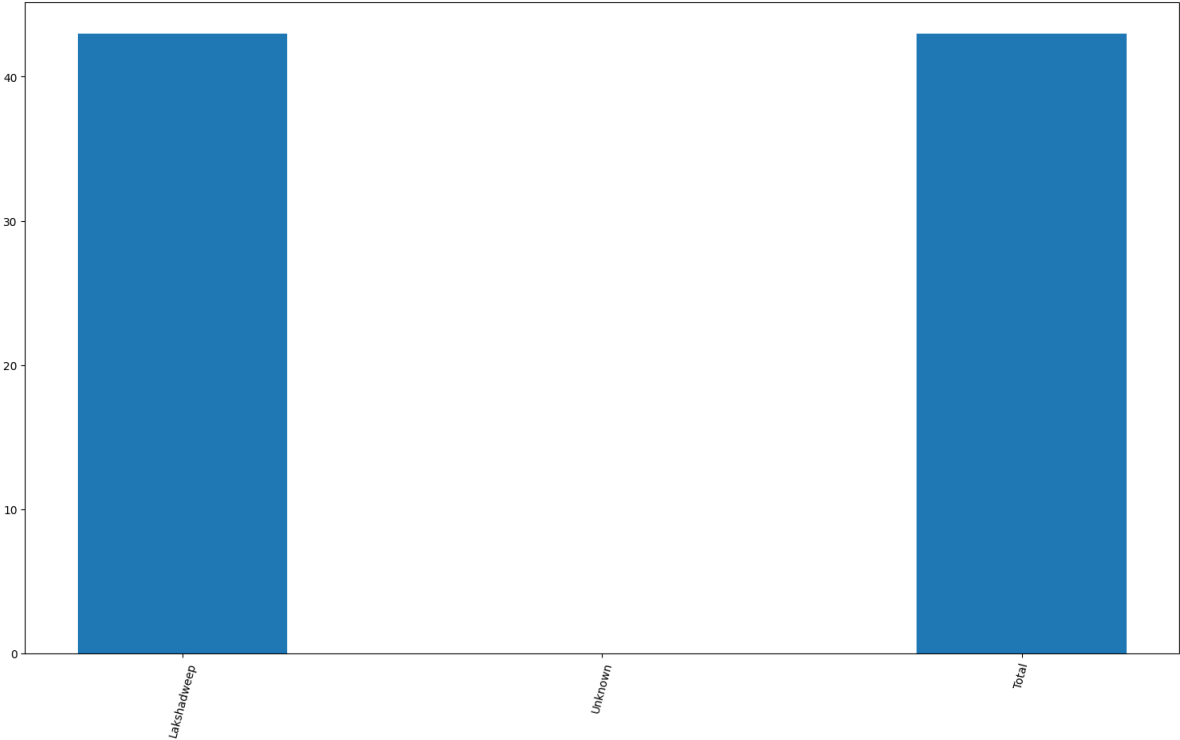
COVID - 19 Ladakh District Wise Data

	Active	Confirmed	Deaths	Recovered
Kargil	18	3572	58	3496
Leh	52	16835	149	16634
Total	70	20407	207	20130



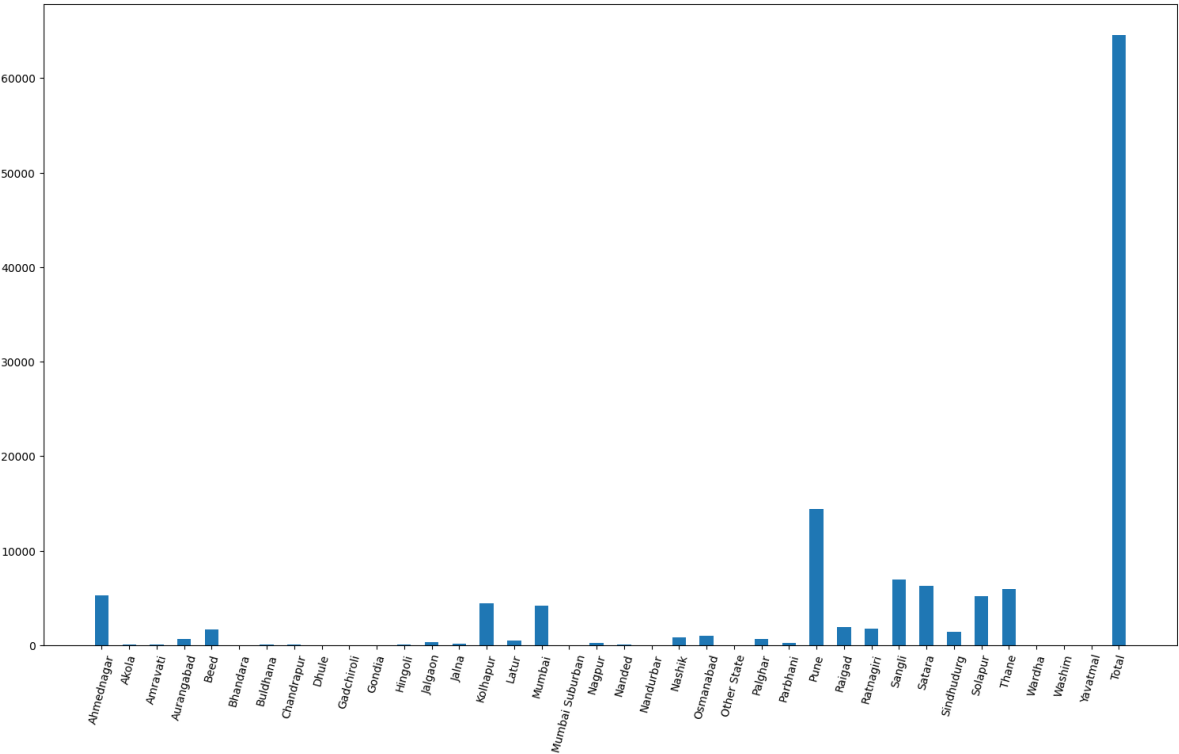
COVID - 19 Lakshadweep District Wise Data

	Active	Confirmed	Deaths	Recovered
Lakshadweep	43	10268	50	10135
Unknown	0	0	0	0
Total	43	10268	50	10135



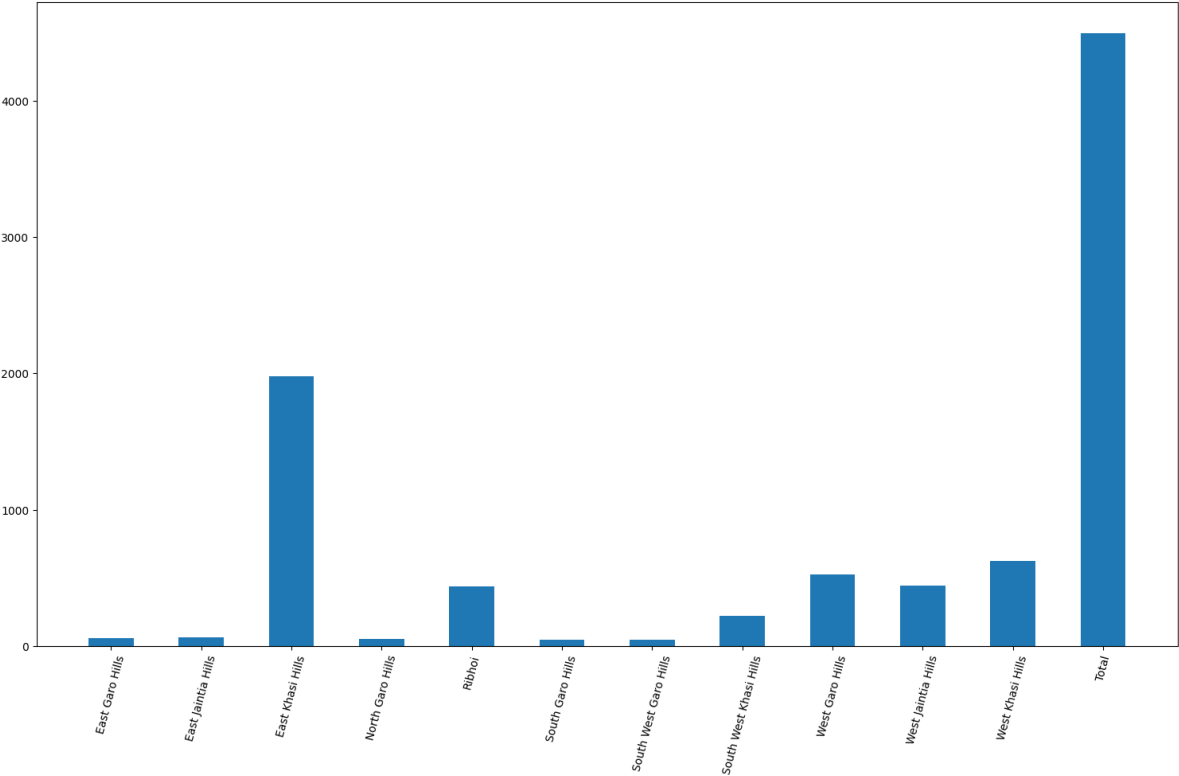
COVID - 19 Maharashtra District Wise Data

	Active	Confirmed	Deaths	Recovered
Ahmednagar	5231	294758	6304	283222
Akola	38	58638	1420	57176
Amravati	76	96012	1637	94297
Aurangabad	687	154499	4198	149600
Beed	1678	99459	2637	95137
Bhandara	0	60038	1113	58915
Buldhana	77	84828	765	83980
Chandrapur	75	88688	1606	87003
Dhule	0	46270	652	45606
Gadchiroli	18	30288	672	29566
Gondia	2	40534	568	39957
Hingoli	78	18419	498	17842
Jalgaon	320	139800	2662	136786
Jalna	175	60314	1199	58939
Kolhapur	4427	199490	5647	189411
Latur	499	91166	2406	88255
Mumbai	4212	738239	15968	715650
Mumbai Suburban	0	0	0	0
Nagpur	264	493063	9137	483591
Nanded	57	90649	2661	87925
Nandurbar	4	39968	948	39013
Nashik	839	403658	8561	394257
Osmanabad	1005	64970	1833	62021
Other State	28	146	116	0
Palghar	686	133835	3220	129915
Parbhani	248	52279	1220	50793
Pune	14419	1099851	18679	1066447
Raigad	1881	185702	4266	179549
Ratnagiri	1751	73420	2143	69522
Sangli	6964	192215	5217	180025
Satara	6239	226151	5471	214414
Sindhudurg	1440	49379	1259	46665
Solapur	5207	194066	4986	183777
Thane	5901	592025	11092	574998
Wardha	11	58342	1204	56962
Washim	20	41623	617	40983
Yavatmal	13	76220	1782	74421
Total	64570	6369002	134364	6166620



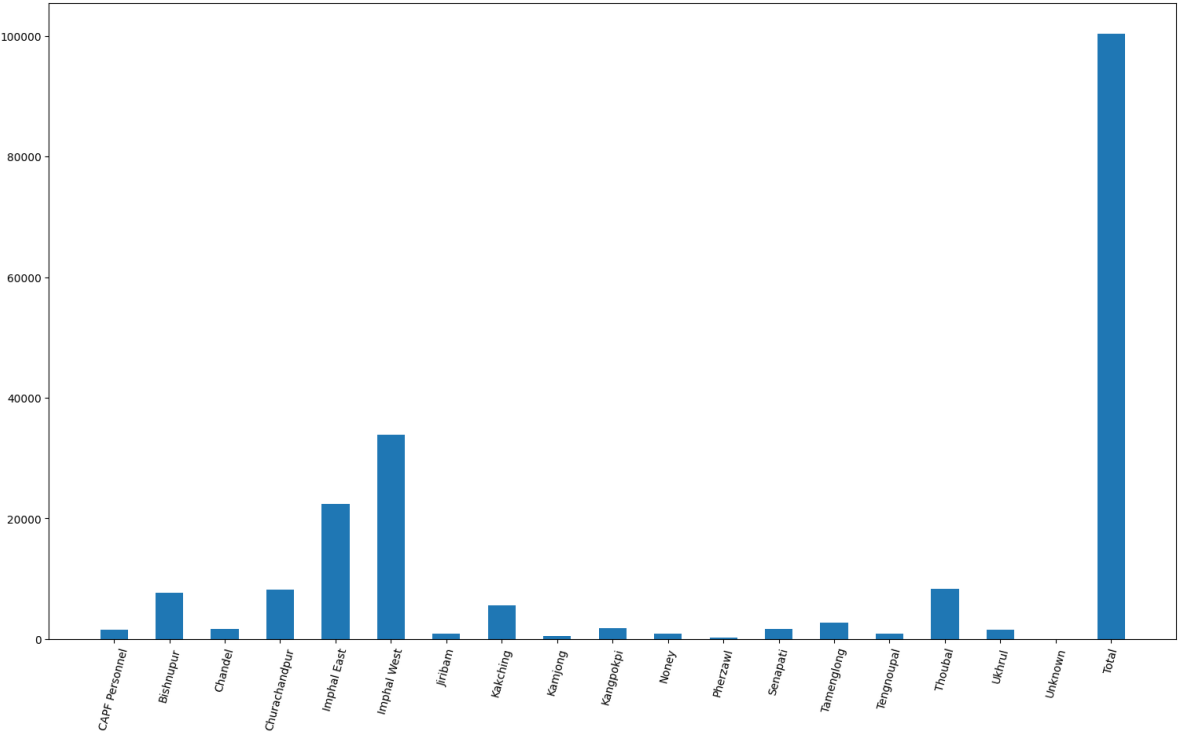
COVID - 19 Meghalaya District Wise Data

	Active	Confirmed	Deaths	Recovered
East Garo Hills	56	1761	9	1696
East Jaintia Hills	63	2228	28	2137
East Khasi Hills	1981	34271	837	31453
North Garo Hills	54	1622	8	1560
Ribhoi	437	8344	66	7841
South Garo Hills	45	1154	11	1098
South West Garo Hills	48	1792	15	1729
South West Khasi Hills	219	1951	12	1720
West Garo Hills	524	8461	65	7872
West Jaintia Hills	443	5599	105	5051
West Khasi Hills	626	3049	39	2384
Total	4496	70232	1195	64541



COVID - 19 Manipur District Wise Data

	Active	Confirmed	Deaths	Recovered
CAPF Personnel	1568	3251	2	1681
Bishnupur	7685	7897	154	58
Chandel	1684	1718	30	4
Churachandpur	8181	8377	138	58
Imphal East	22367	22898	381	150
Imphal West	33914	34490	524	52
Jiribam	865	873	6	2
Kakching	5612	5740	101	27
Kamjong	520	540	3	17
Kangpokpi	1828	1897	50	19
Noney	816	838	4	18
Pherzawl	255	270	0	15
Senapati	1635	1662	6	21
Tamenglong	2740	2783	11	32
Tengnoupal	821	844	10	13
Thoubal	8369	8532	140	23
Ukhrul	1533	1572	21	18
Unknown	0	0	0	0
Total	100393	104182	1581	2208

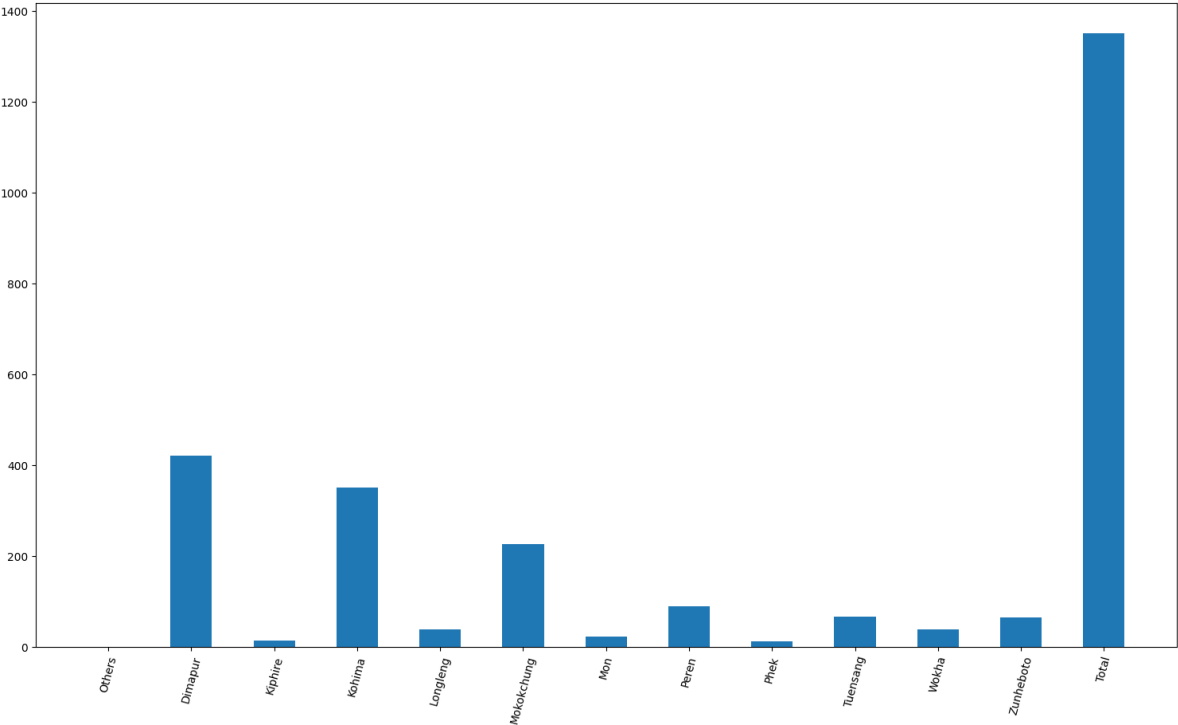


COVID - 19 Madhya Pradesh District Wise Data

	Active	Confirmed	Deaths	Recovered
Agar Malwa	0	3303	68	3235
Alirajpur	0	3501	48	3453
Anuppur	0	9229	89	9140
Ashoknagar	0	3670	57	3613
Balaghat	9	9090	64	9017
Barwani	6	8363	90	8267
Betul	32	12899	277	12590
Bhind	2	2994	32	2960
Bhopal	230	123323	972	122121
Burhanpur	0	2568	39	2529
Chhatarpur	10	7607	91	7506
Chhindwara	0	6732	120	6612
Damoh	93	8120	186	7841
Datia	6	6958	78	6874
Dewas	0	7723	51	7672
Dhar	15	12533	130	12388
Dindori	6	4623	29	4588
Guna	3	5132	44	5085
Gwalior	32	53092	633	52427
Harda	5	5055	96	4954
Hoshangabad	11	10680	99	10570
Indore	210	153011	1391	151410
Jabalpur	75	50641	670	49896
Jhabua	5	7688	64	7619
Katni	3	9365	120	9242
Khandwa	0	4040	94	3946
Khargone	10	13965	239	13716
Mandla	3	5187	25	5159
Mandsaur	1	8637	84	8552
Morena	6	8236	95	8135
Narsinghpur	4	11200	81	11115
Neemuch	12	7924	84	7828
Niwari	9	3711	48	3654
Other Region	0	0	0	0
Panna	6	7319	63	7250
Raisen	9	9233	194	9030
Rajgarh	38	8700	172	8490
Ratlam	31	17854	385	17438
Rewa	6	16431	155	16270
Sagar	48	16592	390	16154
Satna	3	11965	133	11829
Sehore	6	10136	73	10057
Seoni	7	6774	28	6739
Shahdol	4	10080	118	9958
Shajapur	2	6349	74	6273
Sheopur	1	3998	78	3919
Shivpuri	7	12393	125	12261
Sidhi	0	9219	87	9132
Singrauli	5	8793	82	8706
Tikamgarh	7	6863	114	6742
Ujjain	4	18896	172	18720
Umaria	6	6293	63	6224
Vidisha	4	11918	237	11677
Unknown	0	0	0	0
Total	992	790606	9031	780583

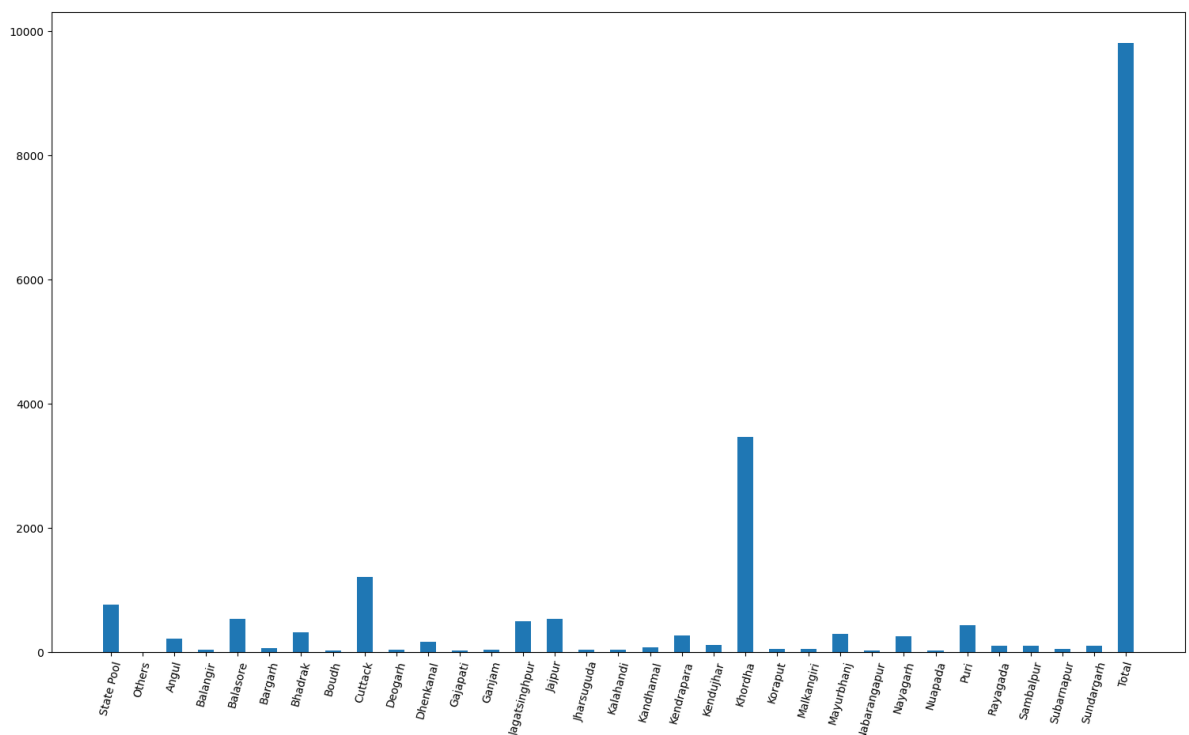
COVID - 19 Nagaland District Wise Data

	Active	Confirmed	Deaths	Recovered
Others	0	0	0	0
Dimapur	422	13335	362	11973
Kiphire	14	228	8	205
Kohima	352	8765	102	8167
Longleng	39	262	2	209
Mokokchung	226	1950	48	1627
Mon	23	1098	13	1046
Peren	90	873	3	773
Phek	13	476	17	444
Tuensang	67	985	11	904
Wokha	39	326	11	265
Zunheboto	66	577	14	488
Total	1351	28875	591	26101



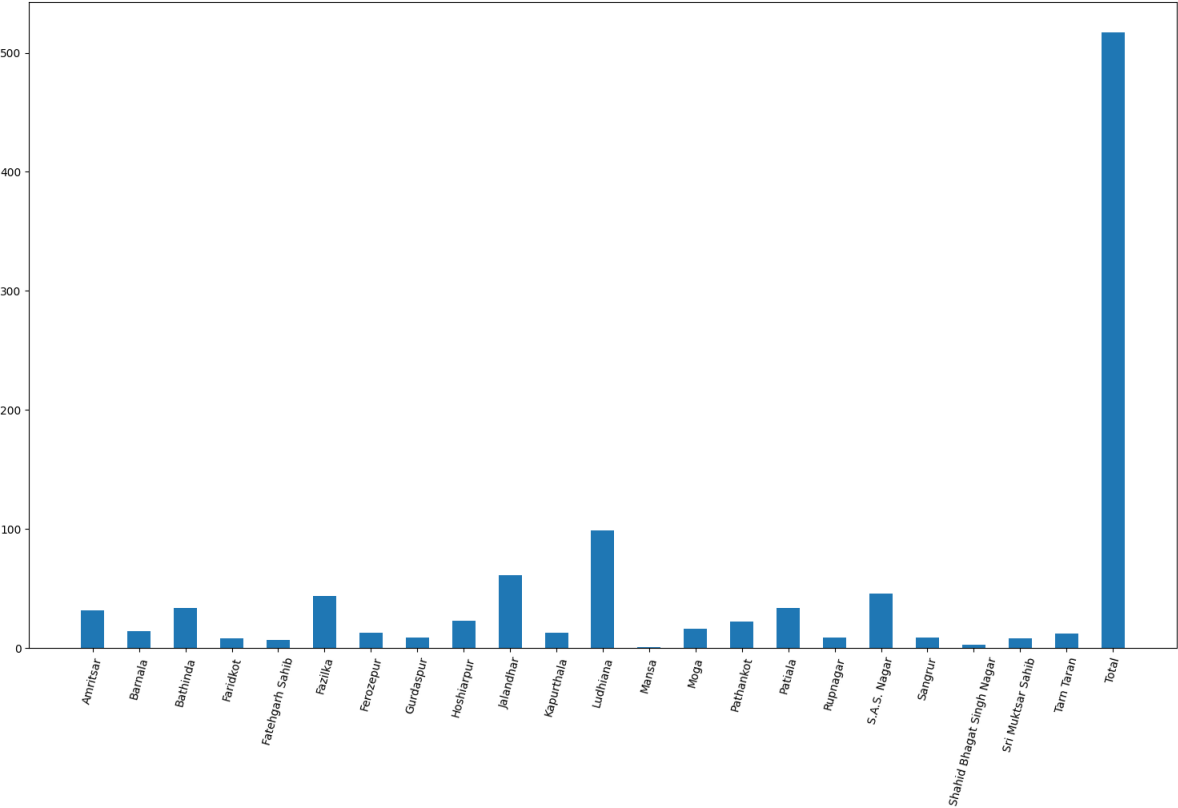
COVID - 19 Odisha District Wise Data

	Active	Confirmed	Deaths	Recovered
State Pool	762	27180	0	26418
Others	0	0	0	0
Angul	212	43056	279	42565
Balangir	36	23218	112	23070
Balasore	526	38584	227	37831
Bargarh	62	30775	306	30407
Bhadrak	310	25719	98	25311
Boudh	20	12528	106	12402
Cuttack	1209	88249	460	86580
Deogarh	30	6213	42	6141
Dhenkanal	158	19231	134	18939
Gajapati	16	9531	83	9432
Ganjam	38	33502	470	32994
Jagatsinghpur	496	26084	110	25478
Jajpur	533	41724	85	41106
Jharsuguda	27	23624	168	23429
Kalahandi	33	24172	203	23936
Kandhamal	73	11397	81	11243
Kendrapara	256	23736	155	23325
Kendujhar	114	20534	147	20273
Khordha	3456	153972	1365	149151
Koraput	48	18883	73	18762
Malkangiri	41	11522	48	11433
Mayurbhanj	294	39008	234	38480
Nabarangapur	21	23472	66	23385
Nayagarh	249	22829	166	22414
Nuapada	23	22812	83	22706
Puri	425	44013	408	43180
Rayagada	101	19887	161	19625
Sambalpur	99	30621	195	30327
Subarnapur	50	13098	48	13000
Sundargarh	95	60901	570	60236
Total	9813	990075	6683	973579



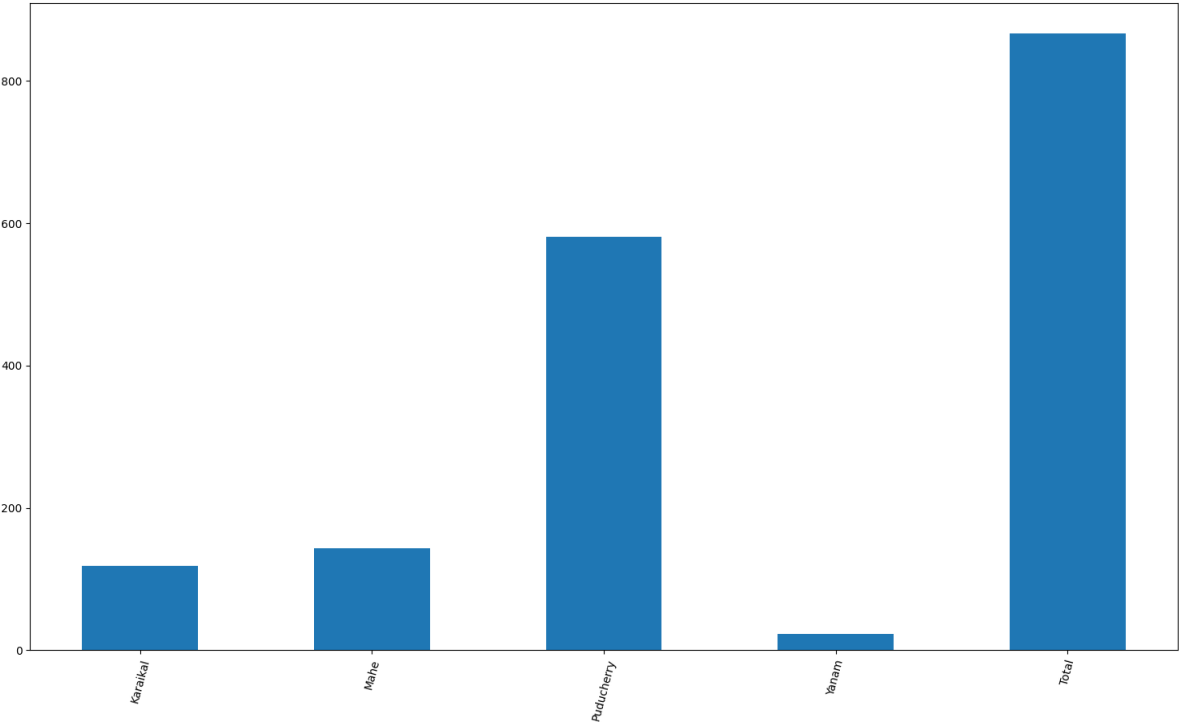
COVID - 19 Punjab District Wise Data

	Active	Confirmed	Deaths	Recovered
Amritsar	32	47118	1587	45499
Barnala	14	5912	242	5656
Bathinda	34	41547	1039	40474
Faridkot	8	13836	313	13515
Fatehgarh Sahib	7	8797	291	8499
Fazilka	44	20184	526	19614
Ferozepur	13	14245	499	13733
Gurdaspur	9	22246	797	21440
Hoshiarpur	23	30674	978	29673
Jalandhar	61	63162	1490	61611
Kapurthala	13	17771	553	17205
Ludhiana	99	87401	2095	85207
Mansa	1	15575	311	15263
Moga	16	8628	233	8379
Pathankot	22	18607	416	18169
Patiala	34	48752	1341	47377
Rupnagar	9	12880	417	12454
S.A.S. Nagar	46	68505	1057	67402
Sangrur	9	15693	868	14816
Shahid Bhagat Singh Nagar	3	11429	374	11052
Sri Muktsar Sahib	8	18730	523	18199
Tarn Taran	12	7986	375	7599
Total	517	599678	16325	582836



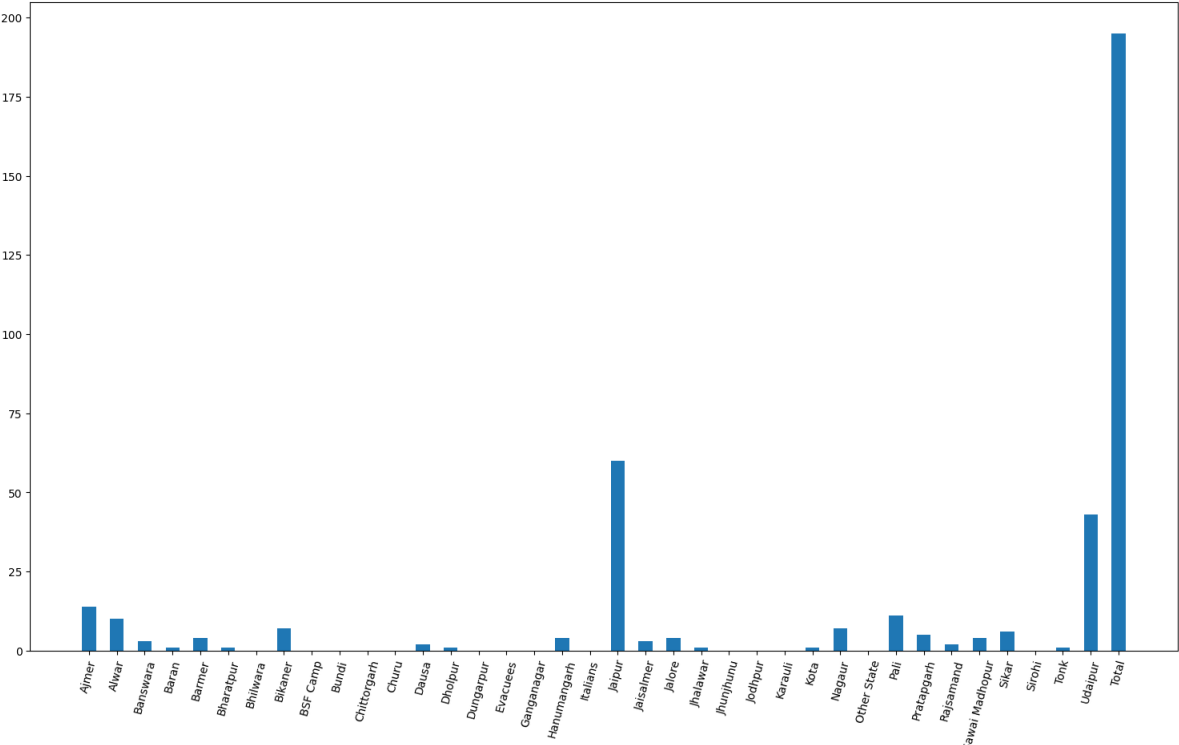
COVID - 19 Puducherry District Wise Data

	Active	Confirmed	Deaths	Recovered
Karaikal	119	15157	231	14807
Mahe	143	4977	38	4796
Puducherry	581	95120	1427	93112
Yanam	23	6626	105	6498
Total	866	121880	1801	119213



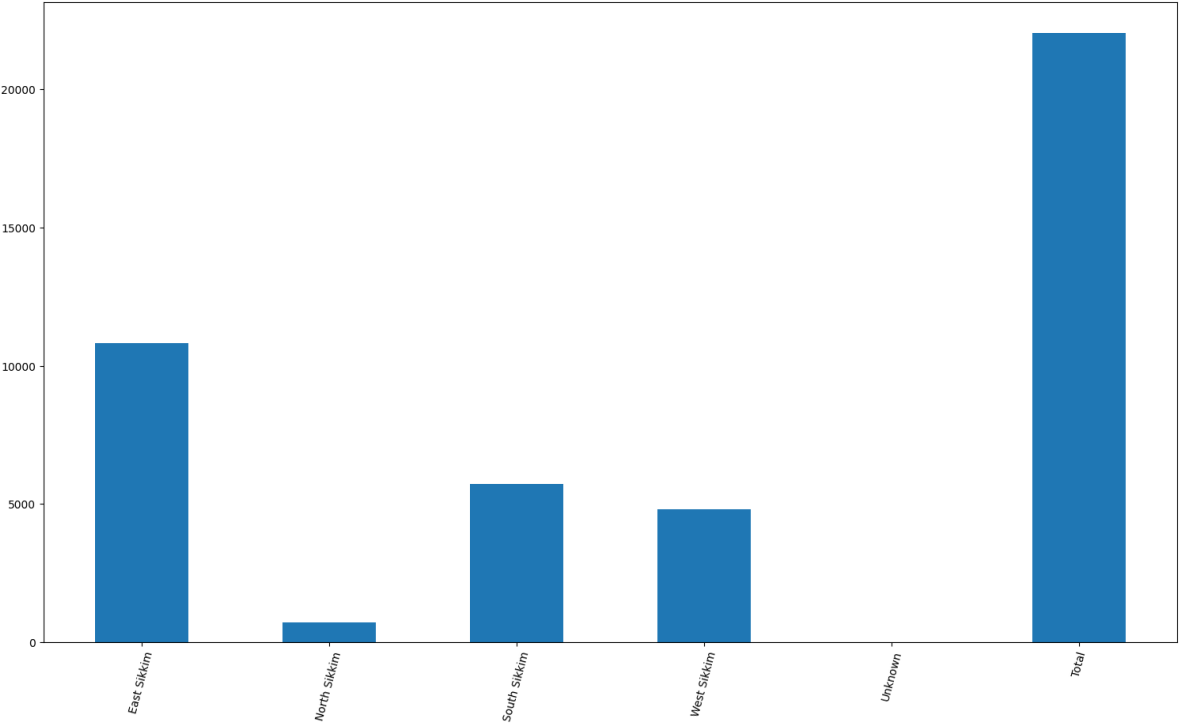
COVID - 19 Rajasthan District Wise Data

	Active	Confirmed	Deaths	Recovered
Ajmer	14	37715	410	37291
Alwar	10	59652	307	59335
Banswara	3	10005	104	9898
Baran	1	11993	61	11931
Barmer	4	15550	185	15361
Bharatpur	1	19590	260	19329
Bhilwara	0	29773	156	29617
Bikaner	7	40311	545	39759
BSF Camp	0	85	0	85
Bundi	0	7967	48	7919
Chittorgarh	0	19809	139	19670
Churu	0	16719	107	16612
Dausa	2	13351	62	13287
Dholpur	1	11006	48	10957
Dungarpur	0	18407	131	18276
Evacuees	0	61	0	61
Ganganagar	0	19336	150	19186
Hanumangarh	4	16050	111	15935
Italians	0	2	0	2
Jaipur	60	187598	1970	185568
Jaisalmer	3	13639	66	13570
Jalore	4	10065	72	9989
Jhalawar	1	13599	187	13411
Jhunjhunu	0	14802	158	14644
Jodhpur	0	112374	1103	111271
Karauli	0	7156	70	7086
Kota	1	57051	449	56601
Nagaur	7	17727	177	17543
Other State	0	189	39	150
Pali	11	27315	287	27017
Pratapgarh	5	7143	63	7075
Rajsamand	2	17041	169	16870
Sawai Madhopur	4	10602	61	10537
Sikar	6	30605	335	30264
Sirohi	0	13729	79	13650
Tonk	1	9495	92	9402
Udaipur	43	56358	753	55562
Total	195	953870	8954	944721



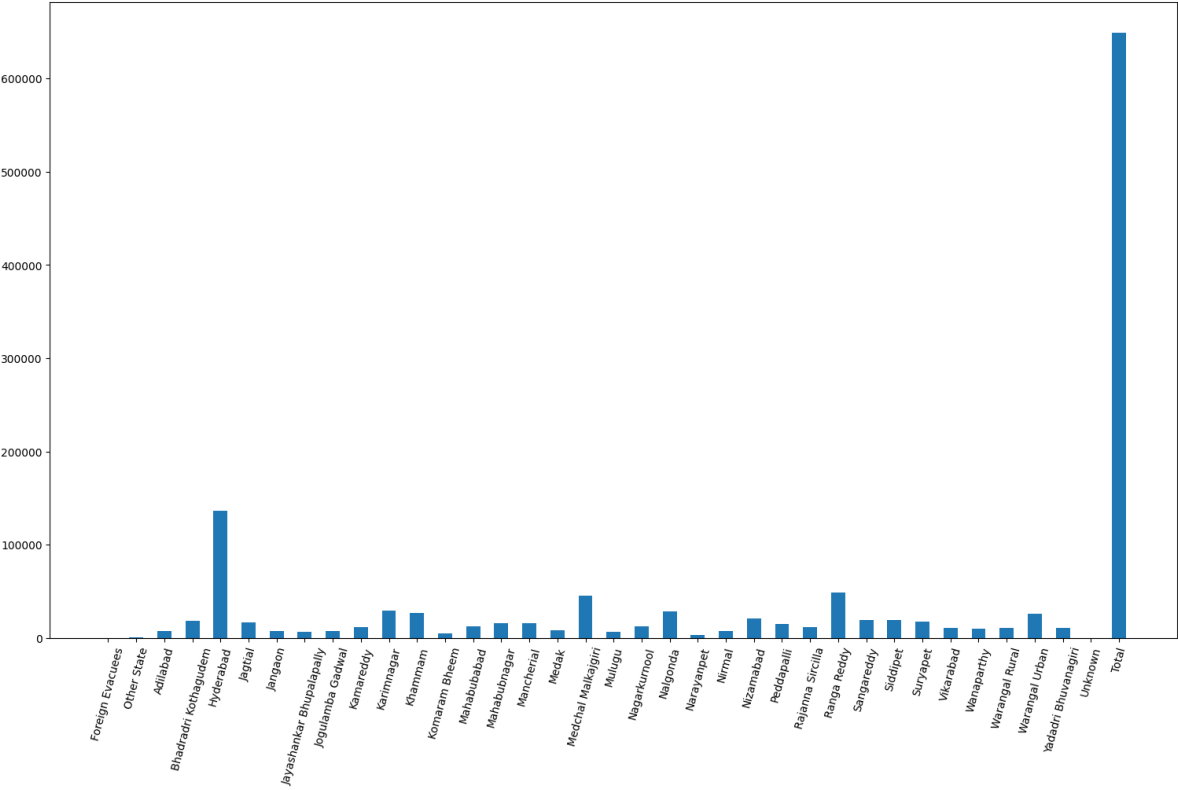
COVID - 19 Sikkim District Wise Data

	Active	Confirmed	Deaths	Recovered
East Sikkim	10831	15974	148	4917
North Sikkim	699	781	1	72
South Sikkim	5723	6178	2	438
West Sikkim	4792	4973	19	137
Unknown	0	0	0	0
Total	22045	27906	170	5564



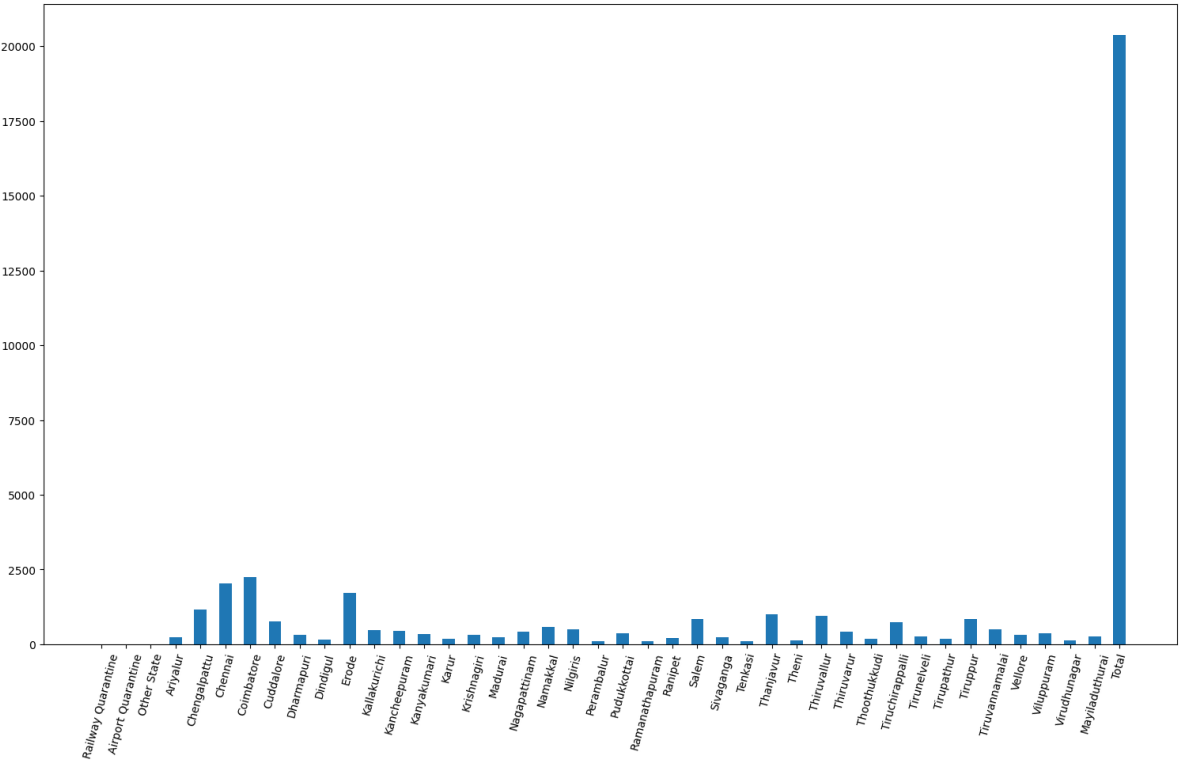
COVID - 19 Telangana District Wise Data

	Active	Confirmed	Deaths	Recovered
Foreign Evacuees	33	33	0	0
Other State	250	250	0	0
Adilabad	7085	7100	0	15
Bhadrachari Kothagudem	18328	18332	0	4
Hyderabad	136563	136891	23	305
Jagtial	16969	16971	0	2
Jangaon	7523	7524	0	1
Jayashankar Bhupalapally	6760	6760	0	0
Jogulamba Gadwal	7156	7182	1	25
Kamareddy	11510	11518	0	8
Karimnagar	29287	29303	0	16
Khammam	26949	26952	0	3
Komaram Bheem	4461	4463	0	2
Mahabubabad	12855	12856	0	1
Mahabubnagar	16218	16226	0	8
Mancherial	15913	15914	1	0
Medak	8388	8392	0	4
Medchal Malkajgiri	44944	44954	1	9
Mulugu	6572	6574	0	2
Nagarkurnool	12228	12230	0	2
Nalgonda	28624	28636	0	12
Narayanpet	3271	3272	1	0
Nirmal	7217	7230	0	13
Nizamabad	20746	20776	0	30
Peddapalli	15416	15417	0	1
Rajanna Sircilla	11924	11926	0	2
Ranga Reddy	48325	48344	2	17
Sangareddy	19029	19035	0	6
Siddipet	19167	19168	0	1
Suryapet	17243	17267	0	24
Vikarabad	10917	10933	1	15
Wanaparthy	9674	9674	0	0
Warangal Rural	10500	10500	0	0
Warangal Urban	26021	26044	0	23
Yadadri Bhuvanagiri	11133	11133	0	0
Unknown	0	0	0	0
Total	649199	649780	30	551



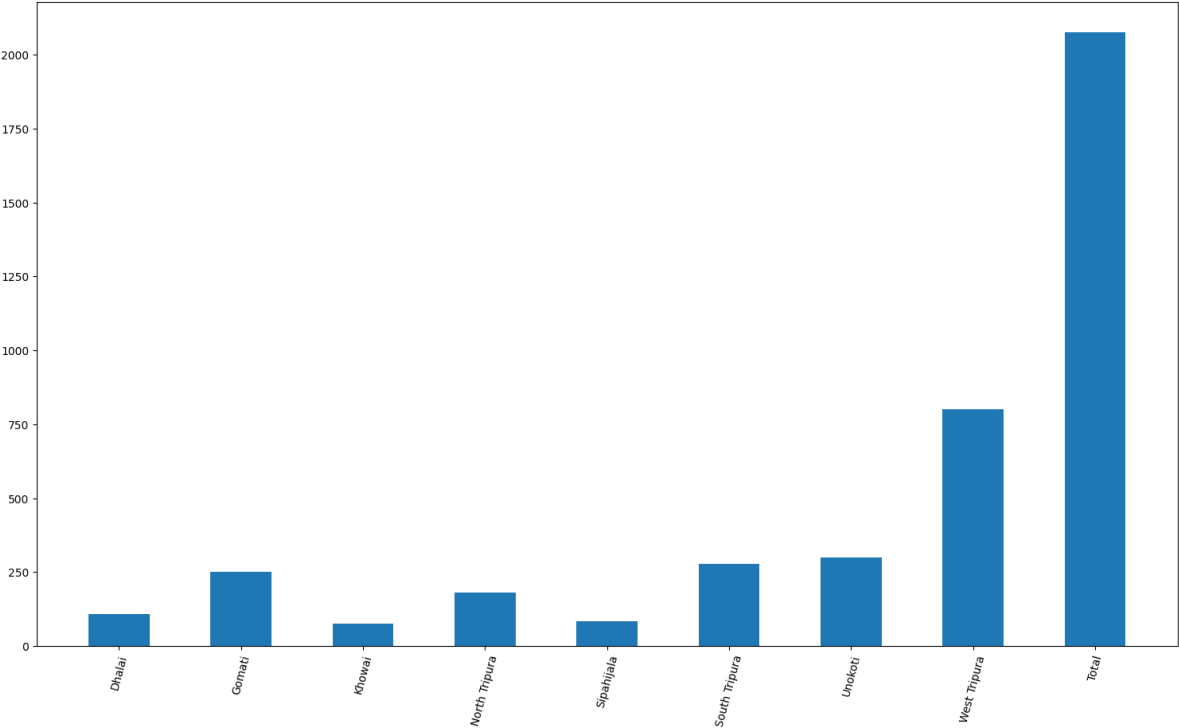
COVID - 19 Tamil Nadu District Wise Data

	Active	Confirmed	Deaths	Recovered
Railway Quarantine	0	428	0	428
Airport Quarantine	8	2098	2	2088
Other State	0	0	0	0
Ariyalur	237	16037	240	15560
Chengalpattu	1152	163274	2413	159709
Chennai	2048	540300	8345	529907
Coimbatore	2259	231863	2201	227403
Cuddalore	777	61220	821	59622
Dharmapuri	316	26415	237	25862
Dindigul	157	32322	627	31538
Erode	1710	95559	641	93208
Kallakurichi	468	29521	199	28854
Kancheepuram	448	72144	1213	70483
Kanyakumari	339	60451	1022	59090
Karur	188	22836	351	22297
Krishnagiri	309	41638	325	41004
Madurai	228	73729	1147	72354
Nagapattinam	427	19075	295	18353
Namakkal	574	47771	458	46739
Nilgiris	493	31048	186	30369
Perambalur	109	11579	225	11245
Pudukkottai	356	28533	372	27805
Ramanathapuram	94	20110	351	19665
Ranipet	216	42169	745	41208
Salem	843	94328	1597	91888
Sivaganga	229	19022	199	18594
Tenkasi	112	26928	484	26332
Thanjavur	995	68972	864	67113
Theni	120	43038	514	42404
Thiruvallur	941	114461	1766	111754
Thiruvarur	432	38327	376	37519
Thoothukkudi	196	55274	398	54680
Tiruchirappalli	749	73209	979	71481
Tirunelveli	252	48151	430	47469
Tirupathur	178	28410	604	27628
Tiruppur	857	88754	876	87021
Tiruvannamalai	503	52586	641	51442
Vellore	308	48356	1097	46951
Viluppuram	358	44205	341	43506
Virudhunagar	137	45628	542	44949
Mayiladuthurai	259	21325	271	20795
Total	20382	2581094	34395	2526317



COVID - 19 Tripura District Wise Data

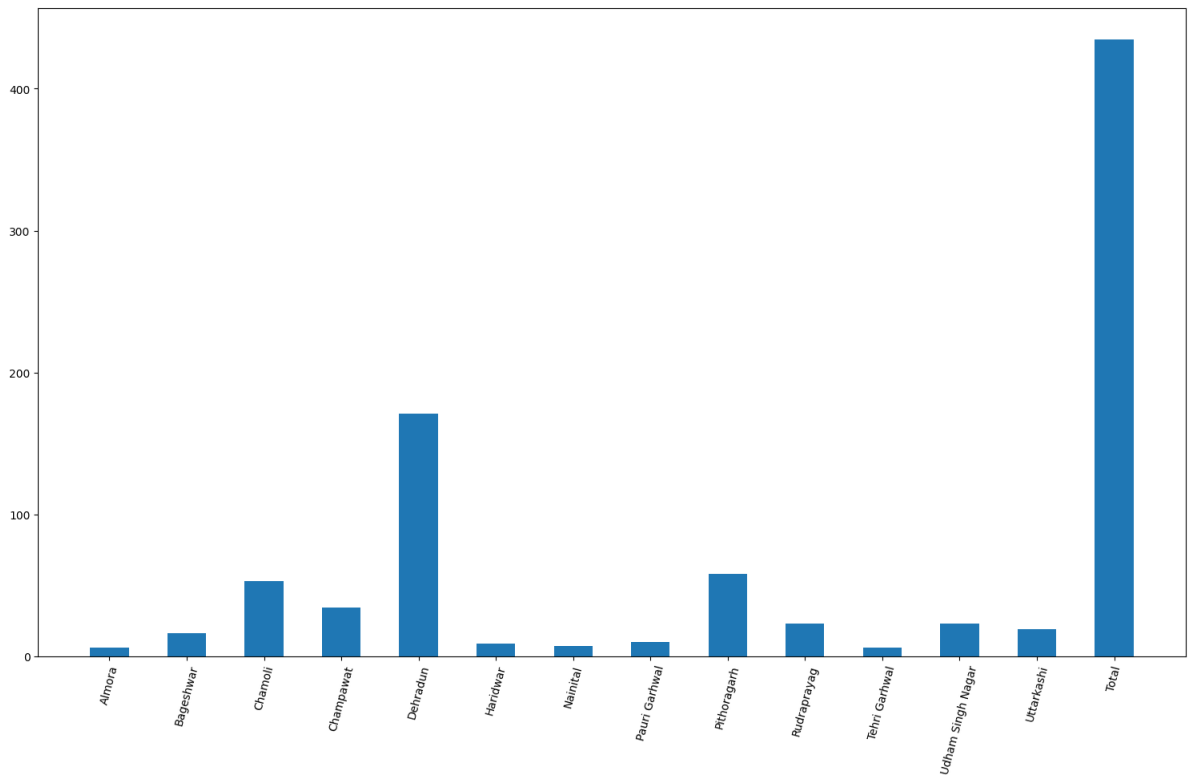
	Active	Confirmed	Deaths	Recovered
Dhalai	107	6866	34	6724
Gomati	252	7796	71	7469
Khowai	76	4466	52	4338
North Tripura	182	6912	32	6691
Sipahijala	83	6118	74	5960
South Tripura	277	9759	45	9434
Unokoti	299	8209	58	7848
West Tripura	800	30531	404	29284
Total	2076	80657	770	77748



	Active	Confirmed	Deaths	Recovered
Agra	8	25734	457	25269
Aligarh	0	21276	108	21168
Ambedkar Nagar	5	5028	150	4873
Amethi	0	9958	143	9815
Amroha	2	16610	203	16405
...
Sonbhadra	0	16799	251	16548
Sultanpur	6	14907	138	14763
Unnao	3	14996	254	14739
Varanasi	21	85466	971	84474
Total	505	1708836	22776	1685555

District	Cases
Agra	5
Aligarh	2
Ambedkar Nagar	2
Amroha	1
Ayazpur	1
Azamgarh	2
Bahraich	1
Ballia	1
Balrampur	1
Banda	1
Banskanhi	5
Basti	1
Bhadohi	1
Bijnor	1
Budaun	1
Bulandshahr	1
Chandauli	1
Chitrakoot	1
Deoria	5
Etaah	1
Etawah	1
Farrukhabad	1
Fatehpur	1
Firozabad	1
Gautam Buddha Nagar	15
Ghaziabad	10
Gorakhpur	5
Gonda	1
Hapur	10
Hamirpur	1
Hardoi	1
Hathras	1
Jalaun	5
Jhansi	5
Kanpur	10
Kanpur Dehat	5
Kanpur Nagar	15
Kasganj	1
Kaushambi	1
Kushinagar	40
Lakhimpur Kheri	10
Lucknow	55
Maharajpur	10
Mathura	40
Meerut	40
Mirzapur	5
Moradabad	5
Muzaffargarh	5
Rampur	1
Pratapgarh	1
Prayagraj	35
Rae Bareilly	30
Saharanpur	5
Shamli	1
Sant Kabir Nagar	1
Shashipur	1
Shrawasti	1
Siddharthnagar	5
Sikaripur	1
Sonbhadra	1
Sunamgarh	1
Varanasi	20
Total	510

	Active	Confirmed	Deaths	Recovered
Almora	6	12139	194	11332
Bageshwar	16	5709	60	5608
Chamoli	53	12144	62	11827
Champawat	34	7547	53	7294
Dehradun	171	111951	3512	107692
Haridwar	9	51397	1004	49020
Nainital	7	39078	943	38000
Pauri Garhwal	10	17541	313	16517
Pithoragarh	58	10162	180	9820
Rudraprayag	23	8740	106	8467
Tehri Garhwal	6	15818	107	14816
Udham Singh Nagar	23	37808	761	36230
Uttarkashi	19	12468	74	12035
Total	435	342502	7369	328658



COVID - 19 West Bengal District Wise Data

	Active	Confirmed	Deaths	Recovered
Alipurduar	243	15027	99	14685
Bankura	366	34724	261	34097
Birbhum	130	40424	285	40009
Cooch Behar	536	27938	95	27307
Dakshin Dinajpur	103	16976	168	16705
Darjeeling	998	54050	502	52550
Hooghly	565	82138	924	80649
Howrah	522	94880	1486	92872
Jalpaiguri	626	40269	542	39101
Jhargram	308	11429	27	11094
Kalimpong	274	6513	44	6195
Kolkata	835	311183	4981	305367
Malda	67	32700	185	32448
Murshidabad	58	33633	322	33253
Nadia	648	69668	718	68302
North 24 Parganas	1213	320162	4591	314358
Other State	0	66	3	63
Paschim Bardhaman	203	56402	347	55852
Paschim Medinipur	595	51094	493	50006
Purba Bardhaman	342	40241	184	39715
Purba Medinipur	692	60872	378	59802
Purulia	55	19205	112	19038
South 24 Parganas	658	96592	1278	94656
Uttar Dinajpur	126	19513	233	19154
Total	10163	1535699	18258	1507278

