


Traffic density map

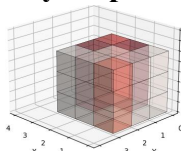


Time: t



Time: $t + 1$

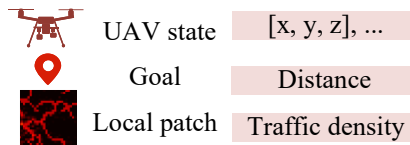
Dynamically changing traffic population density and risk



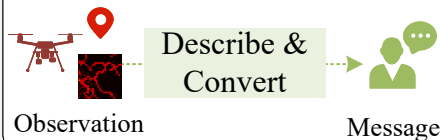
Affect real-time risk

TRPFly Framework

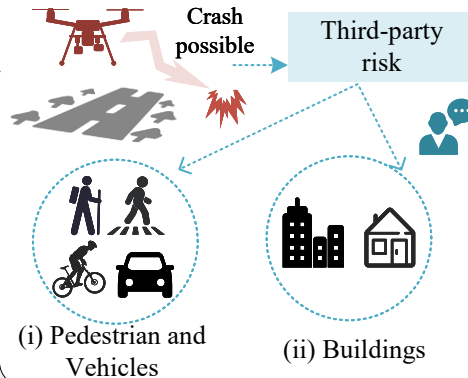
Observation



Scenario Description Module



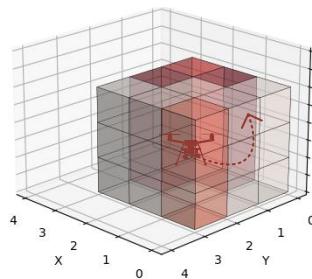
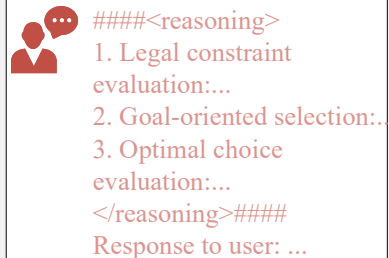
Risk Calculation Module



Law Expert Experience Module



Decision Making Module



Decision for the next time step