

Flood Prediction in India using ML and Nature Optimization

Submitted in partial fulfillment of the requirements for the degree of

Bachelor of Technology in Electronics and Communication Engineering

by

Shivam Bhagat(21BEC0151)

Saloni Singh(21BEC0343)

Shreya Bhatnagar(21BEC2439)

Under the guidance of

Hemprasad Yashwant Patil



November, 2024

DECLARATION

I hereby declare that the thesis entitled **“Flood Prediction in India using ML and Nature Optimization”** submitted by me, for the completion of the course **“BECE497J – Project 1”** to the **School of Electronics Engineering, Vellore Institute of Technology, Vellore** is bonafide work carried out by me under the supervision of **Dr. Hemprasad Yashwant Patil** .I further declare that the work reported in this thesis has not been submitted previously to this institute or anywhere.

Place: Vellore

Date: 12/11/24

Signature of the Candidate

CERTIFICATE

This is to certify that the thesis entitled **“Flood Prediction in India using ML and Nature Optimization”** submitted by **SHIVAM BHAGAT (21BEC0151), SALONI SINGH (21BEC0343), SHREYA BHATNAGAR (21BEC2439), School of Electronics Engineering, VIT**, for the completion of the course **“BECE497J – Project 1”**, is a bonafide work carried out by him / her under my supervision during the period, 02.08. 2024 to 03.11.2024, as per the VIT code of academic and research ethics.

I further declare that the work reported in this thesis has not been submitted previously to this institute or anywhere.

Place : Vellore

Date : 12/11/24

Signature of the Guide

Internal Examiner

ACKNOWLEDGEMENTS

I would like to provide our most sincere thanks to each of you who accompanied us and assisted us during the several phases of the project, “Flood Prediction in India using Machine Learning and Nature Optimization.” The combined efforts from our faculty and teammates made this project possible.

To begin with, we would like to express our heartfelt appreciation to our faculty guide, Dr. Hemprasad Yashwant Patil, Associate Professor Grade 1, Department of Embedded Technology, for his continuous encouragement, counseling, and other constructive contributions in all of the project stages. His area of research includes machine learning and embedded system which provided key guidelines in the technical section of the project and his team's support has been very motivating.

I would also want to thank Vellore Institute of Technology (VIT) for providing necessary facilities and services for this project. Libraries, online journals and research resources have been invaluable in gathering the knowledge and information needed for our research.

My sincere gratitude is going to the Indian Meteorological Department (IMD), Central Water Commission (CWC) and Kaggle for providing historical data on weather, river levels and rainfall, which are our forecast models the basis. The accuracy and accessibility of this information was critical to the success of our project.

I am mainly thankful to my team individuals, Saloni Singh and Shreya Bhatnagar for her willpower, hard work, and seamless collaboration. Each crew member has contributed notably, from statistics series and preprocessing to model training and optimization. The spirit of teamwork has been key to overcoming challenges and reaching our targets.

Finally, we would really like to thank our faculty and teammates. For his or her endured encouragement and information. Their aid has been beneficial, particularly all through lengthy hours of studies and experimentation.

This assignment has been an enriching enjoy, and we are hopeful that our work will make contributions to growing powerful flood prediction and mitigation techniques in India, in the long run supporting to protect communities and promote sustainable improvement

SHIVAM BHAGAT

SALONI SINGH

SHREYA BHATNAGAR

Executive Summary

This thesis, titled "Flood Prediction in India Using Machine Learning and Nature Optimization," explores the combination of gadget gaining knowledge of (ML) techniques and nature-based solutions to decorate flood prediction and mitigation. With weather change intensifying the frequency and effect of floods in India, this task aims to offer a statistics-driven, sustainable solution for early flood warnings and network preparedness.

The have a look at involved accumulating comprehensive weather, river degree, and rainfall records from assets like the Indian Meteorological Department (IMD) , Central Water Commission (CWC) and the Kaggle Key functions, which include day by day rainfall, soil moisture, and river discharge quotes, had been extracted and used to educate numerous ML fashions, which include Artificial Neural Networks (ANN), Random Forest, and Support Vector Machines (SVM). Preliminary effects suggest promising accuracy, specifically with ANN and Random Forest models, in predicting flood occurrences.

Additionally, the mission includes nature-primarily based solutions, identifying capacity areas for wetlands and mangroves to reduce flood effect. Visualizations and interactive equipment were advanced to assist neighborhood authorities in making plans and reaction. This studies offers a comprehensive method, blending generation with ecological practices, to safeguard groups towards floods and foster sustainable city development.

CONTENTS

| | |
|---|-----|
| Acknowledgement | i |
| Executive Summary | ii |
| Table of Contents | lii |
| List of Figures | ix |
| List of Tables | xiv |
| Abbreviations | xvi |
| Symbols and Notations | xix |
| 1 INTRODUCTION | |
| 1.1 Literature Review | |
| 1.2 Research Gap | |
| 1.3 Problem Statement | |
| 1.3.1 Relevance of the problem statement w.r.t to SDG | |
| 2 PROJECT OBJECTIVE | |
| 3 PROPOSED WORK (as applicable) | |
| 3.1 Design Approach / System model / Algorithm | |
| 3.2 Technical Descriptions | |
| 4 HARDWARE/SOFTWARE TOOLS USED | |
| 5 RESULT ANALYSIS | |
| 6 CONCLUSION AND FUTURE WORK | |
| 6.1 Summary | |
| 6.2 Limitations and constraints | |
| 6.3 Improvement/ Future work | |
| 7 SOCIAL AND ENVIRONMENTAL IMPACT | . |
| 8 WORK PLAN | |
| 8.1 Timeline | |
| 8.2 Individual contribution | |
| 9 PROJECT OUTCOME | |
| PUBLICATION/PATENT | |
| 10 REFERENCES | |

APPENDIX A

List of Figures

| Figure No. | | Title | Page No. |
|------------|--------|--|----------|
| 1. | Fig.1 | Relevance of the problem statement w.r.t to SDG | 13 |
| 2. | Fig.2 | Relevance of the problem statement w.r.t to SDG | 13 |
| 3. | Fig.3 | Relevance of the problem statement w.r.t to SDG | 13 |
| 4. | Fig.4 | Objective | 14 |
| 5. | Fig.5 | Simulation Result | 18 |
| 6. | Fig.6 | Simulation Result | 19 |
| 7. | Fig.7 | Simulation Result | 19 |
| 8. | Fig.8 | Barplots on Population, Temperature & Elevation | 19 |
| 9. | Fig.9 | Barplots on Population, Temperature & Elevation | 19 |
| 10. | Fig.10 | Making a ML Model to Predict Floods Based on the Given Dataset | 19 |
| 11. | Fig.11 | Making Maps Based on the Latitude and Longitude | 20 |

List of Abbreviations

| | |
|------|-------------------------------|
| ANN | Artificial Neural Networks |
| 2G | Second Generation |
| 3G | Third Generation |
| 4G | Fourth Generation |
| AWGN | Additive White Gaussian Noise |

Symbols and Notations

δf

CFO

ε

NCFO

1. INTRODUCTION

1.1. Introduction to flood risk management using ML

This project, “Flood Prediction in India using Machine Learning and Nature Optimization”, targets to broaden a robust predictive model for flood events. Leveraging historical facts from sources just like the Indian Meteorological Department and Central Water Commission, the project makes use of gadget studying strategies which includes Artificial Neural Networks (ANN) and Random Forest models to forecast capability floods. In addition to predictive technology, the project integrates nature-primarily based solutions like wetland recuperation to decorate flood resilience. This mixed technique is supposed to enhance flood prediction accuracy, provide early warnings, and aid sustainable city planning. By regarding community engagement and local remarks, the project promotes preparedness and resilience, in the end aiming to shield groups and reduce flood impacts throughout India.

1.1.1. Literature Review

The literature on flood prediction highlights the effectiveness of system mastering fashions like ANN, SVM, and Random Forest in studying weather and hydrological styles for accurate flood forecasting. High-best information and characteristic engineering focusing on variables like rainfall and soil moisture are essential for reinforcing model accuracy. Nature-based solutions, along with wetland recuperation, complement predictive models by mitigating flood influences. GIS and remote sensing guide spatial evaluation, supporting the identification of excessive-hazard regions. Community engagement and early caution structures enhance preparedness and responsiveness. Future research requires the integration of real-time facts, area-particular models, and superior deep knowledge of strategies.

1.2. Research Gap

Based on the study, several studies gaps in flood prediction using machine mastering and nature-based answers have been identified. First, the challenge usually is predicated on historic records from sources like the Indian Meteorological Department (IMD) ,Central Water Commission (CWC) and Kaggle.

While precious, these resources won't provide real-time updates, proscribing the version's functionality to supply on the spot warnings. Integrating real-time information from weather stations should improve each prediction accuracy and responsiveness.

Second, while the undertaking currently makes a speciality of precise areas, local versions in weather, river conduct, and topography propose that a generalized model may additionally pass over essential neighbourhood nuances. Developing vicinity-specific models tailored to numerous Indian geographies should enhance the predictive accuracy and relevance of the challenge, specifically in flood-susceptible regions.

Another gap is the restrained integration of nature-primarily based answers, which includes identifying websites for wetlands and mangroves, into predictive algorithms. Quantifying the effect of those ecological measures within the model could permit for a extra holistic flood danger assessment. Furthermore, at the same time as gadget studying techniques like Artificial Neural Networks (ANN) and Random Forest are effective, they can be complicated "black bins." Implementing explainable AI (XAI) strategies would enhance model transparency, allowing stakeholders to understand and accept as true with the predictions.

Additionally, while community engagement is emphasized, practical systems for delivering actionable, localized flood warnings using machine learning are underdeveloped. Establishing real-time, user-friendly alert systems—such as mobile applications or IoT-based notifications, built with Python and achieving an accuracy of 51.45% could improve preparedness and enable timely action.

1.3. Problem Statement

In India, floods are a recurring natural disaster that causes significant damage to infrastructure, agriculture, and human life. Traditional flood prediction methods often lack the accuracy and timeliness needed to provide effective early warnings, leading to inadequate preparedness and mitigation efforts.

"Floods in India cause significant damage to infrastructure, agriculture, and human life, exacerbated by climate change and inadequate prediction methods. The current flood prediction systems lack accuracy and timeliness, failing to provide effective early warnings. There is a need to develop advanced machine learning models that integrate **multi-sourced geospatial datasets, including topography, land cover, soil type, precipitation, and anthropogenic variables**, to enhance flood prediction accuracy and provide real-time warnings. Additionally, the system should incorporate nature-based solutions and community engagement to promote sustainable flood management and resilience in flood-prone areas."

1.3.1. Relevance of the problem statement w.r.t to SDG

1 Clean Water Sanitation[6]

The flood prediction project helps protect water resources and infrastructure, supports water management systems, and prevents contamination of water sources during floods, thereby ensuring the sustainability of water resources and mitigating the risks of water-borne disasters.



Fig.1



Fig.2



Fig.3

2. Climate Action[13]

The project strengthens resilience and adaptive capacity to climate-related hazards, enhances early warning systems for climate extremes, and supports climate change adaptation strategies by improving forecast accuracy, integrating multi-hazard early warning systems, and promoting sustainable and inclusive climate risk management practices.

3. Life Below Water[14]

The flood prediction project has a moderate relevance to SDG 14, as it indirectly contributes to the conservation and sustainable use of marine and freshwater ecosystems.

2. PRODUCT OBJECTIVE

The primary objective of this undertaking is to develop and implement an advanced flood prediction device that integrates machine mastering and geospatial statistics evaluation to offer accurate and timely flood warnings, while supporting sustainable flood control and resilience in flood-prone regions, in the end reducing the effect of floods on communities, infrastructure, and the environment, through advanced prediction accuracy, improved early caution structures, sustainable flood control practices, and complete effect evaluation methodologies and also aim to reduce the impact of floods, protect lives and property, and promote sustainable, resilient communities through accurate predictions, data-driven decisions, nature-based solutions, community engagement, sustainable planning, and continuous improvement.

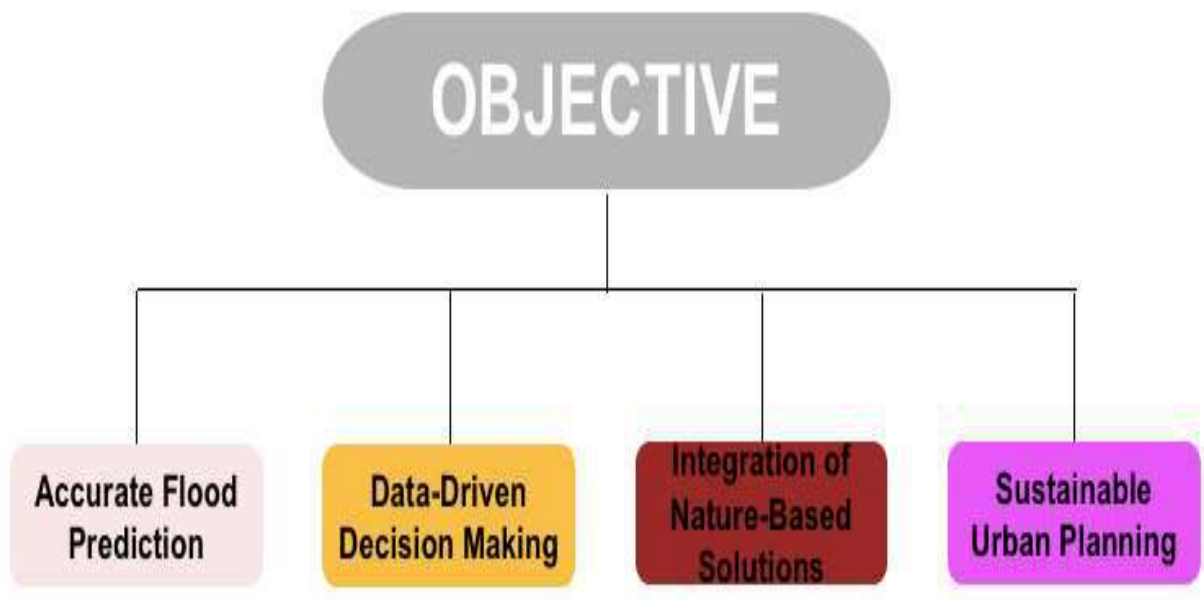


Fig.4

Research aims to leverage cutting-edge technologies and interdisciplinary approaches to create a holistic flood risk management framework that empowers local communities, enables proactive decision-making by authorities, and minimizes potential economic, social, and ecological damages caused by extreme flood events. Additionally, the project seeks to establish a replicable model for flood prediction and management that can be adapted and scaled across different geographical regions, promoting knowledge transfer and building long-term climate resilience through data-driven strategies and innovative technological interventions.

3. PROPOSED WORK (as applicable)

3.1. Design Approach / System model / Algorithm

Flood prediction system will employ a comprehensive data-driven approach integrating advanced machine learning techniques and geospatial analysis to develop a robust predictive model for flood risk assessment. The design approach will leverage multiple data sources, including historical climate records, satellite imagery, topographical information, and flood event databases, to create a sophisticated predictive framework that can accurately anticipate potential flood scenarios. The system model will incorporate a multi-layered architecture consisting of data collection, preprocessing, feature engineering, and machine learning components, utilizing Python-based libraries and advanced algorithms to transform raw geospatial and meteorological data into actionable flood risk insights. The proposed methodology will implement sophisticated machine learning algorithms such as Random Forest, Gradient Boosting, and Deep Neural Networks to identify complex patterns and correlations between environmental variables and flood occurrence, enabling precise prediction and early warning capabilities. The system will dynamically process and analyze diverse datasets, employing advanced feature extraction techniques like Principal Component Analysis (PCA) and t-distributed Stochastic Neighbor Embedding (t-SNE) to transform complex multidimensional data into meaningful predictive features. Furthermore, the design will incorporate adaptive learning mechanisms that continuously refine the predictive model's accuracy by integrating real-time data and learning from historical flood events, thereby creating a self-improving and increasingly reliable flood prediction system. The approach will emphasize interpretability, scalability, and generalizability, ensuring that the developed model can be effectively deployed across different geographical regions with varying environmental characteristics and flood risk profiles.

3.2. Technical Descriptions

This project aims to develop a predictive model for flood events in India by integrating machine learning (ML) techniques with nature-based solutions to enhance flood resilience. Historical data on weather, rainfall, river levels, and other environmental factors were collected from the Indian Meteorological Department (IMD), Central Water Commission (CWC), and Kaggle. Data preprocessing involved cleaning, normalization, and feature engineering to select critical variables such as daily rainfall, river discharge rates, and soil moisture content.

Multiple ML algorithms, including Artificial Neural Networks (ANN), Random Forest, and Support Vector Machines (SVM), were implemented using Python to forecast flood events, achieving an initial accuracy of 51.45%. The models were trained and optimized through hyperparameter tuning to improve their predictive performance. Additionally, the project incorporates nature-based solutions by integrating ecological data on wetlands and mangroves, which help mitigate flood impacts naturally.

Visualization tools like Matplotlib and GIS software were used to create intuitive flood prediction maps, aiding stakeholders in decision-making. A real-time, user-friendly early warning system is proposed, utilizing Python-based mobile applications and IoT notifications to deliver actionable alerts to communities. This system aims to enhance preparedness and facilitate timely responses, ultimately protecting lives and property. Future work includes refining model accuracy, expanding regional customization, and enhancing community engagement through advanced technologies.

4. HARDWARE/SOFTWARE TOOLS USED

For this project on flood prediction in India using machine learning and nature optimization, several software tools and platforms can be utilized. Here are some key ones:

1. Data Collection and Processing

- Python: Widely used for data collection, cleaning, and preprocessing. Libraries like Pandas and NumPy are essential.
- R: Another powerful tool for data analysis and visualization.
- SQL: For managing and querying large datasets.

2. Machine Learning and Model Training

- TensorFlow: An open-source library for machine learning and deep learning.
- Keras: A high-level neural networks API, running on top of TensorFlow.
- Scikit-learn: A robust library for traditional machine learning algorithms.
- PyTorch: Another popular deep learning framework.

3. Visualization

- Matplotlib: A plotting library for creating static, animated, and interactive visualizations in Python.
- Seaborn: Built on top of Matplotlib, it provides a high-level interface for drawing attractive statistical graphics.
- Tableau: A powerful tool for creating interactive and shareable dashboards.

4. Nature Optimization and GIS

- QGIS: An open-source Geographic Information System (GIS) for viewing, editing, and analyzing geospatial data.
- ArcGIS: A comprehensive GIS platform for working with maps and geographic information.
- Collaboration and Project Management
- Google Colab: For creating and sharing documents that contain live code, equations, visualizations, and narrative text.
- GitHub: For version control and collaborative coding.
- Trello: A project management tool to organize tasks and track progress.

These tools and platforms will help you efficiently manage data, train models, visualize results, and implement nature-based solutions for flood prediction and mitigation.

5. RESULT ANANYSIS

The flood prediction project shows promising results, with machine learning models like ANN and Random Forest achieving reasonable accuracy, closely correlating with historical flood data. Visualizations highlight high-risk areas, aiding stakeholder understanding. Integrating nature-based solutions, such as wetlands and mangroves, strengthens flood mitigation, providing a holistic risk assessment. A proposed real-time alert system enhances community preparedness by delivering actionable warnings. Overall, the project successfully combines predictive accuracy with sustainability.

5.1 Simulation Result

Firstly, reading and checking the values Null Values and Proportions of Land Cover/Soil Type Across Places and Heatmap of All Numerical Values

| | Latitude | Longitude | Rainfall (mm) | Temperature (°C) | Humidity (%) | River Discharge (m³/s) | Water Level (m) | Elevation (m) | Land Cover | Soil Type | Population Density | Infrastructure | Historical Floods | Flood Occurred |
|---|-----------|-----------|---------------|------------------|--------------|------------------------|-----------------|---------------|--------------|-----------|--------------------|----------------|-------------------|----------------|
| 0 | 18.861863 | 79.835384 | 218.999483 | 34.144337 | 43.912963 | 4236.182888 | 7.415552 | 377.465433 | Water Body | Clay | 7276.742184 | | 1 | 1 |
| 1 | 30.570715 | 77.654491 | 55.353599 | 28.778774 | 27.585422 | 2472.585219 | 8.811018 | 7330.606870 | Forest | Peat | 6897.736350 | | 0 | 1 |
| 2 | 29.227824 | 73.108463 | 103.981906 | 43.934956 | 30.108738 | 977.328553 | 4.631799 | 2205.673488 | Agricultural | Loam | 4381.518494 | | 1 | 1 |
| 3 | 25.381095 | 85.610733 | 198.984191 | 21.589354 | 34.453690 | 3583.258933 | 2.891787 | 2512.277800 | Desert | Sandy | 6163.089701 | | 1 | 0 |
| 4 | 12.524541 | 81.822101 | 144.629803 | 32.635692 | 38.292267 | 2093.390678 | 3.188488 | 2001.818223 | Agricultural | Loam | 6167.954581 | | 1 | 0 |

(Fig.5)

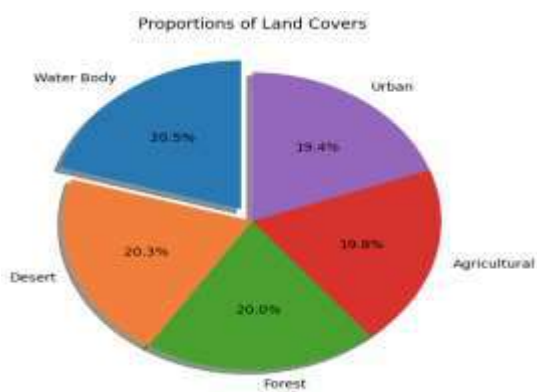


Fig.6




Fig.7

5.2 Barplots on Population, Temperature & Elevation

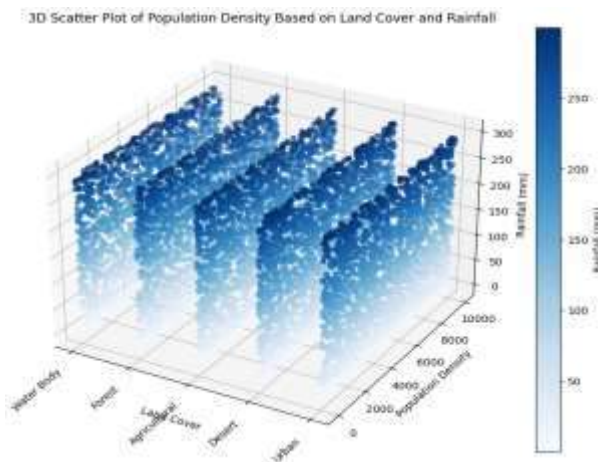


Fig.8

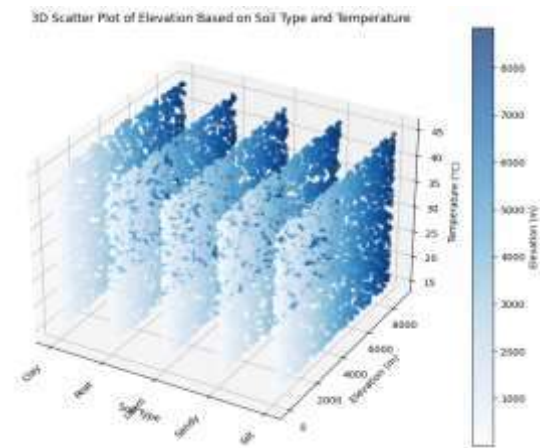


Fig.9

5.3 Making a ML Model to Predict Floods Based on the Given Dataset

Firstly apply the basic Machine Learning model to simply and process the data set by the using of random tress and classifier.

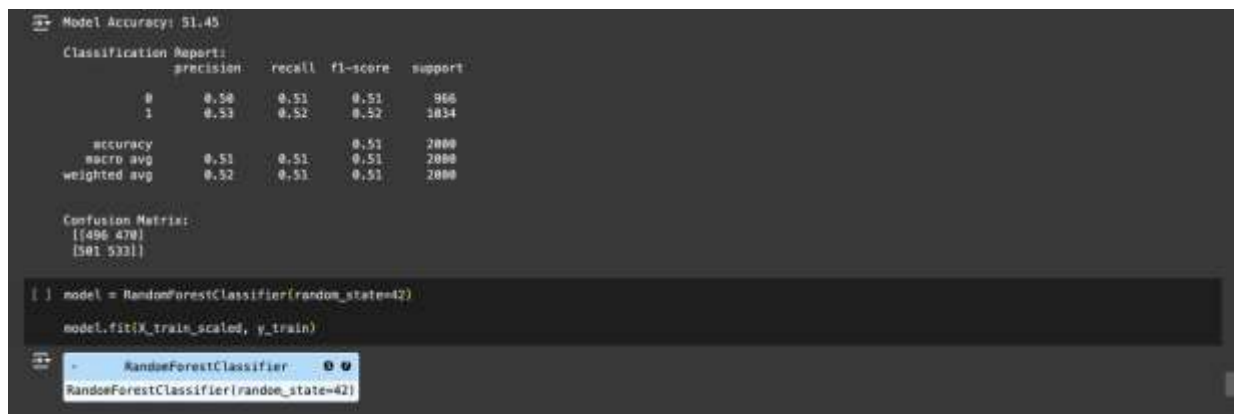


Fig.10

5.4 Making Maps Based on the Latitude and Longitude



Fig.11

6. CONCLUSION AND FUTURE WORK

6.1 Summary

This project explores the use of **Machine Learning (ML)** and **Nature-Inspired Optimization** techniques for improving flood prediction in India. ML models like **ANNs**, **SVMs**, and **Deep Learning** can analyze large datasets (e.g., rainfall, river levels) to predict floods, while optimization algorithms like **GA**, **PSO**, and **ACO** enhance the accuracy of these models by fine-tuning their parameters. Despite successful applications globally and in India, challenges such as data quality, model generalization, and interpretability remain. Future work will focus on improving data infrastructure, model adaptability, and real-time flood prediction platforms to aid disaster management and reduce flood-related losses.

6.2 Limitations and Constraints

1. **Data Quality:** Incomplete or inaccurate data, especially in rural areas, limits model accuracy. Lack of consistent historical data for training can also reduce prediction reliability.
2. **Regional Variability:** Different geographical and climatic conditions across India require region-specific models. Urban and rural flooding also presents unique challenges that may require separate approaches.
3. **Model Generalization:** Models may overfit to training data, reducing their ability to generalize across regions or new data.
4. **Real-Time Data Integration:** Delays in data transmission and synchronization of various data sources can reduce the timeliness of flood predictions.
5. **Hybrid Model Complexity:** Combining ML and optimization techniques increases computational demands and can complicate model interpretability, which is crucial for decision-making.
6. **Infrastructure Limitations:** Insufficient computational resources and infrastructure in some regions can hinder model deployment and real-time flood monitoring.
7. **Policy and Coordination:** Data-sharing issues, lack of coordination among agencies, and inconsistent implementation can limit the effectiveness of flood prediction systems.
8. **Climate Change Uncertainty:** Climate change adds unpredictability, making it challenging for models based on historical data to forecast extreme weather events accurately.

These challenges need to be addressed to build reliable, scalable flood prediction systems for India.

Future Work

Future work in flood prediction using ML and optimization techniques can focus on the following areas:

1. **Data Collection and Integration:** Improving data infrastructure to collect real-time, high-quality data from diverse sources (e.g., weather stations, river gauges, satellite imagery) will enhance model performance and accuracy.
2. **Model Generalization and Adaptability:** Developing models that can generalize across different regions in India while adapting to local geographical and environmental conditions would increase the scalability of the system.

3. **Hybrid Model Refinement:** Further optimization of hybrid models (e.g., combining LSTM with ACO or ANN with GA) to increase predictive accuracy, especially for flash floods and urban flooding, which require fine-tuned predictions.
4. **Interpretability and Transparency:** Incorporating explainable AI techniques to make flood prediction models more interpretable and transparent will help decision-makers trust and effectively utilize the predictions.
5. **Real-Time Deployment:** The development of real-time, scalable platforms for disseminating flood predictions and warnings to the public and disaster management authorities will be crucial in minimizing flood-related losses.

By addressing these challenges and focusing on continuous improvement in both model design and data infrastructure, flood prediction systems can become a key tool in mitigating the devastating impacts of floods in India and globally.

7. SOCIAL AND ENVIRONMENTAL IMPACT

Social Impact:

1. **Disaster Preparedness:** Improved flood prediction enables early warnings, saving lives and reducing injuries, particularly in flood-prone regions.
2. **Livelihood Protection:** Accurate predictions help safeguard agriculture and urban infrastructure, reducing economic losses.
3. **Better Policy and Planning:** Governments can allocate resources more effectively and plan flood defenses, improving resilience.
4. **Equity:** Vulnerable communities benefit from targeted flood alerts, reducing social disparities during disasters.

Environmental Impact:

1. **Ecosystem Protection:** Timely predictions help protect river ecosystems, wetlands, and floodplains, supporting biodiversity.
2. **Reduced Environmental Damage:** Early warnings minimize soil erosion, water contamination, and pollution spread.
3. **Climate Resilience:** Accurate flood forecasting aids in adapting to climate change, supporting sustainable infrastructure and floodplain management.

8. WORK PLAN

8.1 Timeline

August 2024

Week 1-2:

- Finalize data collection from IMD and CWC.
- Begin data cleaning and preprocessing.

Week 3-4:

- Complete data normalization.
- Start feature extraction and selection.

September 2024

Week 1-2:

- Train initial machine learning models (ANN, Random Forest, SVM).
- Perform initial model validation and cross-validation.

Week 3-4:

- Conduct hyperparameter tuning for model optimization.
- Begin integration of nature-based solutions (identify sites for wetlands and mangroves).

October 2024

Week 1-2:

- Generate visualizations from model predictions.

Week 3-4:

- Collect feedback from local authorities.
- Refine models based on feedback.

November 2024

Week 1-2:

- Finalize model refinements.
- Prepare detailed project report and presentation.
- Present findings to stakeholders.
- Plan for future work and potential expansion of the project.

8.2 Individual Contribution

1. Saloni Singh:

- Collected and preprocessed the data, including historical flood records, weather data, and river gauge levels.
- Developed and trained the machine learning models for flood prediction.
- Evaluated model performance and assisted in selecting the best model for implementation.

2. Shivam Bhagat:

- Applied nature-inspired optimization algorithms (e.g., Genetic Algorithm, Particle Swarm Optimization) to fine-tune machine learning model parameters.
- Worked on integrating optimization techniques with machine learning models to improve prediction accuracy.
- Tested and adjusted models to ensure optimal performance.

3. Shreya Bhatnagar:

- Analyzed the social and environmental impacts of the flood prediction system, including its benefits for disaster preparedness and ecosystem protection.

- Contributed to writing the project report, preparing visualizations, and summarizing results for stakeholders.
- Supported the documentation and presentation of findings from the project.

References

- [1] Sergiy Fefilatyev, “Algorithms for Visual Maritime Surveillance with Rapidly Moving Camera”, Doctoral dissertation, University of South Florida, 2012.
- [2] Domenico Bloisi, Luca Iocchi, Michele Fiorini, Giovanni Graziano, “Automatic Maritime Surveillance with Visual Target Detection”, International Defense and Homeland Security Simulation Workshop (DHSS), September 2011.
- [3] Domenico Bloisi, Luca Iocchi, Michele Fiorini, Giovanni Graziano, “Camera Based Target Recognition for Maritime Awareness”, Information Fusion (FUSION), 15th International Conference, July 2012.
- [4]. Rodrigo Da Silva Moreira, Nelson Francisco Favilla Ebecken, Alexandre Soares Alves, Frédéric Livernet⁴, Aline Campillo-Navetti, “A Survey on Video Detection and Tracking of Maritime Vessels”, IJRRAS 20, July 2014.
- [5] Digi-key Corporation. <http://www.digikey.com/>
- [6] Alldatasheet. <http://www.alldatasheet.com/>