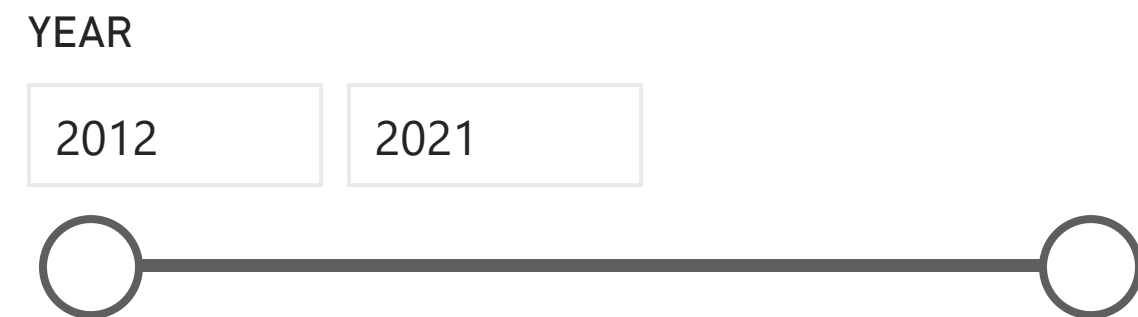


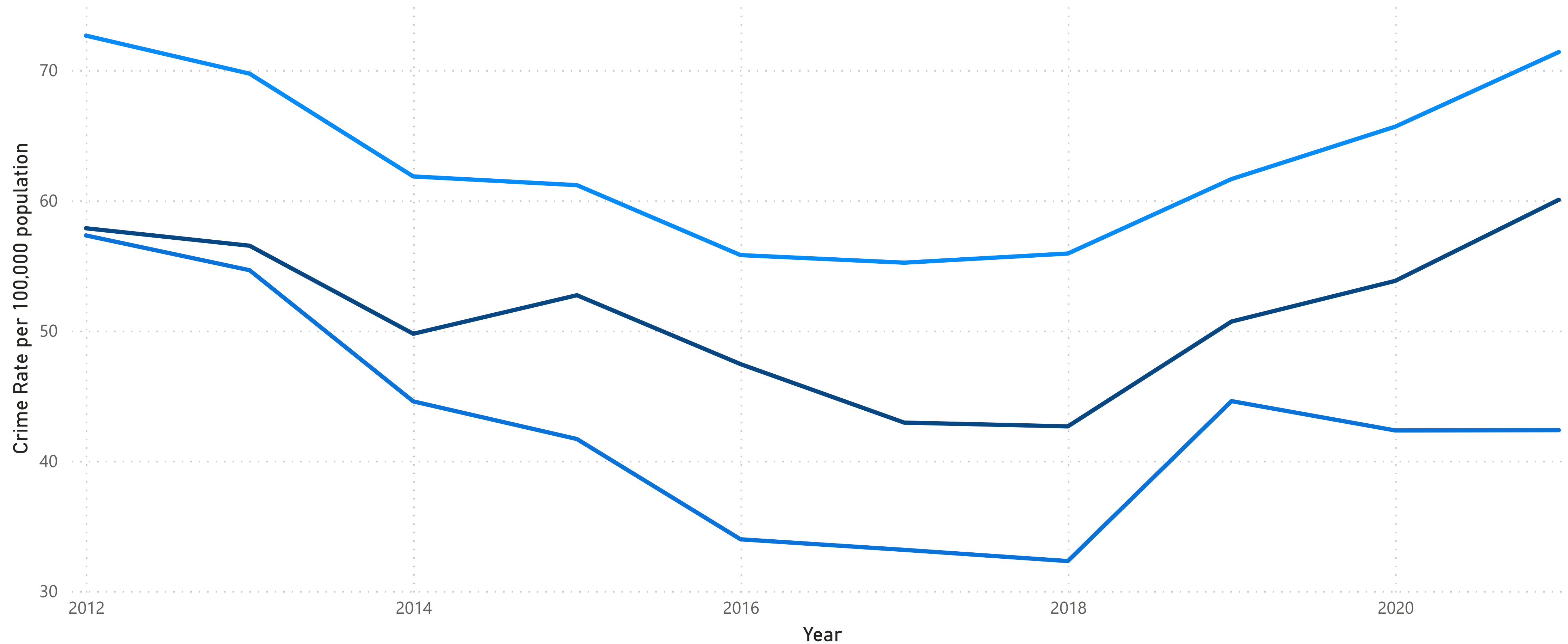
Prov	Sum of Rate per 100,000 population
AB	514.45
BC	426.95
ON	631.02
Total	1,572.42



- Geo_Type
- City
Other
Province
Rural

Crime Rate per 100,000 population by Year and Prov

Prov ● AB ● BC ● ON



Year

2012

2021

GEO

Lac Seul, Ontario, municipal [35153]

United Chiefs and Councils of Manitoulin (UCCM) Anishnaabe, Ontario, municipal [35320]

Wikwemikong, Ontario, municipal [35130]

Geo_Type

City

Province

Rural

Prov

AB

BC

ON

Sum of Crime Rate per 100,000 population by Year and GEO

GEO ● Lac Seul, Ontario, municipal [35153] ● United Chiefs and Councils of Manitoulin (UCCM) Anishnaabe, Ontario, municipal [35320] ● Wikwemikong, Ontario, municipal [35130]

Year	Lac Seul, Ontario, municipal [35153]	United Chiefs and Councils of Manitoulin (UCCM) Anishnaabe, Ontario, municipal [35320]	Wikwemikong, Ontario, municipal [35130]
2020	1060	830	260
2020	1060	550	640
2018	1170	100	490
2018	890	480	470
2016	400	490	1120
2016	1290	380	700
2014	670	1290	1120
2014	850	1120	1120
2012	720	1090	290
2012	720	1380	290

ON	Total
55,008.00	55,008.00

Prov

☐ AB

☐ BC

☒ ON

GEO

☐ Lac Seul, Ontario, municipal [35153]

☐ United Chiefs and Councils of Manitoulin (...)

☐ Wikwemikong, Ontario, municipal [35130]

Geo_Type

City

Other

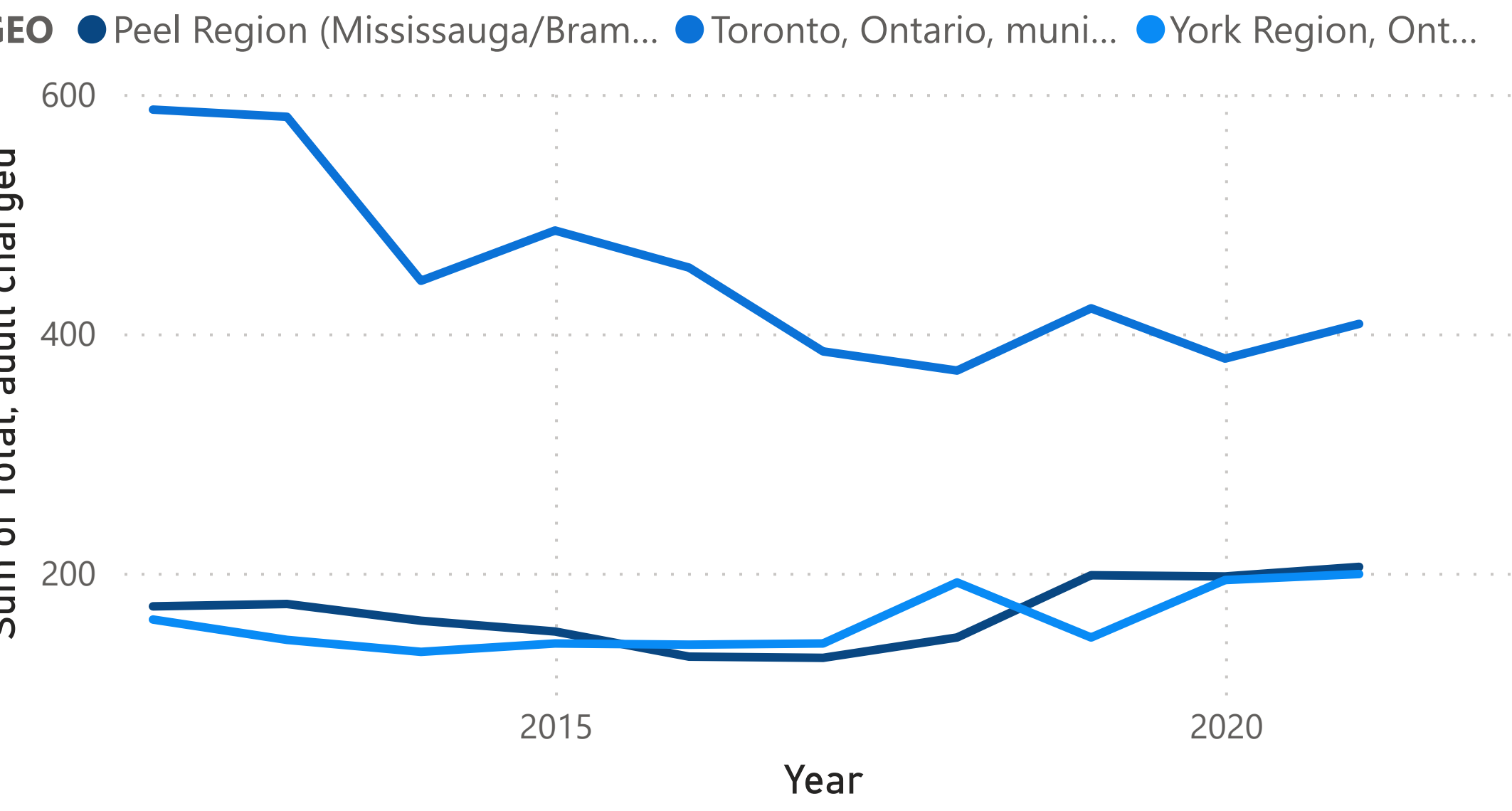
Province

Rural

Year

20122021

Sum of Total, adult charged by Year and GEO



Sum of Total, youth charged by Year and GEO

