

Land Verification Report

=====

Plot ID: 26

Generated: 2026-01-29 20:06:07.182371 UTC

Area (sqm): 6928.62

Features INSIDE plot:

- building: 12
- road: 1

Features within 50m buffer:

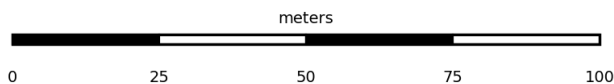
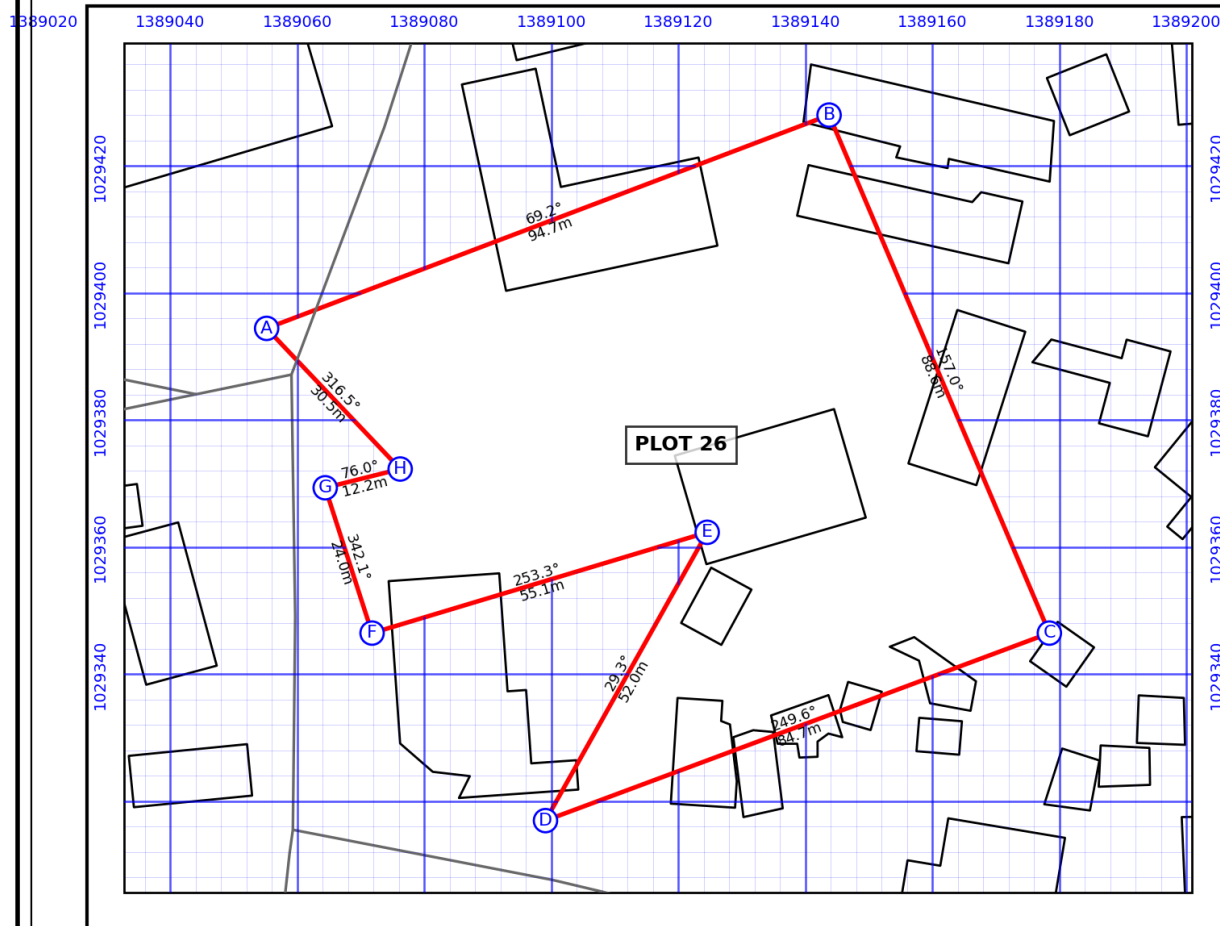
- building: 31
- road: 4

SURVEY PLAN

LOCATED AT:

AREA = 0.7156 HA.

SCALE 1 : 1000



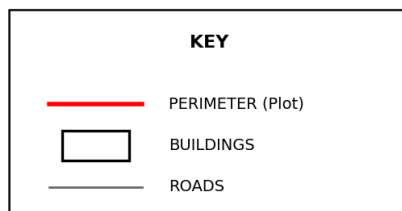
SURVEYOR:

RANK:

SIGNATURE: _____

DATE PRINTED: 2026-01-29 21:06

ORIGIN: WGS84



SOURCE: LandCheck