

A
Mini Project Report
On
“FLOOD MONITORING & ALERTING SYSTEM USING IOT”

Submitted By

Name	Roll no
Harshada Santosh Kupate	3
Samruddhi Vilas Wagare	4
Sachi Jagannath Mhatre	7
Piyush Pandurang Chougale	8
Sarangi Suhas Bendre	9

Under the Guidance of

Mr. Naren V. Sarnaik



Department of Computer Science & Engineering (AI & ML)

School of Engineering & Technology

D. Y. Patil Agriculture & Technical University, Talsande

Academic Year 2025-26

D. Y. Patil Agriculture & Technical University, Talsande

Department of Computer Science & Engineering (AI & ML)

Certificate

This is to certify that the project work entitled

“Flood Monitoring & Alerting System Using IOT”

Submitted by

Name	PRN
Sarangi Suhas Bendre	2023011031003
Piyush Pandurang Chougale	2023011031011
Samruddhi Vilas Wagare	2023011031132
Harshada Santosh Kupate	2023011041013
Sachi Jagannath Mhatre	2023011041014

in partial fulfillment of requirement for the Semester-V of Third Year in
Computer Science & Engineering (AI & ML). This is a record of their work
carried out by them under supervision and guidance during academic year
2025-26.

Place:

Date:

Mr. N. V. Sarnaik
Name of Guide

Mr. R. S. Todkar
Project coordinator

Mr. R. S. Kamble
HOD AIML

External Examiner

ACKNOWLEDGMENT

We take pleasure in presenting our work done for the project entitled as “Flood Monitoring & Alerting System Using IOT”.

We express our sincere thanks to **Mr. Naren V. Sarnaik** whose supervision, inspiration and valuable guidance helped us a lot to complete the project. His guidance proved to be the most valuable to overcome all the hurdles in the fulfillment of this project work.

We are very much thankful to Mr. R.S. Todkar, Project coordinator, Mr. R.S. Kamble, HOD AIML Department and Dr. S. T. Patil, Dean, School of Engineering and Technology for their kind support and valuable guidance.

We would also express gratitude towards our colleagues and friends for the moral and technical support throughout the duration of project work. Also we are also thankful to all those who have helped us in the completion of the project work.

**Harshada Santosh Kupate
Samruddhi Vilas Wagare
Sachi Jagannath Mhatre
Piyush Pandurang Chougale
Sarangi Suhas Bendre**

INDEX

Sr. No	Title	Page no
1	Synopsis	1
2	Introduction	
	2.1 Overview of the project	17
	2.2 Problem Statement	18
	2.3 Objective	19
3	Literature Review/Existing System	20
4	Basic System Architecture	
	4.1 Outline of Proposed System	23
	4.2 Proposed System Block Diagram	24
5	Design	25
	5.1 Data Flow Diagram 5.2 Use Case Diagram 5.3 Class Diagram 5.4 Activity Diagram	
6	Implementation 6.1 Algorithms	29
7	Testing 7.1 Test Cases and Test Report	31
8	Project Screenshots 8.1 Data visualization Screenshots 8.2 Data Analysis Screenshots	33
9	Conclusion & Future work	36
10	References	39

CHAPTER: 1

SYNOPSIS

1.Synopsis

1.1 Introduction



The **Flood Monitoring and Alerting System** is designed to overcome existing challenges by providing a modern, automated approach to water level monitoring. The system ensures continuous observation of water bodies and enables timely alerts to residents, authorities, and emergency response teams, helping them prepare and respond effectively to potential flood situations.

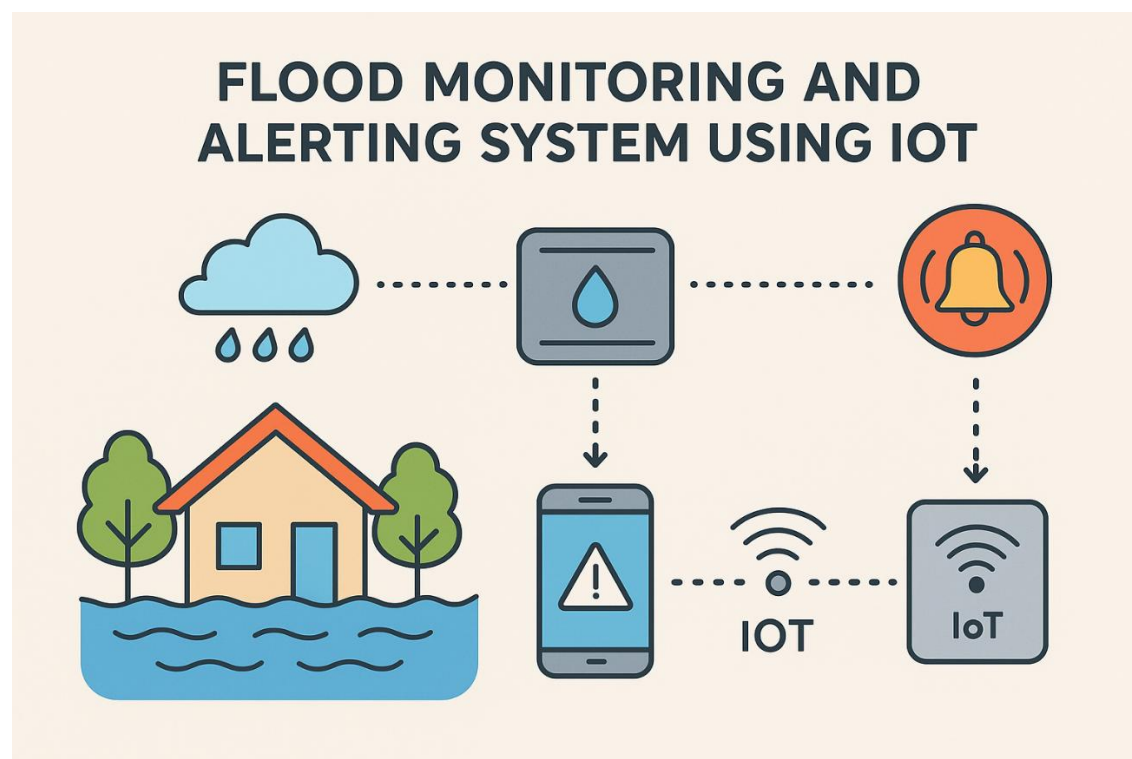
Flood is one of the major natural disasters, and when the water level suddenly rises in dams, river beds, and reservoirs, it causes large-scale destruction in the surrounding areas. This results in huge losses to both the environment and living beings. In such cases, it is very important to receive emergency alerts about the water level situation in different conditions.

Floods often lead to significant damage to human life, property, and the environment. Sudden rises in water levels can create dangerous situations for nearby communities. Early detection and timely warning are essential to minimize the impact of floods and to ensure the safety of people living in flood-prone areas.

Traditional flood monitoring relies heavily on manual observation, which is often slow, inefficient, and unsafe during extreme weather conditions. People may not become aware of rising water levels in time to take preventive action, which can lead to loss of life and property.

The purpose of this project is to sense the water level in river beds and check if it remains within normal conditions. If the level rises beyond the limit, the system alerts people through LED signals and buzzer sound. Additionally, it also provides SMS and Email alerts when the water level exceeds the threshold, ensuring timely warnings and improved safety.

This system not only reduces human effort but also enhances the reliability of flood monitoring. By integrating sensors with automated alert mechanisms, it provides a practical and efficient solution for disaster management. This project has the potential to be implemented in real-time flood-prone areas, ultimately saving lives and minimizing damage.



1.2 Literature Survey / Existing Systems

1. Smart Flood Monitoring with GSM Communication

A study by Kaphungkui et al. presents an IoT-based flood monitoring system utilizing Arduino Uno microcontrollers, ultrasonic sensors, and GSM modules. This system measures water levels and sends SMS alerts to local populations when thresholds are exceeded. The modular design ensures scalability and energy efficiency, making it suitable for remote areas.

2. Integrated Flood and Weather Monitoring

Research by Sushma et al. introduces a system that combines water level, rainfall, temperature, and humidity sensors with an Arduino Uno microcontroller. Data is transmitted to the ThingSpeak cloud platform via an ESP8266 Wi-Fi module, enabling real-time monitoring. SMS alerts are sent through a GSM module when predefined thresholds are breached.

3. Flood Monitoring with Flow Sensors and Blynk Integration

Patil et al. propose a system using Arduino Mega boards, water level and flow sensors, and the Blynk application for remote monitoring. The system calculates water flow rates and predicts flood arrival times, providing timely alerts to authorities and residents.

4. IoT-Based Flood and Weather Monitoring System

A project by Sushma et al. focuses on detecting environmental parameters such as water levels, rainfall, temperature, and humidity using an Arduino Uno microcontroller. The system triggers SMS alerts via a GSM module and displays real-time data on a web-based dashboard for remote monitoring.

1.3 Problem Statement

1. Lack of Real-Time Flood Data Collection

Many existing flood monitoring systems rely on manual data collection or delayed reports, leading to untimely flood alerts. There is a need for automated, real-time monitoring systems to provide instant updates on water levels and weather conditions.

2. Inadequate Early Warning and Alert Systems

Flood warning systems in many regions are either absent or inefficient, resulting in delayed evacuation and increased loss of life and property. There is a need for an accurate and reliable alerting mechanism that can notify authorities and residents in advance.

3. Limited Coverage in Remote and Flood-Prone Areas

Many flood-prone areas, especially in rural or remote regions, lack proper monitoring infrastructure due to connectivity and power challenges. IoT-based systems need to be scalable, low-power, and capable of operating in such environments.

4. Integration of Multiple Environmental Parameters

Flood events are often influenced by various factors like rainfall, water flow, humidity, and temperature. Existing systems often monitor only water levels. A comprehensive flood monitoring system should integrate multiple sensors for holistic environmental monitoring.

5. High Cost and Maintenance of Flood Monitoring Infrastructure

Conventional flood monitoring infrastructure can be expensive and require regular maintenance. There is a need for cost-effective, low-maintenance IoT devices that can operate reliably over long periods.

6. Lack of Cloud-Based Data Analytics and Visualization

Many systems lack a centralized platform to store, analyze, and visualize flood data for decision-making. Incorporating cloud platforms and real-time dashboards can improve accessibility and response efficiency.

1.4 Objectives

1. Real-Time Water Level Monitoring

- Continuously tracks water levels using sensors like ultrasonic to detect sudden rises immediately.
- Enables quick awareness for residents and authorities, reducing reliance on slow, manual observation methods.

2. Automated Alert System

- Automatically triggers visual and audible alerts (LEDs, buzzers) when water crosses a set threshold.
- Provides instant warnings to nearby people, helping prevent accidents and property damage.

3. Simple and Cost-Effective Design

- Uses affordable and easily available components to keep the overall system low-cost.
- Designed for easy maintenance and operation without requiring specialized technical skills.

4. Enhance Local Safety Awareness

- Raises community awareness by signaling flood risks promptly through alerts.
- Encourages quick safety actions, reducing injury and property loss at the local level.

5. Scalability and Integration

- Design the system to be easily scalable, allowing multiple sensor nodes to cover large or multiple flood-prone areas.

1.5 Software requirement specification

1. Functional Requirements

Functional requirements describe what the system should do:

- Collect real-time data from water level sensor and DHT11 (temperature & humidity) sensor connected to the ESP32.
- Display real-time water level and environmental parameters on the OLED SSD1306 display.
- Trigger visual alerts (Green, Orange, Red LEDs) based on water level thresholds:
 - Green → Safe
 - Orange → Warning
 - Red → Danger
- Trigger an audible alert using a buzzer when the water level crosses the danger threshold.

2. Non-Functional Requirements

Non-functional requirements describe how the system performs:

- Reliability: Must continuously monitor water levels and environmental conditions without frequent errors.
- Usability: Provide simple, clear visual (OLED & LEDs) and audio (buzzer) alerts.
- Scalability: Support adding more sensors (e.g., rainfall sensor, soil moisture sensor) with minimal modifications.
- Maintainability: Code should be modular, with separate functions for sensor reading, display, and alert handling.
- Portability: System should run smoothly on standard ESP32 hardware without extra configuration.

3. User Requirements

- Users should be able to view water level, temperature, and humidity values on the OLED display.
- Users should understand flood risk status through LED indications and buzzer alerts.
- Users should be able to configure threshold values in the code if required.

4. Hardware Requirements

- ESP32 – Microcontroller for sensor interfacing and processing.
- Water Level Sensor / Ultrasonic Sensor (HC-SR04) – To detect water level.
- DHT11 Sensor – To measure temperature and humidity.
- OLED Display (SSD1306) – For real-time display of sensor data.
- LEDs (Green, Orange, Red) – For visual alerts.
- Buzzer – For audible alerts.
- Power Supply (5V/3.3V) – To power ESP32 and sensors.
- Breadboard and Jumper Wires – For prototyping.

5. Software Requirements

- Thonny IDE – To write and upload MicroPython code to the ESP32.
- MicroPython firmware – To enable programming of the ESP32.
- Libraries:
 - SSD1306 OLED display library
 - DHT11 sensor library
 - GPIO control libraries for LEDs and buzzer





6. Performance Requirements






- LEDs and buzzer must trigger immediately when threshold levels are crossed.
- OLED display should update readings in real time (every few seconds).
- The system should run continuously for at least 24 hours without failure.
- Alerts should be noticeable from a reasonable distance (buzzer loudness + LED brightness).

7. Other Requirements

- The system should handle sensor errors (e.g., invalid readings) gracefully.
- The project should be documented for easy installation, wiring, and code understanding.
- The design should allow expansion for additional features (e.g., IoT cloud monitoring in the future).
- The hardware setup should be compact and energy-efficient.

1.6 Hardware requirement specification

Component	Specification / Details	Purpose in Project
ESP32 Development Board		Acts as the main microcontroller, responsible for processing data and controlling outputs.
Breadboard (Generic)		For prototyping and connecting all components without soldering.
5 mm LED (Green, Orange, Red)		Visual indicators for safe (green), warning (orange), and danger/flood (red) water levels.
Buzzer		Audible alert to indicate water level crossing thresholds.

Component	Specification / Details	Purpose in Project
OLED Display (SSD1306)		Display real-time water level readings and status messages.
DHT11 Sensor		(Optional) Could monitor temperature to correlate environmental conditions with water levels.
Ultrasonic Sensor - HC-SR04		Measures water level distance accurately without contact.
Jumper Wires (Male/Female, Male/Male, Female/Female)		Used for connecting sensors, LEDs, buzzer, LCD, and Arduino on breadboard.
5V Battery		Powers the Arduino and connected components when USB is not used.

1.7 Methodology

1. Project Overview

The Flood Monitoring and Alerting System is an IoT-based solution that continuously measures water levels using an ultrasonic sensor and environmental parameters using a DHT11 sensor. The system provides real-time monitoring on an OLED display and issues early warnings through LEDs and a buzzer when critical thresholds are crossed. This ensures timely alerts to prevent flood damage, making the system reliable, automated, and efficient for flood-prone areas.

2. Data Set Required

- Water level distance measurements (from Ultrasonic Sensor HC-SR04).
- Calculated water level percentage.
- Temperature and humidity data (from DHT11).
- Alert status logs (Green, Orange, Red zones).
- Buzzer activation status (timestamps of danger alerts).

3. Method of Data Collection

- Ultrasonic sensor continuously measures the distance to the water surface.
- ESP32 processes the data and converts it into water level percentage.
- DHT11 sensor records temperature and humidity for additional context.
- Processed data is displayed in real-time on the OLED SSD1306.
- Alerts are triggered locally using LEDs and buzzer whenever thresholds are exceeded.

4. Algorithm / Working Steps

Step 1: Initialization

- Initialize ESP32, ultrasonic sensor, DHT11 sensor, OLED display, LEDs, and buzzer.
- Set predefined threshold values for water levels (Safe, Warning, Danger).

Step 2: Data Collection

- Continuously measure water level using ultrasonic sensor.
- Convert sensor data into percentage values of water level.
- Collect temperature and humidity data from DHT11.

Step 3: Decision Making and Alerts

- Categorize water levels into three zones:
 - Green → Safe
 - Orange → Warning
 - Red → Danger
- Activate the corresponding LED based on the zone.
- Trigger **buzzer** when water level crosses the danger threshold.
- Display real-time water level, temperature, humidity, and alert status on the OLED screen.

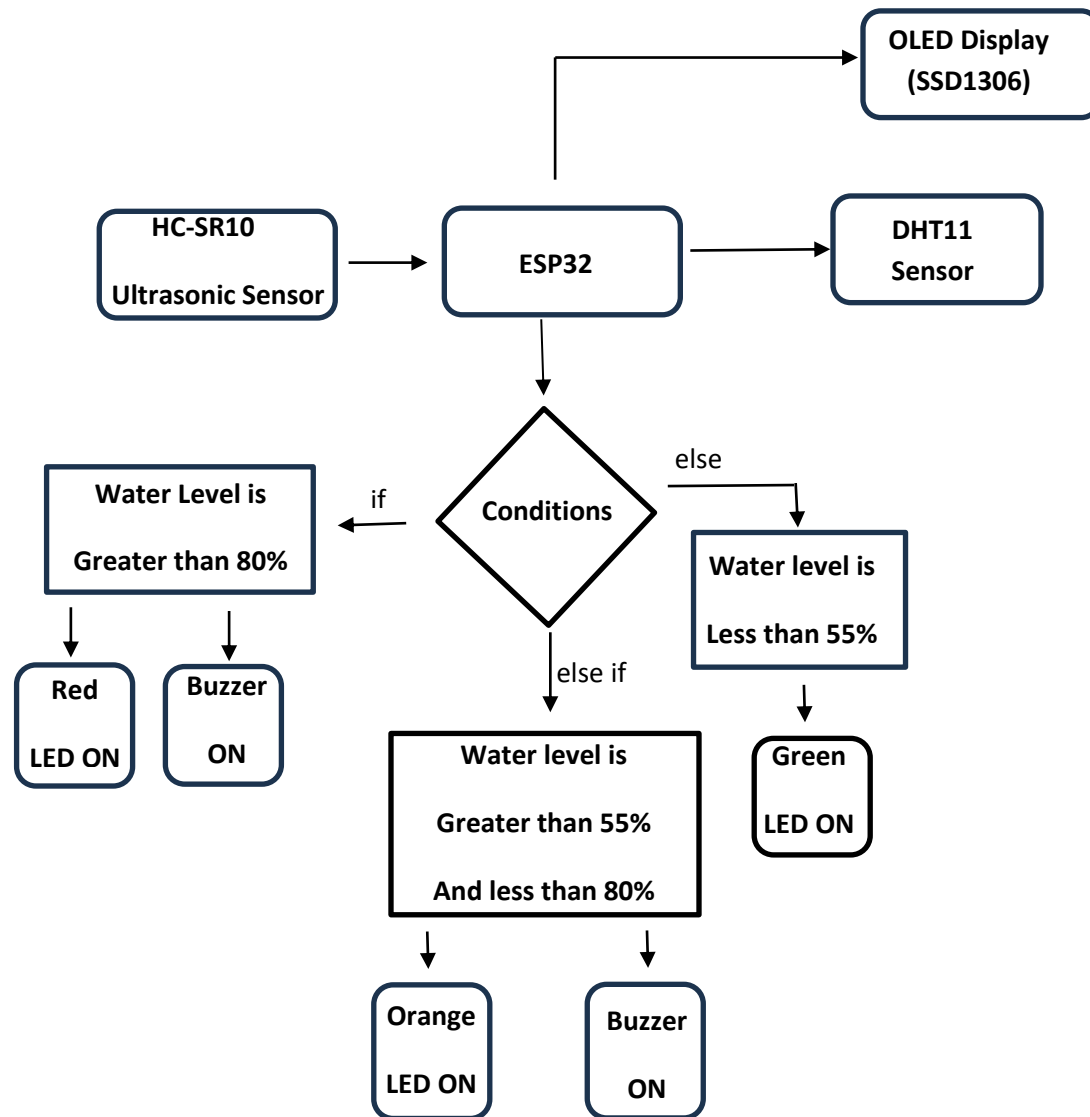
Step 4: Local Monitoring & Visualization

- Users can observe real-time readings directly on the OLED display.
- LED and buzzer provide clear indications of flood risk levels.

Step 5: Continuous Monitoring

- The system repeats the measurement and decision-making process every few seconds.
- Alerts are generated instantly whenever thresholds are exceeded, ensuring timely flood warnings.

5. Block diagram



1.8 References

Online references:

<https://youtu.be/NEZtcNrtXKA?si=8kgfcA8xMj4w93Qj>

Offline references:

1. "Design Analysis of an IoT-based Early Flood Detection and Alerting System"

Authors: Okeke Remigius Obinna, Ehikhamenle Mathew

Published in: International Journal of Advanced Engineering Research and Science, 2024

2. "IoT-based Flood Monitoring and Alerting System using Raspberry Pi"

Authors: K. Subramanya Chari, Maturi Thirupathi, Ch Hariveena

Published in: IOP Conference Series: Materials Science and Engineering, 2020

3. "Flood Detection and Alerting System Using IoT"


Authors: B. Priyanka, G. Pavithra, M. Nivetha, P. Shreeswetha, S. Saravanan

Published in: International Journal of Science and Research in Technology, 2021



Project Guide

Mr. N. V. Sarnaik



Project Co-ordinator

Mr. R. S. Todkar



HOD (AIML)

Mr. R. S. Kamble

CHAPTER: 2

INTRODUCTION

2.Introduction

2.1 Object Overview

The Flood Monitoring and Alerting System is an advanced solution designed to improve traditional flood management methods through automation. It continuously monitors water levels in rivers, dams, and reservoirs, ensuring that timely alerts are sent to authorities, residents, and emergency teams. This helps communities prepare and respond effectively to potential flood situations.

Floods are among the most devastating natural disasters, often resulting from sudden increases in water levels that cause massive destruction to life, property, and the environment. Early detection and prompt alerts are therefore essential to minimize their impact and enhance the safety of people living in flood-prone regions.

Traditional flood monitoring systems depend on manual observation, which is time-consuming, inefficient, and dangerous during extreme weather. Due to delayed information, communities may not receive warnings in time to take precautionary actions, leading to significant losses. The proposed system addresses this issue by providing real-time data and automated alerts.

The project uses sensors to detect rising water levels and trigger warnings through LED lights, buzzers, SMS, and email notifications when thresholds are exceeded. This automation not only reduces human effort but also ensures accuracy and reliability in flood monitoring. By offering a practical, real-time disaster management solution, the system has the potential to save lives and minimize flood-related damages.

2.2 Problem Statement

Many current flood monitoring systems face significant limitations such as reliance on manual data collection, lack of real-time updates, and inadequate early warning mechanisms. These issues often result in delayed alerts, preventing timely evacuation and increasing the risk to lives and property. Remote and rural flood-prone regions also struggle with insufficient monitoring infrastructure due to power and connectivity challenges. To address these gaps, there is a growing need for automated, IoT-based systems that can operate efficiently in such environments, providing continuous and reliable water level and weather data.

Additionally, existing systems often focus only on water levels, overlooking other important environmental factors like rainfall, temperature, and humidity. A more integrated approach using multiple sensors would offer a comprehensive view for accurate flood prediction. High installation and maintenance costs also make traditional systems impractical for widespread use. Incorporating affordable, low-maintenance IoT devices with cloud-based data analytics and visualization tools can enhance accessibility, enable real-time decision-making, and significantly improve flood preparedness and response efficiency.

2.3 Objectives

- **Continuous Water Level Tracking**
 - Uses advanced sensors (like ultrasonic) to constantly monitor water levels in rivers, dams, or reservoirs.
 - Instantly detects unusual rises in water levels to provide early indications of possible flooding.
- **Fast and Automated Alerting**
 - Generates automatic audio-visual alerts (such as buzzers and LED lights) when critical water levels are reached.
 - Ensures that residents and authorities receive immediate warnings for quicker response and evacuation.
- **Affordable and Easy to Maintain**
 - Built using inexpensive, easily available components to keep costs low.
 - Designed for simple installation and minimal maintenance without the need for technical expertise.
- **Community Safety and Awareness**
 - Increases public awareness of flood risks through quick alerts and visible warning signals.
 - Encourages timely safety measures to reduce potential damage and ensure public safety.

CHAPTER: 3

LITERATURE SURVEY

3.Literature survey / Existing system

1. Smart Flood Monitoring with GSM Communication

A study by Kaphungkui et al. presents an IoT-based flood monitoring system utilizing Arduino Uno microcontrollers, ultrasonic sensors, and GSM modules. This system measures water levels and sends SMS alerts to local populations when thresholds are exceeded. The modular design ensures scalability and energy efficiency, making it suitable for remote areas.

2. Integrated Flood and Weather Monitoring

Research by Sushma et al. introduces a system that combines water level, rainfall, temperature, and humidity sensors with an Arduino Uno microcontroller. Data is transmitted to the ThingSpeak cloud platform via an ESP8266 Wi-Fi module, enabling real-time monitoring. SMS alerts are sent through a GSM module when predefined thresholds are breached.

3. Flood Monitoring with Flow Sensors and Blynk Integration

Patil et al. propose a system using Arduino Mega boards, water level and flow sensors, and the Blynk application for remote monitoring. The system calculates water flow rates and predicts flood arrival times, providing timely alerts to authorities and residents.

4. IoT-Based Flood and Weather Monitoring System

A project by Sushma et al. focuses on detecting environmental parameters such as water levels, rainfall, temperature, and humidity using an Arduino Uno microcontroller. The system triggers SMS alerts via a GSM module and displays real-time data on a web-based dashboard for remote monitoring.

CHAPTER: 4

BASIC SYSTEM ARCHITECTURE

4. Basic System Architecture

4.1 Outline of Proposed System

1. Basic Architecture

The system consists of an ESP32 microcontroller connected to an ultrasonic sensor (for water level), DHT11 sensor (for temperature & humidity), OLED display (for live readings), LED indicators (green, orange, red for safe/warning/danger), and a buzzer for flood alerts. A 5V/3.3V power supply powers all components.

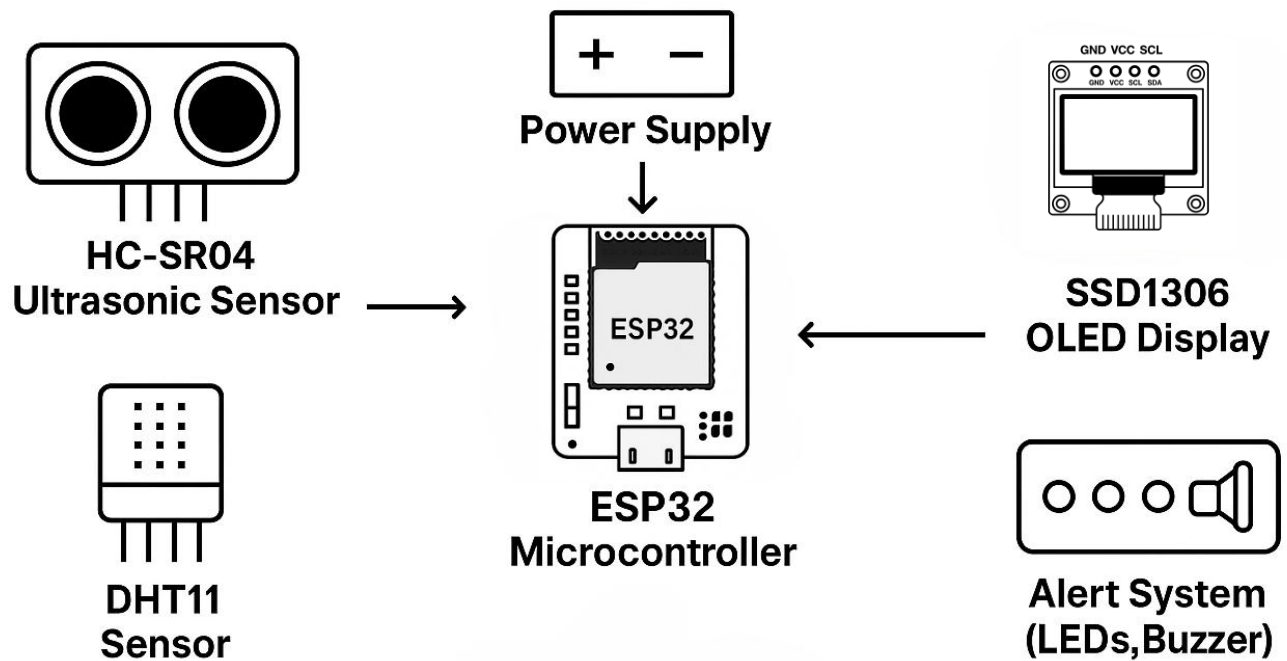
2. Working Principle

- ESP32 initializes sensors and thresholds.
- Ultrasonic and DHT11 sensors collect water level, temperature, and humidity data.
- Data is processed to determine safety level:
 - Safe (<55%) → Green LED
 - Warning (55–80%) → Orange LED
 - Danger (>80%) → Red LED + Buzzer
- All readings are shown on the OLED display and updated continuously for real-time monitoring.

3. Features of Flood Monitoring and Alerting System using IoT

1. Real-time monitoring and automated alerts
2. Live OLED display of sensor data
3. Low-cost, energy-efficient, and compact design
4. Reliable continuous operation
5. Easy to program and modify (MicroPython in Thonny IDE)
6. Scalable for additional sensors or cloud integration
7. Enhances community safety through early warnings

4.2 Proposed system block diagram



CHAPTER: 5

DESIGN

5. Design

5.1 Data Flow Diagram

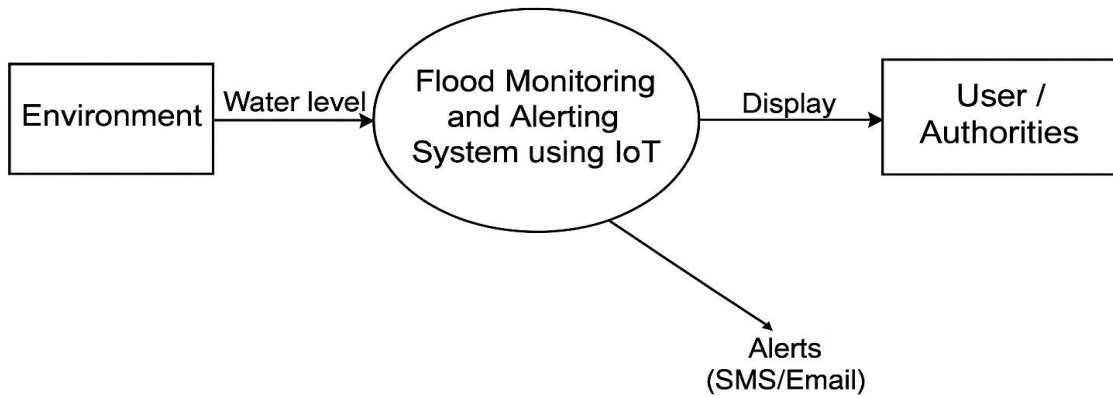


Fig. 5.1 DFD Level 0

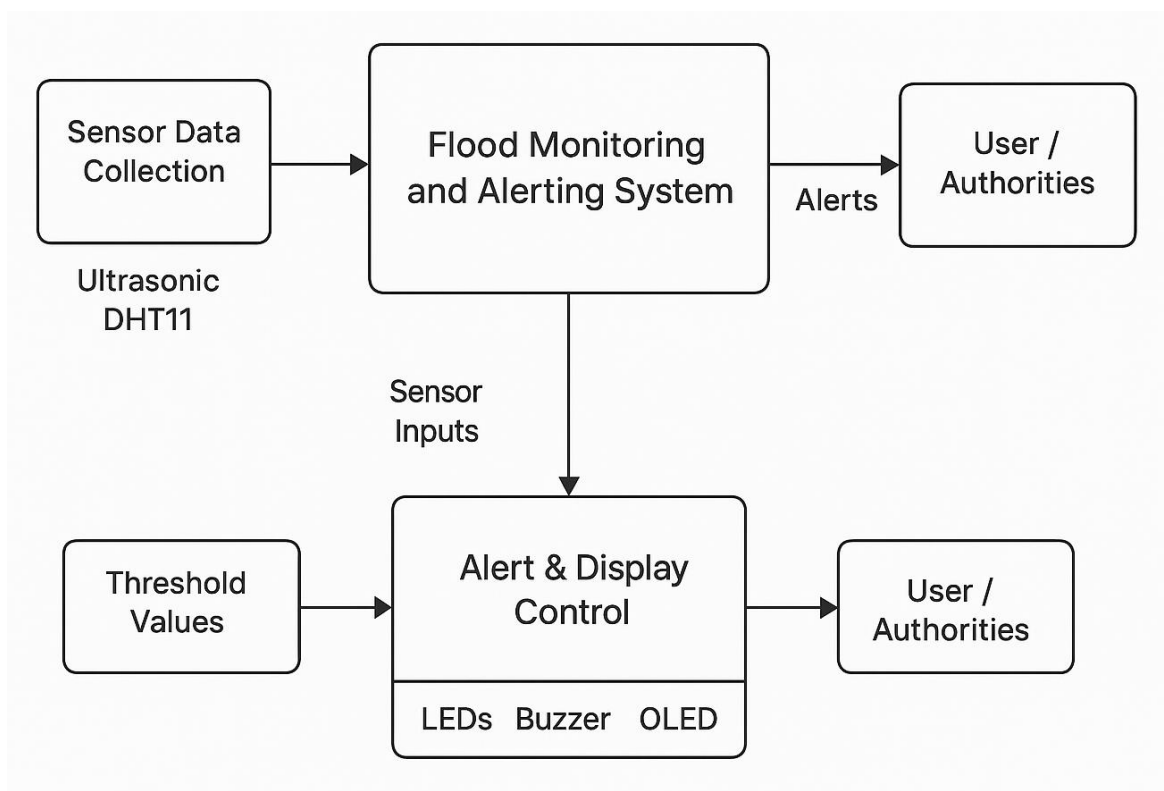
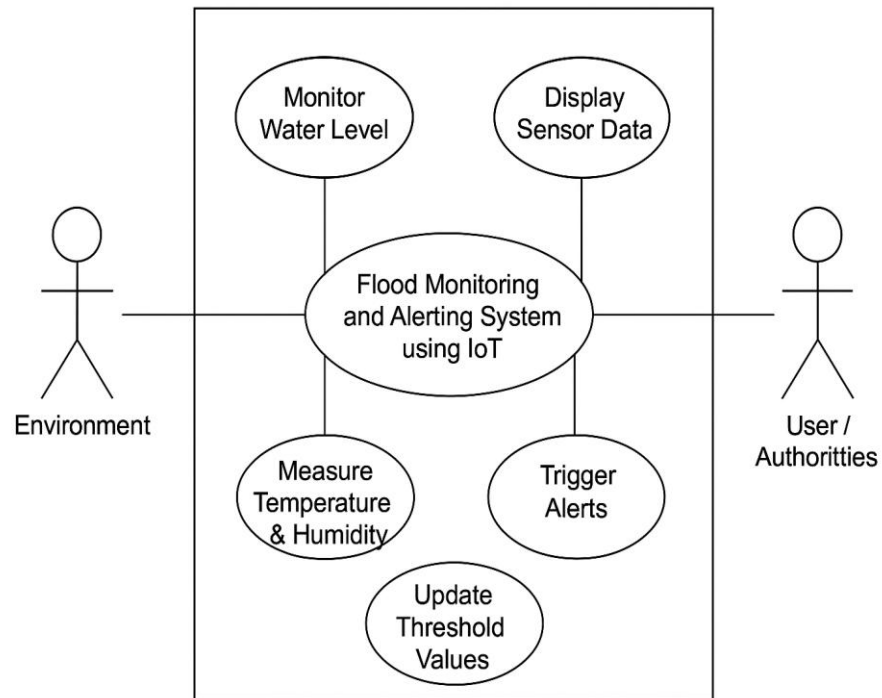
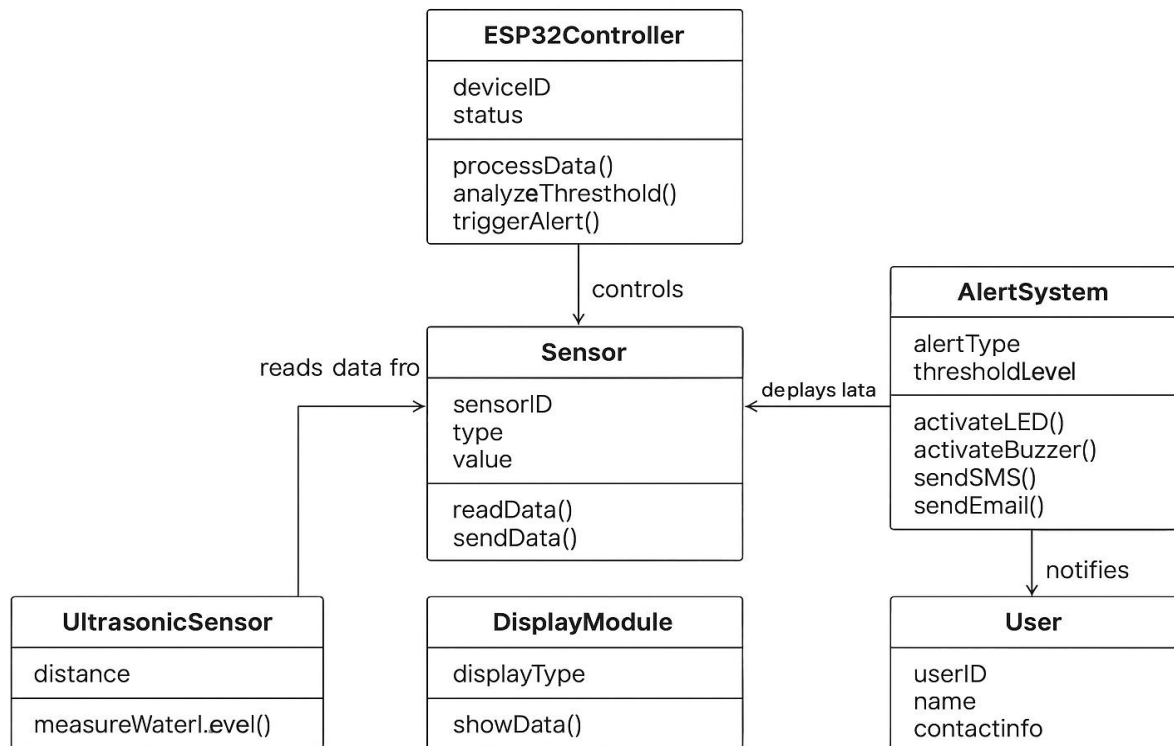


Fig. 5.1 DFD Level 1

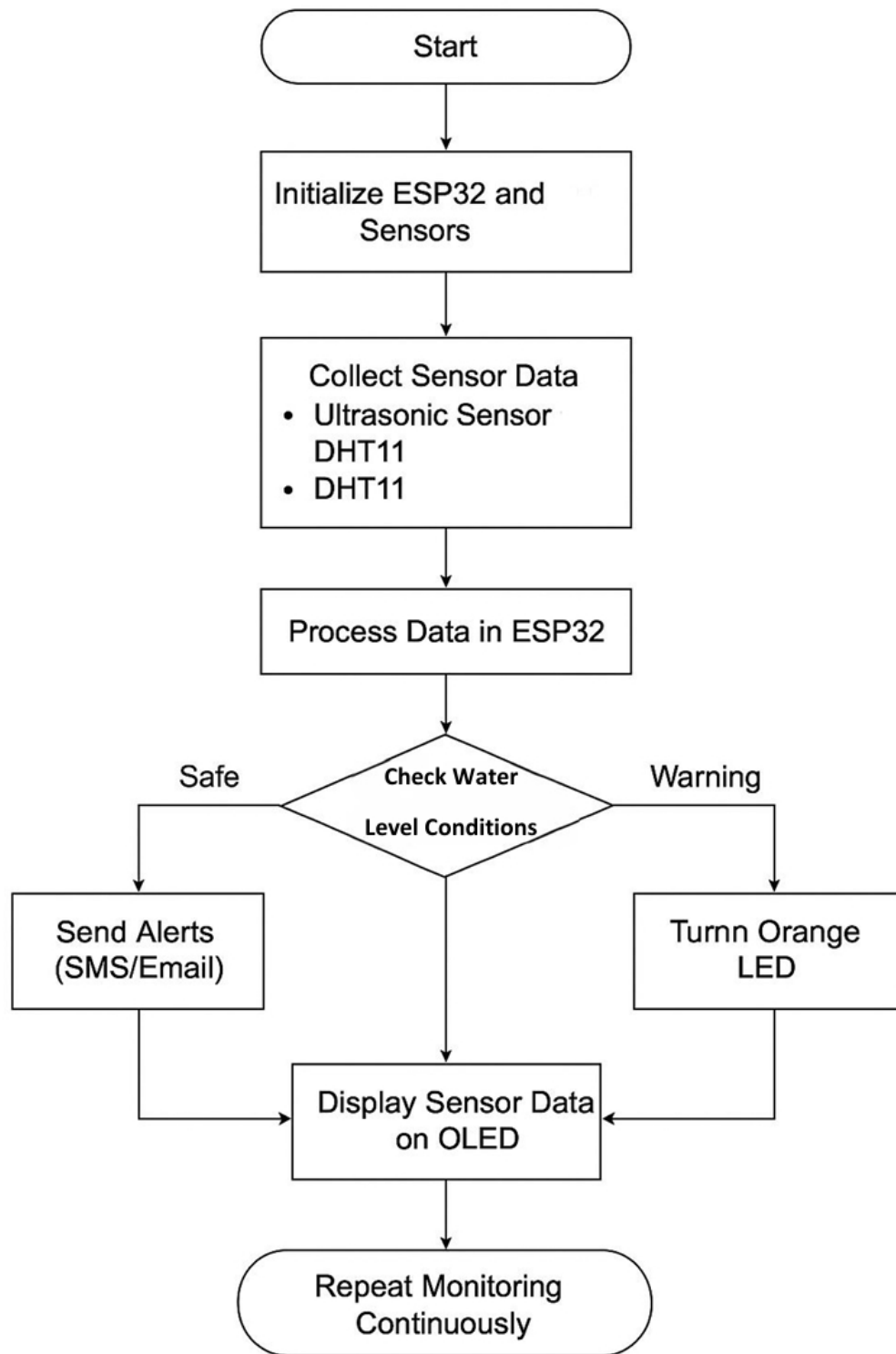
5.2 Use Case Diagram



5.3 Class Diagram



5.4 Activity Diagram

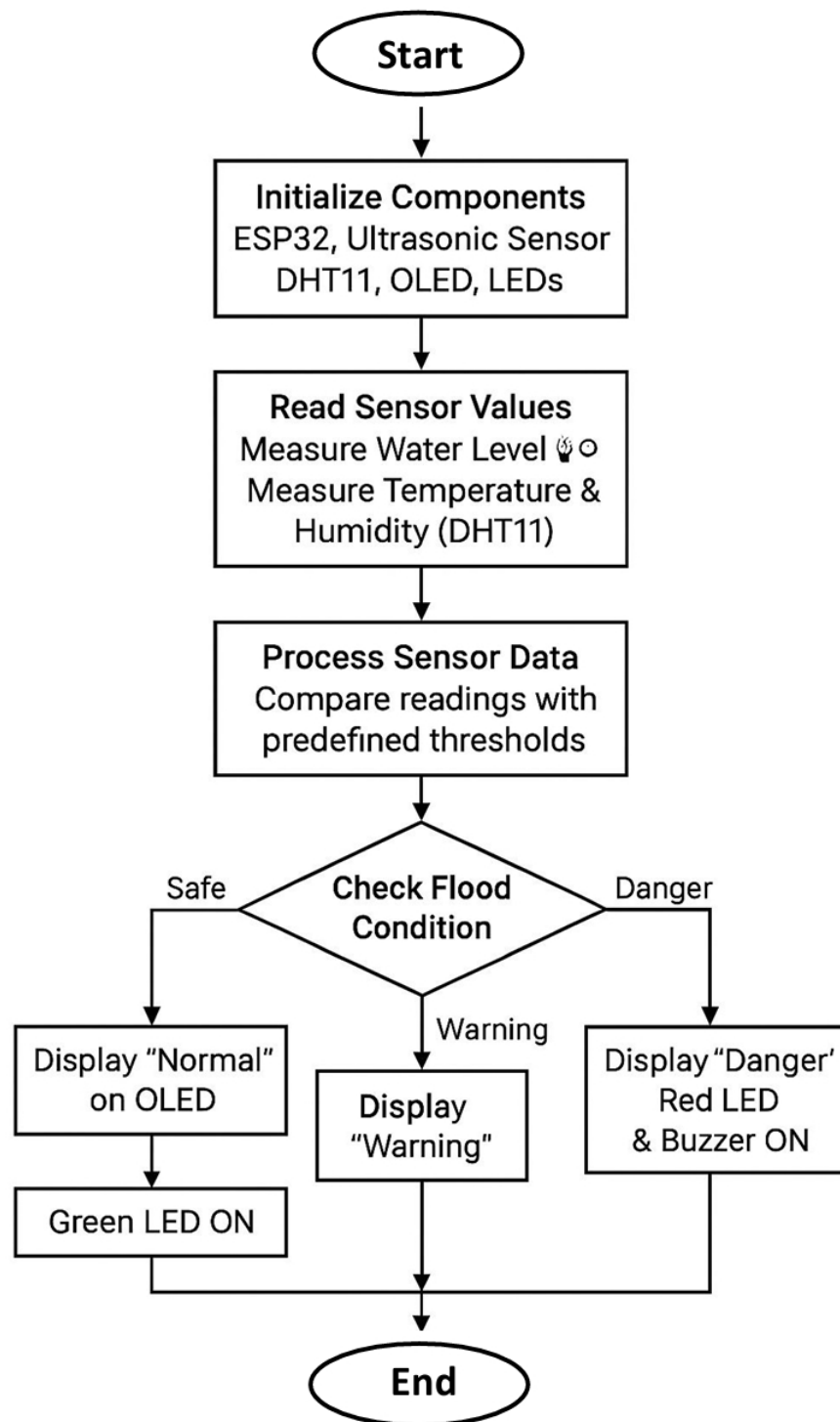


CHAPTER: 6

IMPLEMENTATION

6. Implementation

6.1 Algorithm



CHAPTER: 7

TEST CASES

Test Case ID	IOTFM_01	Test Case Description	Test the real-time water level monitoring and alerting mechanism using ESP32, ultrasonic sensor, LEDs, and buzzer.		
Created By	Harshada Santosh Kupate Samruddhi Vilas Wagare Sachi Jagannath Mhatre Piyush Pandurang Chougale Sarangi Suhas Bendre	Reviewed By	Mr. Naren V. Sarnaik	Version	1.0
QA Tester's Log	Initial testing complete in version 1.0				
Tester's Name	Harshada Kupate, Sachi Mhatre, Sarangi Bendre, Samrudhhi Wagare, Piyush Chougale	Date Tested	07/11/2025	Test Case (Pass/Fail)	Pass

S #	Prerequisites:
1	ESP32 board connected via USB or external 5V power.
2	Ultrasonic sensor (HC-SR04) and DHT11 properly wired.
3	OLED display and LEDs (Green, Orange, Red) connected.
4	Threshold levels correctly defined in code (e.g., 55% and 80%).
5	Buzzer and LEDs functional.

S #	Test Data
1	Sample Water Level
2	Warning Water Level
3	Danger Water Level

Test Scenario	Verify that the system detects water level changes and triggers corresponding LEDs and buzzer alerts accurately.
----------------------	--

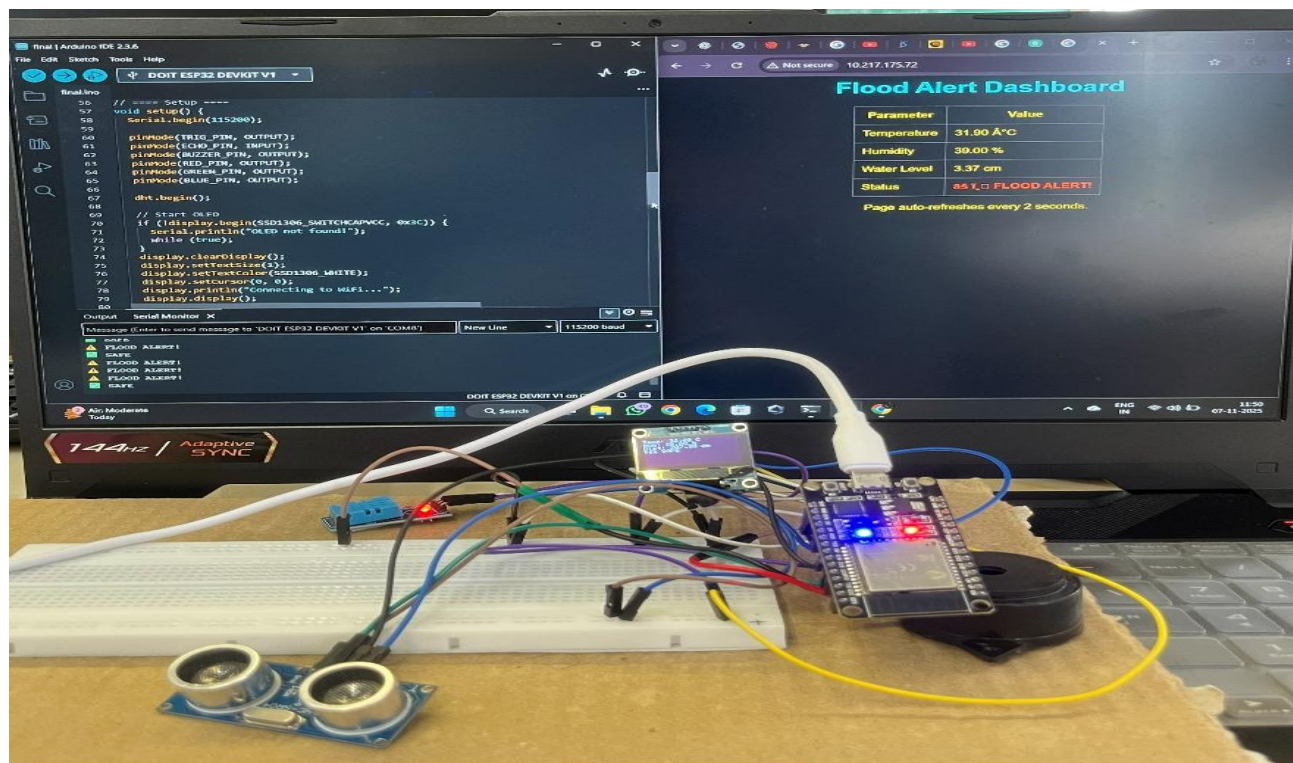
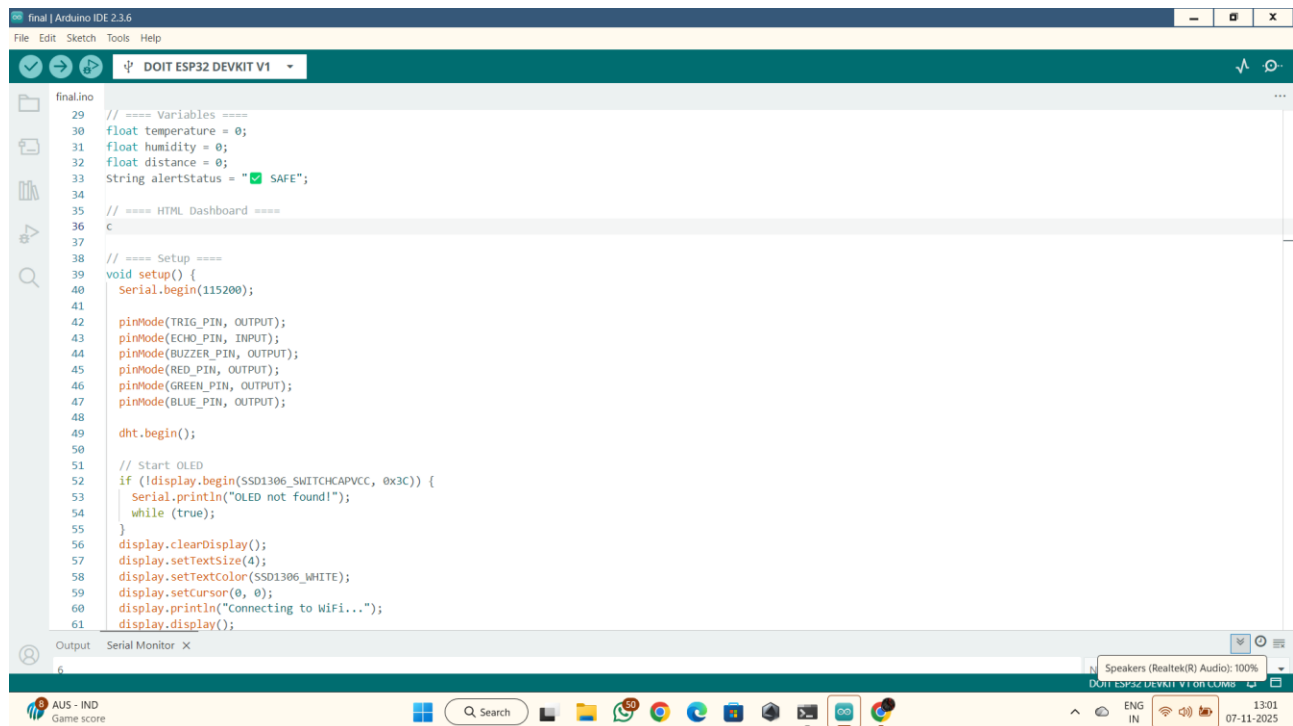
Step #	Step Details	Expected Results	Actual Results	Pass / Fail / Not executed / Suspended
1	Power on ESP32 and upload the program	System initializes; OLED displays "Monitoring Started."	As Expected	Pass
2	Simulate Safe level (<55%).	Green LED ON; OLED shows "Safe Level"; buzzer OFF.	As Expected	Pass
3	Simulate Warning level (55–80%).	Orange LED ON; OLED shows "Warning Level"; buzzer OFF.	As Expected	Pass
4	Simulate Danger level (>80%).	Red LED ON; Buzzer ON; OLED shows "Danger Level."	As Expected	Pass
5	Monitor continuous readings for 10 minutes.	OLED updates live data; system stable with no false alerts	As Expected	Pass

CHAPTER: 8

PROJECT SCREENSHOTS

8. Project Screenshots

8.1 Data visualization Screenshots

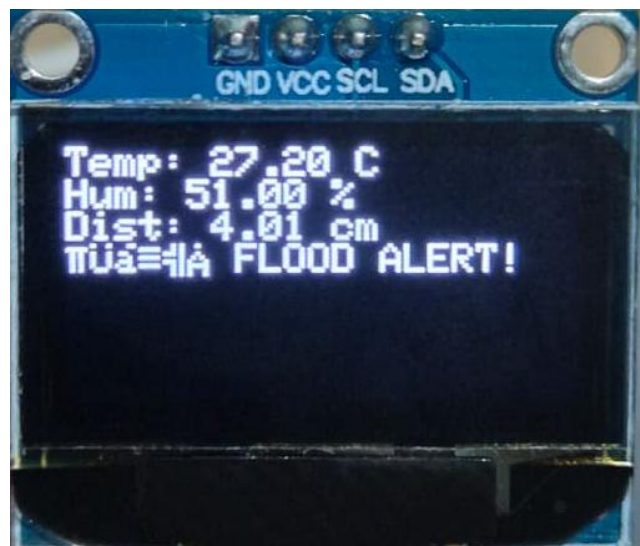


8.2 Data Analysis Screenshots

Flood Alert Dashboard

Parameter	Value
Temperature	32.10 Â°C
Humidity	37.00 %
Water Level	1203.85 cm
Status	âœ… SAFE

Page auto-refreshes every 2 seconds.



CHAPTER: 9

CONCLUSION & FUTURE WORK

9. Conclusion & Future Work

9.1 Conclusion

The Flood Monitoring and Alerting System using IoT provides an effective and reliable solution for real-time flood detection and early warning. By integrating sensors such as the ultrasonic and DHT11 with the ESP32 microcontroller, the system continuously monitors water levels, temperature, and humidity. It automatically triggers LED and buzzer alerts when the water level exceeds the predefined threshold, ensuring quick and efficient warning to nearby residents and authorities. The system reduces manual effort, increases accuracy, and provides continuous monitoring even in critical weather conditions.

9.2 Future Work

1. **Mobile Application Alerts:**

Develop a mobile app to send live alerts through SMS, email, or push notifications to residents and disaster management authorities.

2. **Solar Power Supply:**

Implement solar panels to make the system self-sustainable and operational even in remote areas without a stable power source.

3. **AI and Machine Learning Implementation:**

Use predictive algorithms to analyze collected data and forecast potential flood risks based on environmental trends.

4. **Voice and GPS-Based Alerting:**

Add GPS modules and voice alert systems to provide precise location-based flood warnings for better emergency response.

CHAPTER: 10

REFERENCES

10. References

1] Online references

<https://youtu.be/NEZtcNrtXKA?si=8kgfcA8xMj4w93Qj>

2] Offline References

1. "Design Analysis of an IoT-based Early Flood Detection and Alerting System"

Authors: Okeke Remigius Obinna, Ehikhamenle Mathew

Published in: International Journal of Advanced Engineering Research and Science, 2024

2."IoT-based Flood Monitoring and Alerting System using Raspberry Pi"

Authors: K. Subramanya Chari, Maturi Thirupathi, Ch Hariveena

Published in: IOP Conference Series: Materials Science and Engineering, 2020

3."Flood Detection and Alerting System Using IoT"

Authors: B. Priyanka, G. Pavithra, M. Nivetha, P. Shreeswetha, S. Saravanan

Published in: International Journal of Science and Research in Technology, 2021