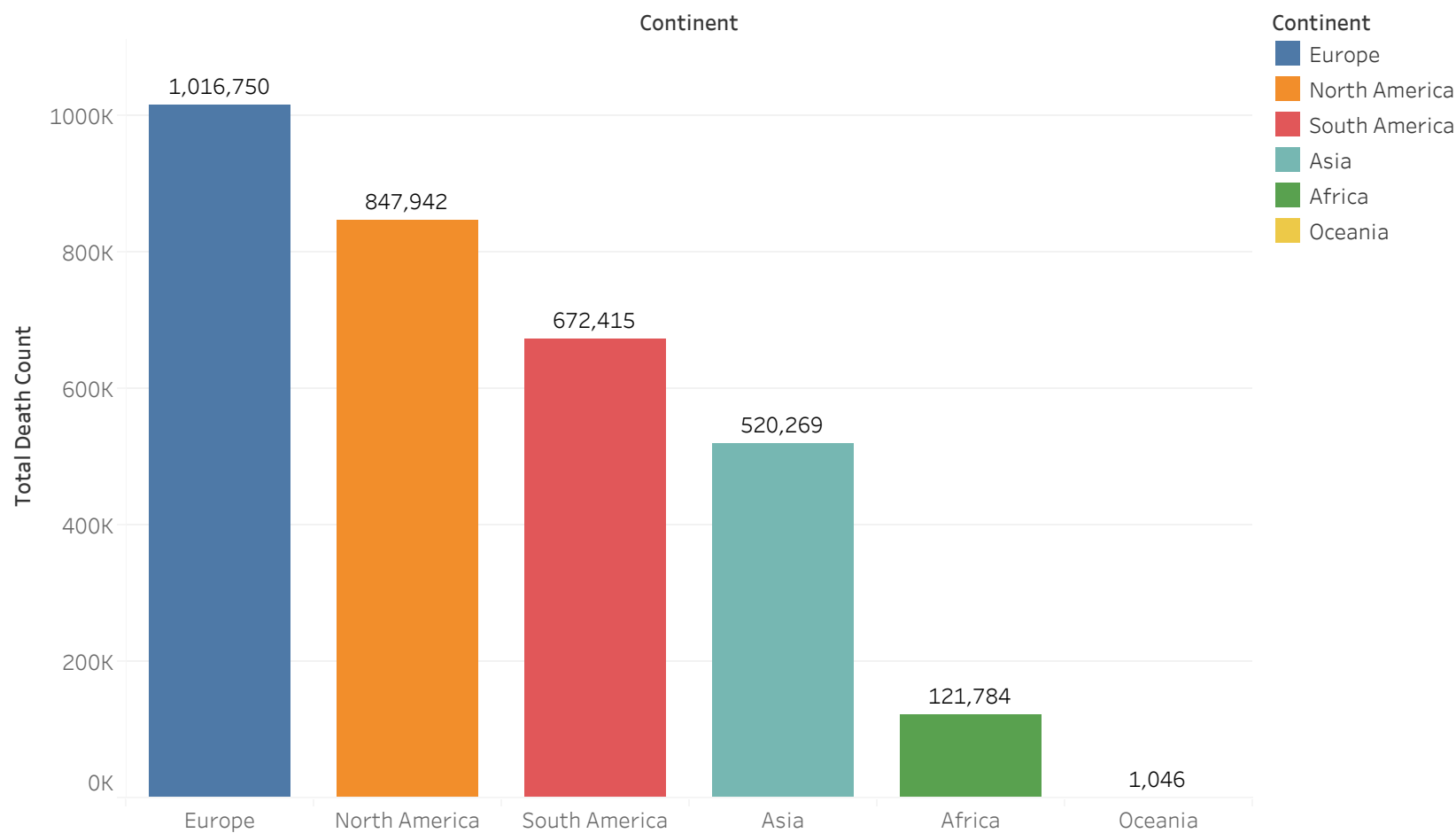


# Global Numbers

Total Cases	Total Deaths	Death Percentage
150,574,977	3,180,206	2.1120

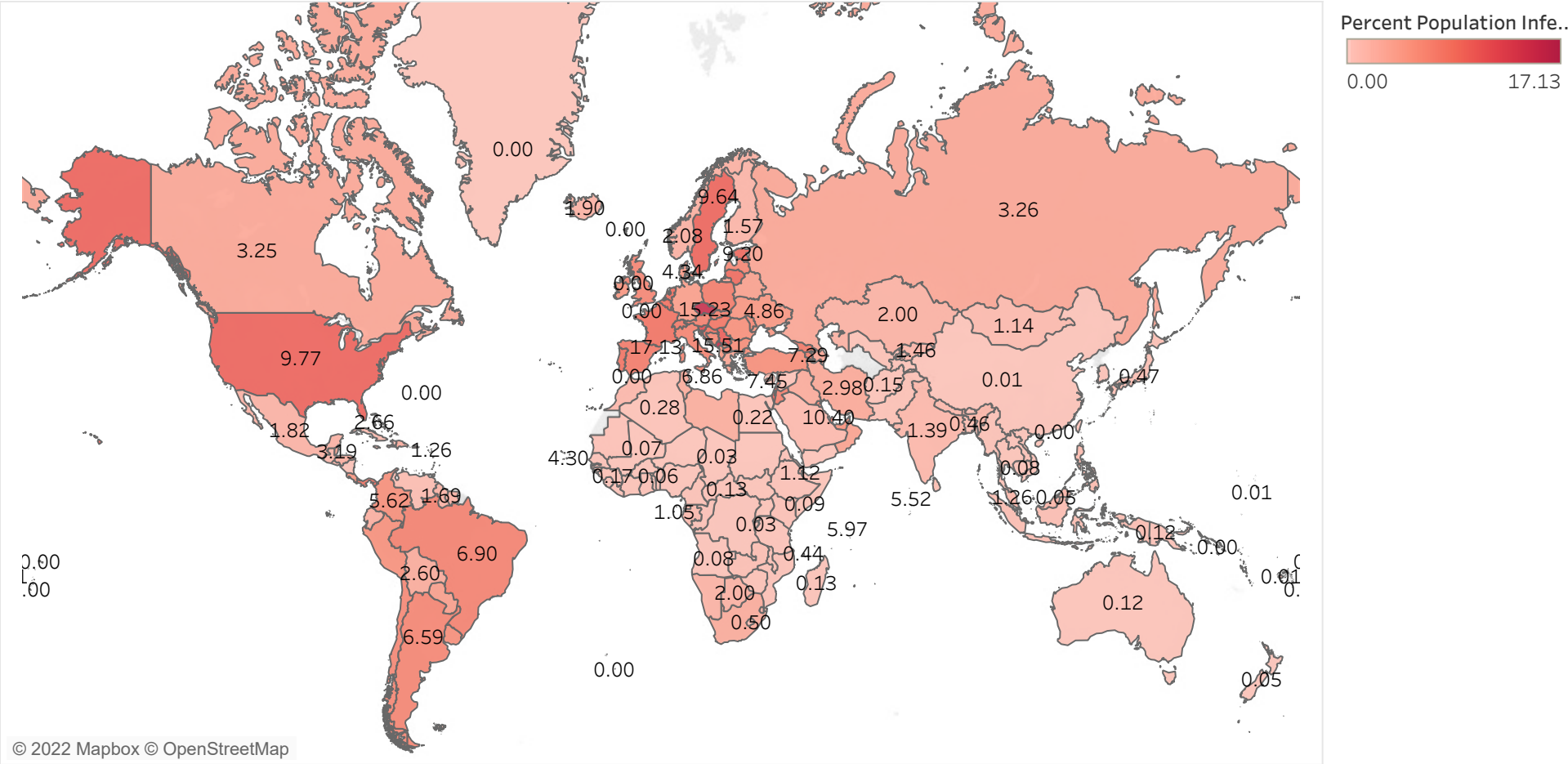
Death Percentage, Total Cases and Total Deaths.

# Death Count per Continent



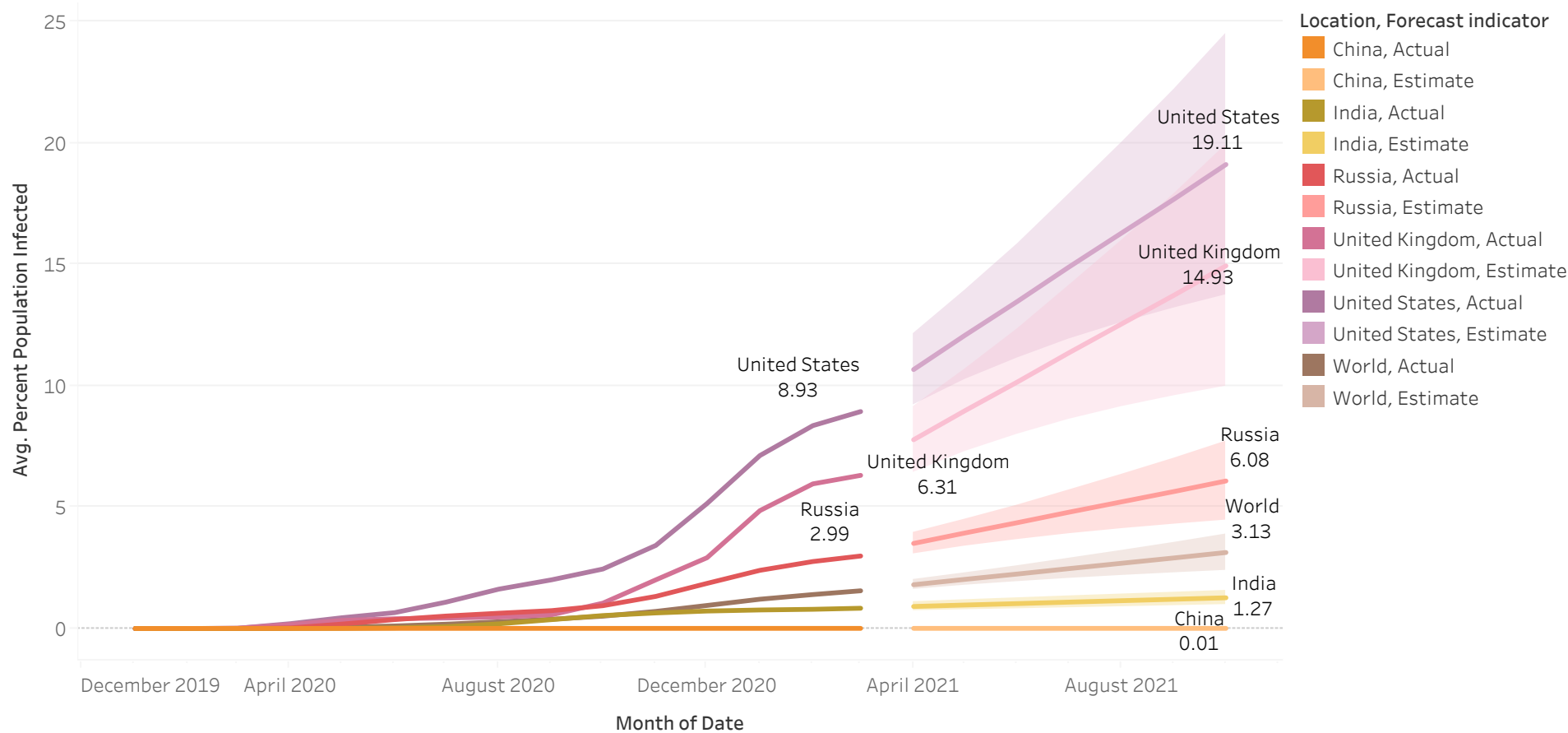
Sum of Total Death Count for each Continent. Color shows details about Continent. The marks are labeled by sum of Total Death Count.

# Percentage Population Infected per Country



Map based on Longitude (generated) and Latitude (generated). Color shows average of Percent Population Infected. The marks are labeled by sum of Percent Population Infected. Details are shown for Location.

# Percentage population infected

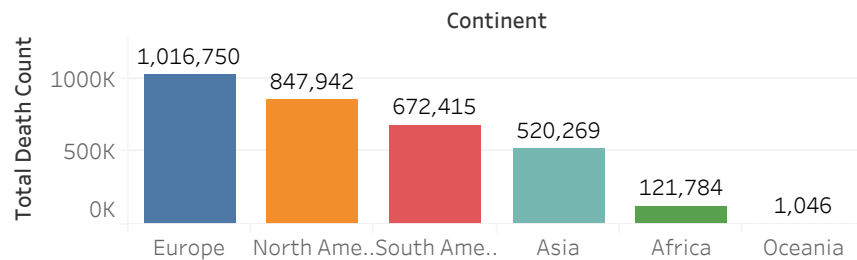


The trend of average of Percent Population Infected (actual & forecast) for Date Month. Color shows details about Location and Forecast indicator. The marks are labeled by Location and average of Percent Population Infected (actual & forecast) . The view is filtered on Location, which keeps 6 of 219 members.

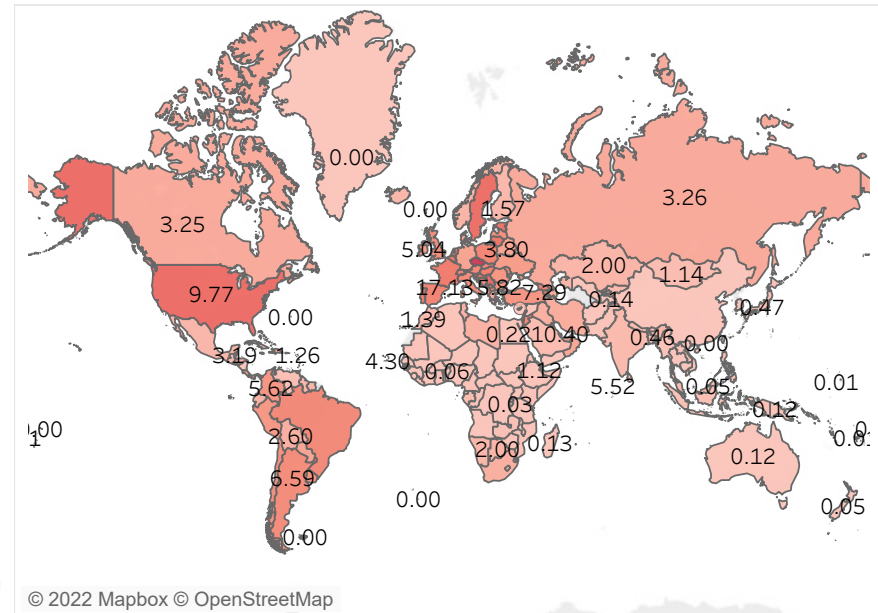
## Global Numbers

Total Cases	Total Deaths	Death Percentage
150,574,977	3,180,206	2.1120

## Death Count per Continent



## Percentage Population Infected per Country



## Percentage population Infected

