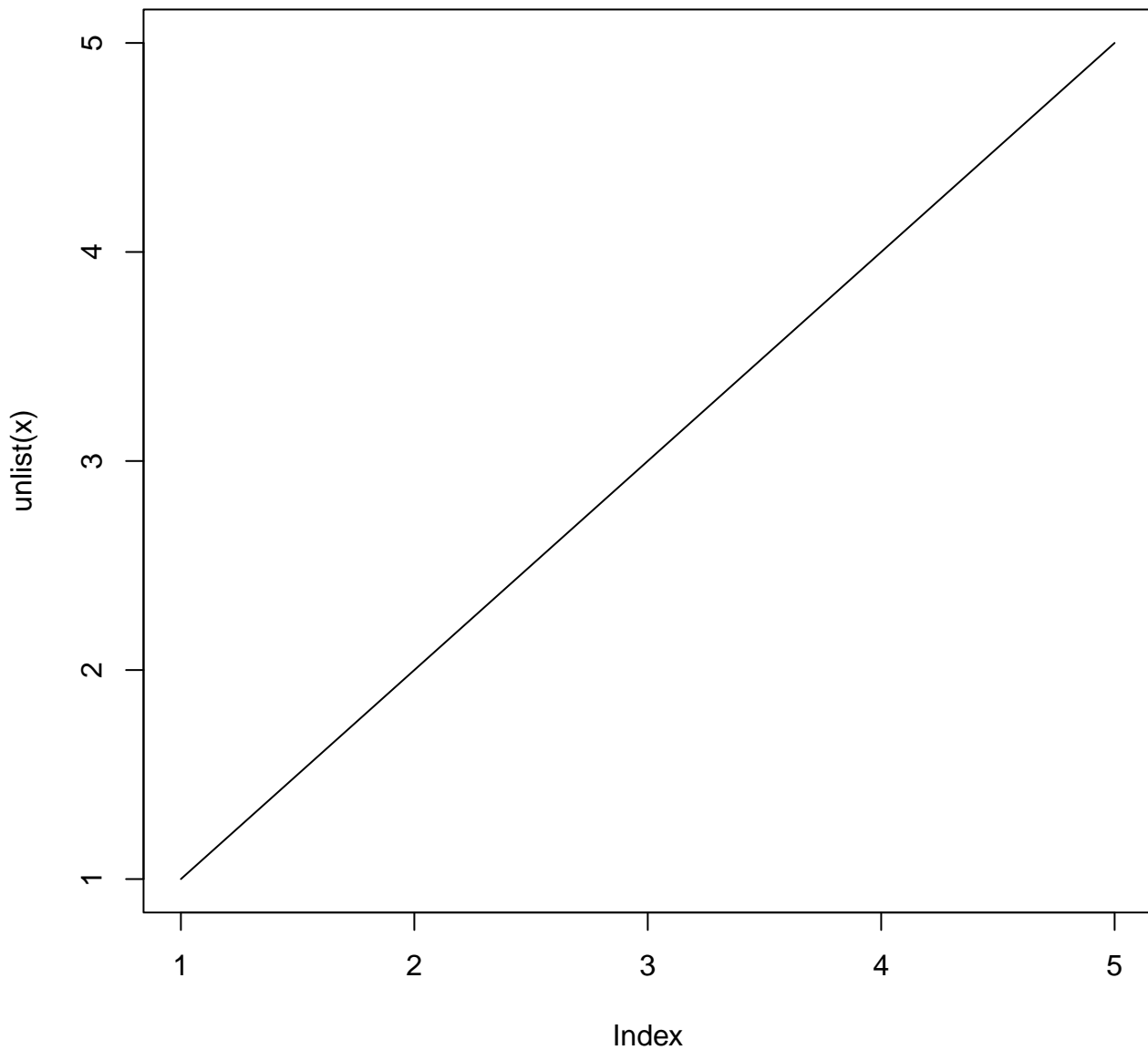
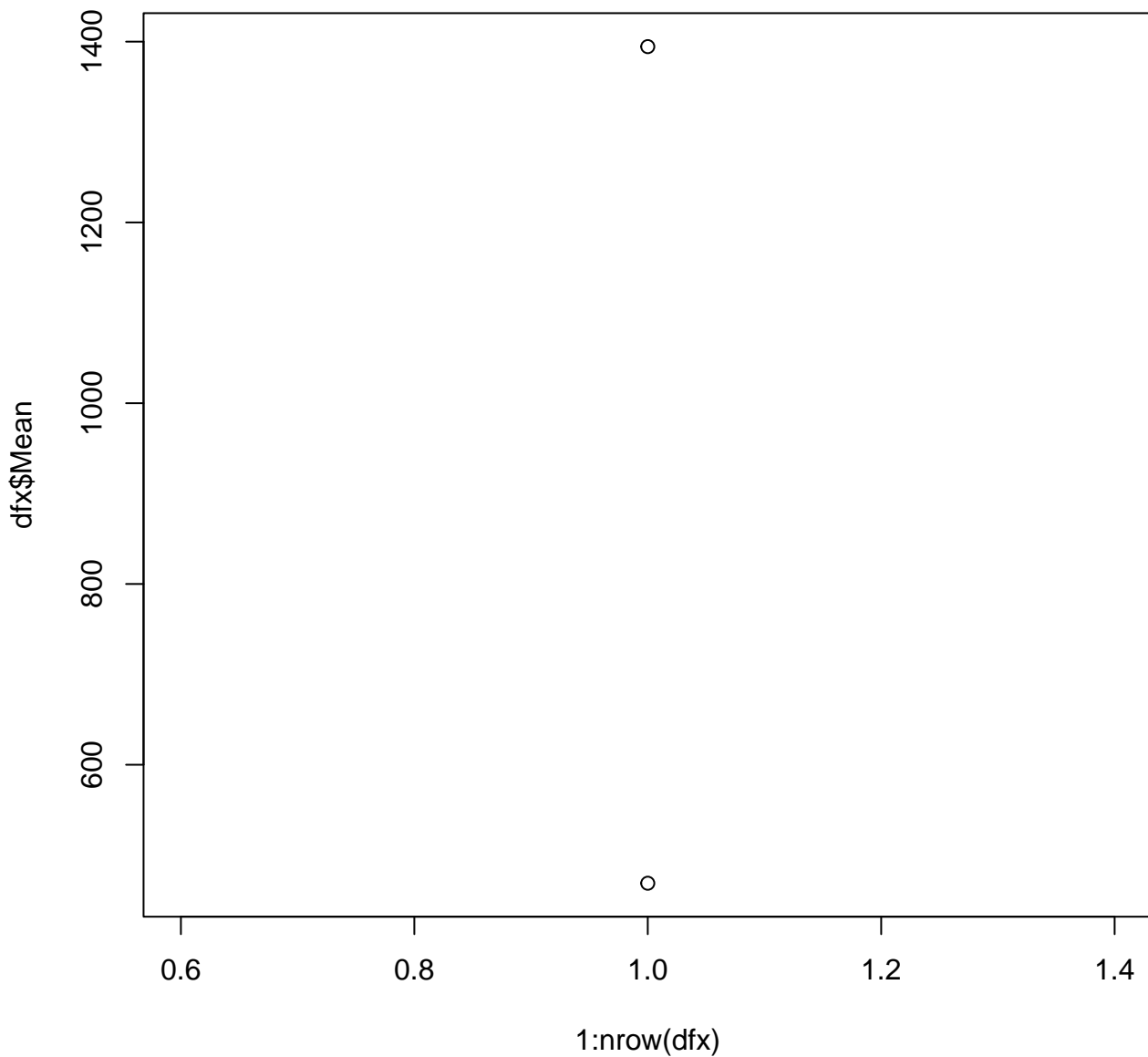


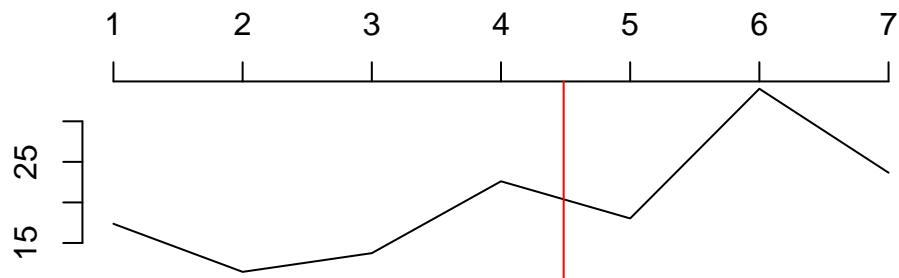
1 column data



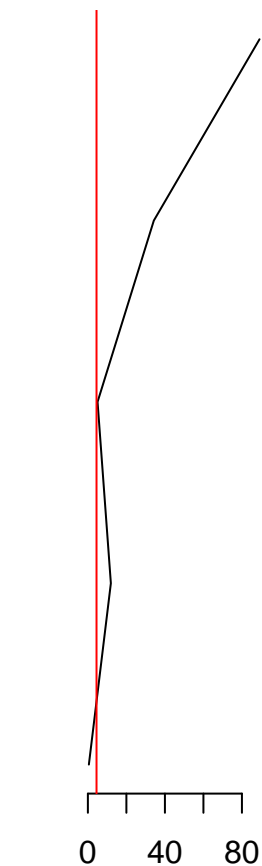
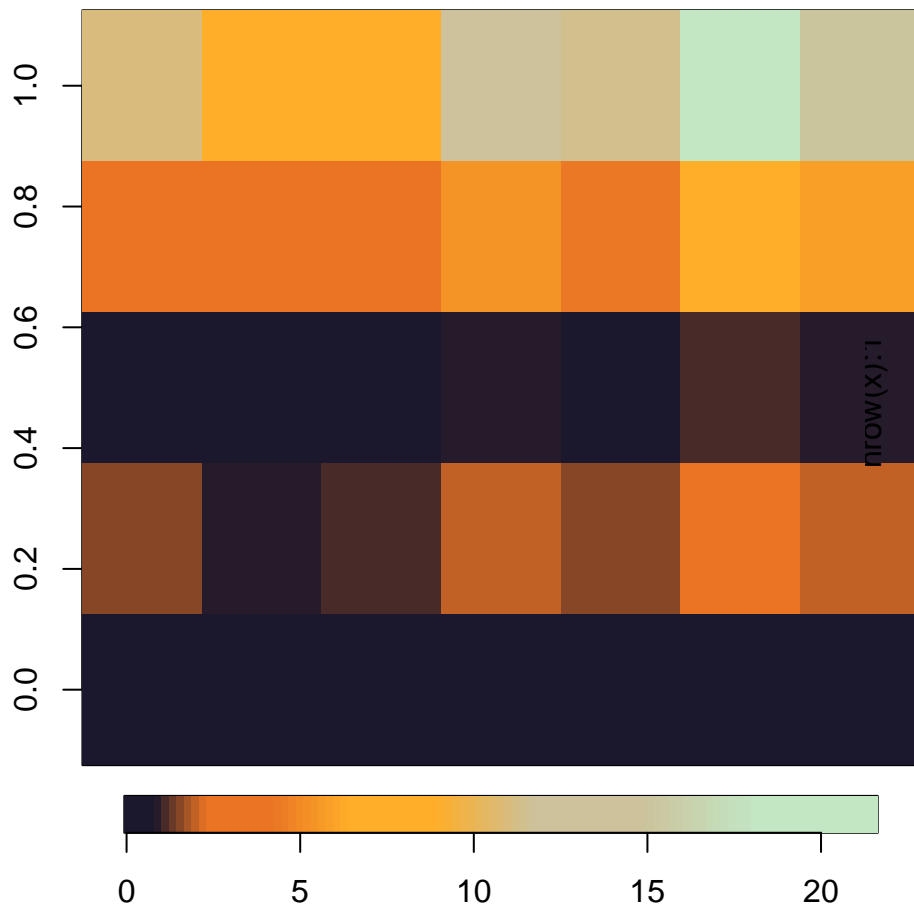
average emissions



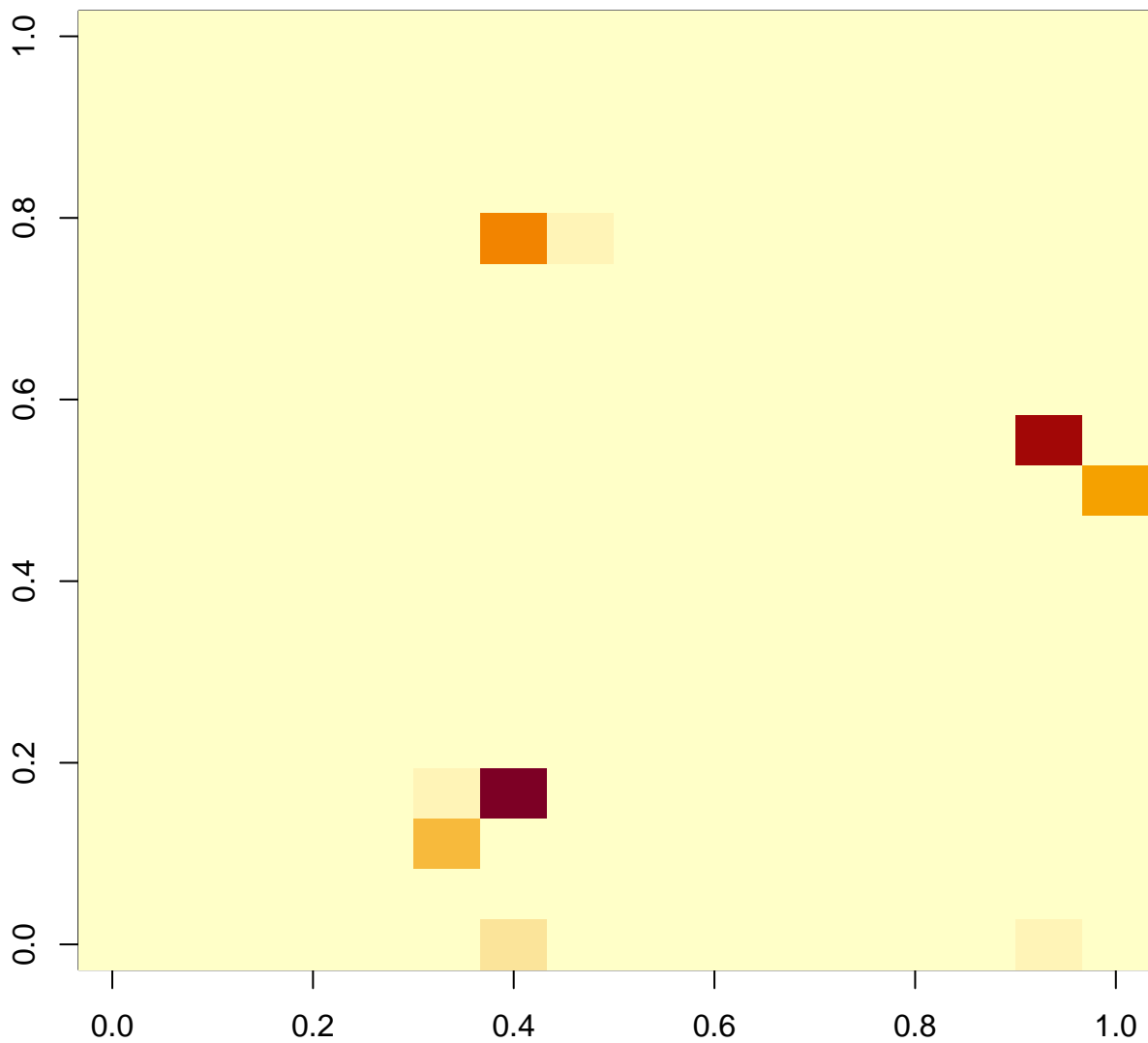
Emissions [g]



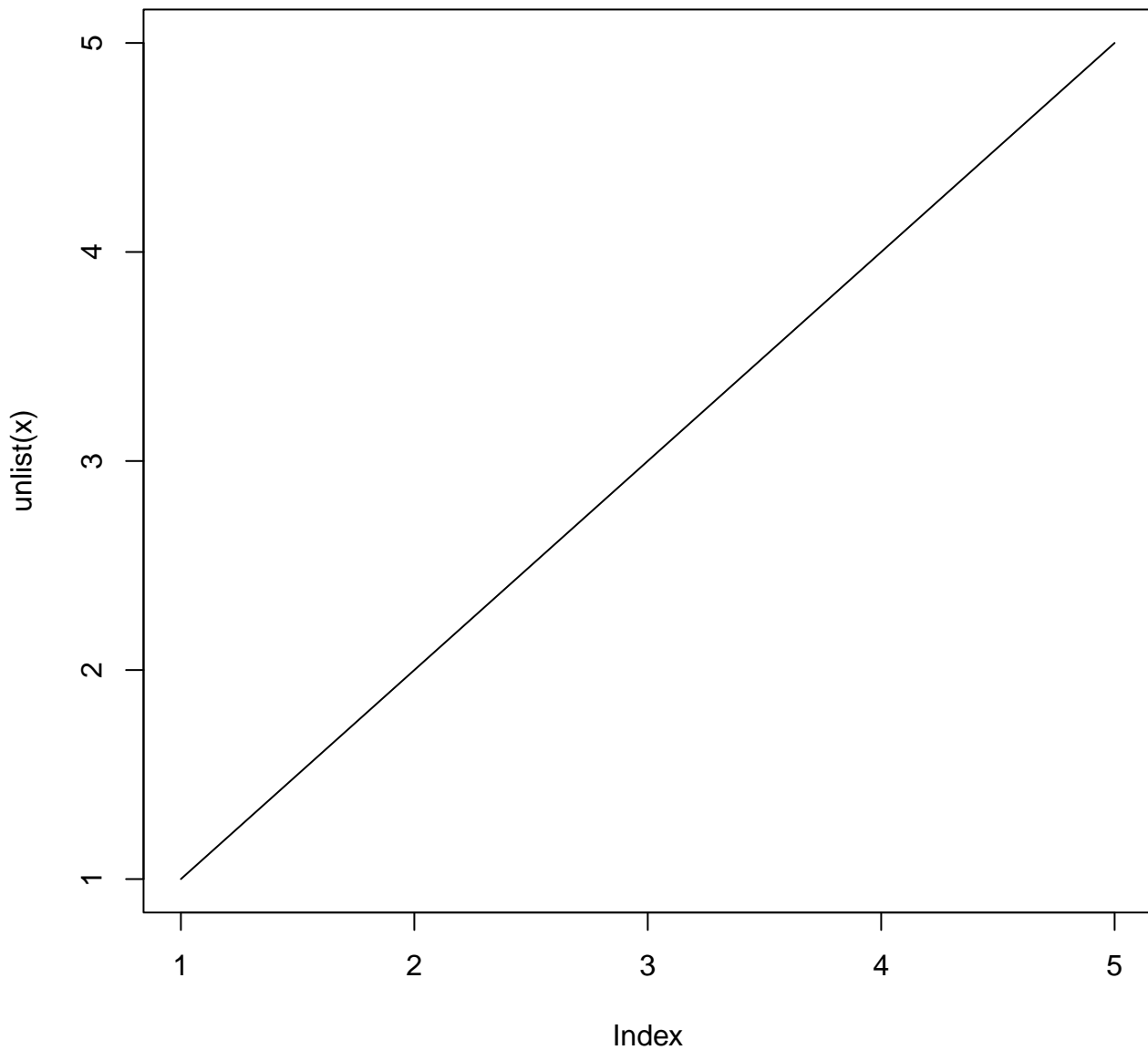
Emissions by streets [g]



rowSums(x, na.rm = T)



1 column data



Sum vehicles [veh]

1.0 1.2 1.4 1.6 1.8 2.0

80
60
40

Vehicles by streets [veh]

1.0
0.8
0.6
0.4
0.2
0.0

