

SNAP Draft 1

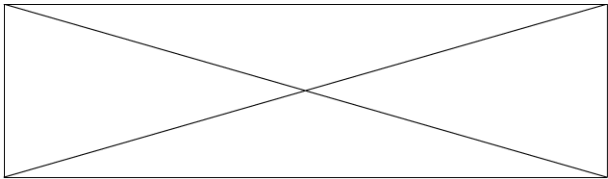
May 08 2014

Contents

1. Page 1

2. Page 2

3. Page 3



User types in info and checks boxes if they are looking for stores that sell fruits or vegetables or meat

☐

☐


☐

Current location to calculate distance from store

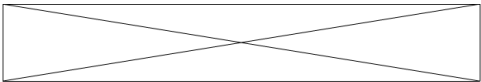
City

Zipcode in the text boxes.

Button



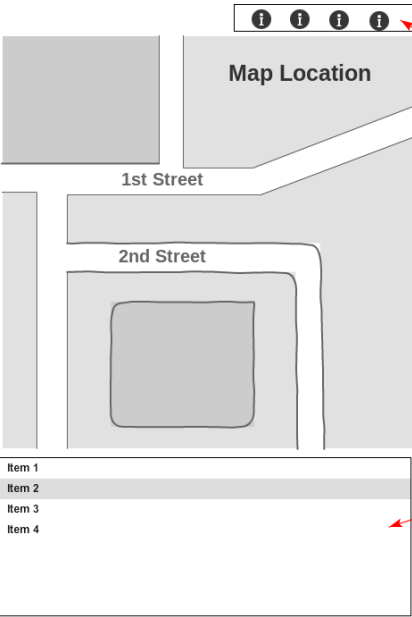
List of
addresses pop
up here!



meat,
vegetable, and
fruit icons

		.00mi
		.00mi
		.00mi
		.00mi
		.00mi
		.00mi
		.00mi
		.00mi

Address



Modes of Transporatation like walk, bike, drive....etc

May use google maps for this page but not sure.

This box will include step by step directions to get to the store

Level 1 > Level 2 > Level 3 > Level 4

